STORMWATER Projects Update

Presented to **UTILITIES COMMITTEE** December 12, 2017



Appleton's Implementation Plan for City-wide Stormwater Management Plan

2015

- Final design/permitting of Northland Pond (Done)
- Work with Counties to clarify credit
 - Calumet and Winnebago (Done)
 - Outagamie County (In Progress)
- Evaluate potential Mud Creek project (DONE)
- Relocate public storm sewer at WWTP to address Illicit Discharge (Done)



Appleton's Implementation Plan –Con't

• 2016

- Solicit bids for Northland Pond (Done)
- Work with WDOT to clarify credit (waiting for DNR/DOT agreement)

• 2017

- Construct Northland Pond (In Progress)
- Evaluate possibility of adding private street sweeping contract to supplement City staff (Done)
- Final Design and Purchase Land for Leona Street Pond (In Progress)



Appleton's Implementation Plan –Con't

• 2018

- Construct Leona Street Pond (Moved to 2019)
- Possibly construct pond with WDOT 441 Project

• 2019

- Budget for next City-wide plan update
- Issue RFP for consultant selection

• 2020-2021

- High Efficiency Street Sweeper Upgrade
- Update the City-wide Stormwater Management Plan



- Public Education and Outreach
 - Northeast Wisconsin Stormwater Consortium (NEWSC)
 - Example: Summer Camp
 - Plan update needed (Done)
- Public Involvement and Participation
 - Tied to Public Education and Outreach
 - Example: April 21, 2018 River Cleanup



- Illicit Discharge Detection and Elimination
 - On-going field screening (2017 Field Work Done)
 - Ordinance Update (Complete)
- Construction Site Pollution Control
 - Ordinance and Program update (Done)
 - Continue Plan Review and Inspection

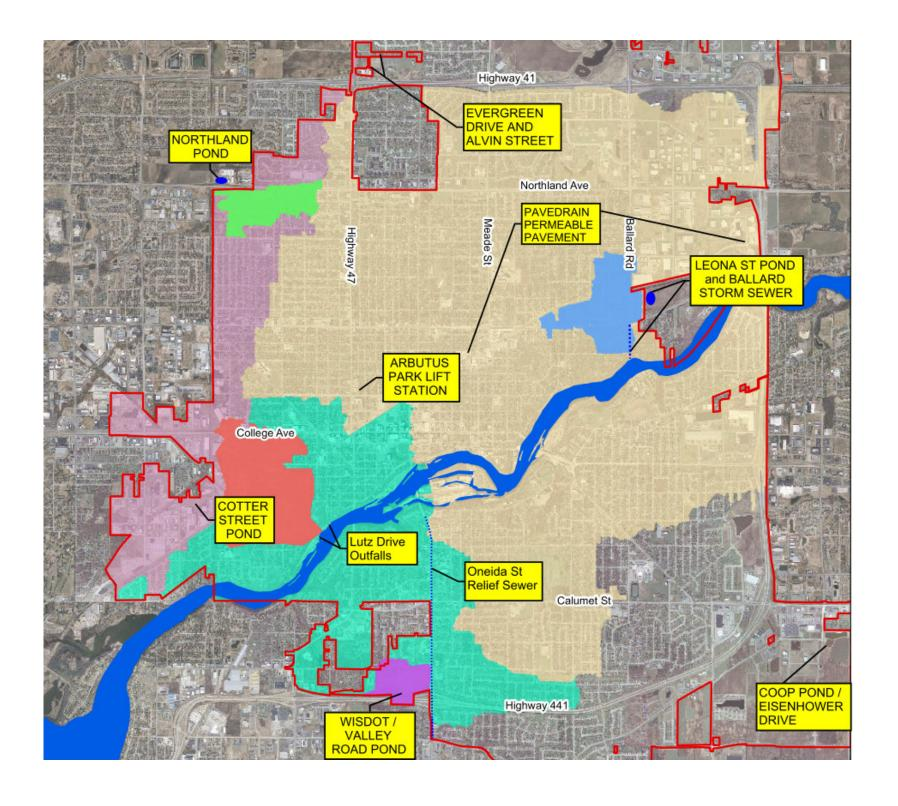


- Post-Construction Stormwater Management
 - Ordinance and Program update (Done)
 - Plan reviews 15 in 2014, 21 in 2015, 28 in 2016, 11 in 2017
- Pollution Prevention
 - 2 requirements added to the new permit
 - Additional reporting required
 - Program to be updated (Done)
 - Updating site specific SWPPP's for MSB, PRFMD, Reid,
 Whittman, WTP and WWTP (Done)



- Stormwater Quality Management
 - City-wide SWMP update fall 2014
 - Continuing to implement plan
 - Continuing to monitor technical changes
 - Continuing to monitor Lower Fox River TMDL implementation
 - Continuing to monitor development of Upper Fox River
 TMDL
- Storm Sewer System Map and Annual Report
 - New On-line DNR Annual Report form





2017 Capital Projects

- Northland Pond (In Progress)
- Cotter Street Pond (Done)
- Arbutus Park Lift Station (Done)
- WISDOT/Valley Road Pond (Design Done)
- Leona Street Pond/Ballard Road Storm Sewer (In Design)
- PaveDrain Permeable Pavement (Done, Monitoring)
- Spartan Drive Corridor (In Design)
- CTH JJ/Lightning Drive Pond (Nearly Complete)
- Coop Pond/Eisenhower Drive (In Progress)
- Lutz Drive Outfalls (In Progress)
- Oneida Street Relief Sewer (Done)
- Evergreen Drive and Alvin Street (Planning)



Regulations/Guidance

- Technical Standards
 - Compost for Stormwater Management (Final Oct)
 - Site Evaluation for Stormwater Infiltration (Final Sept)
 - Tracking Pad for Construction Sites (in drafting)
 - Ditch Check (recent public comment period)

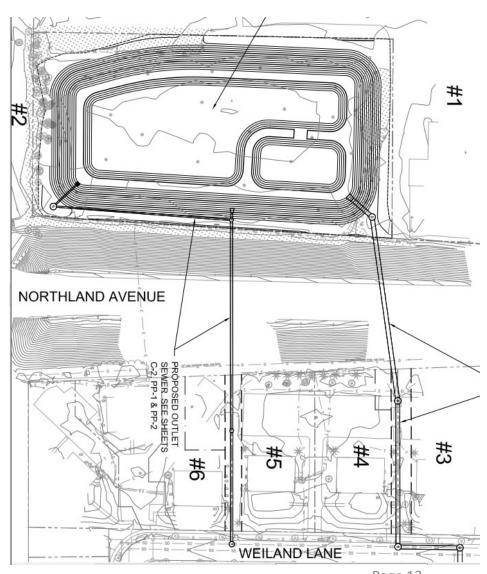
Regulations/Guidance

- Construction Site Soil Loss Calculations Final Sept – all projects by Jan 1, 2018
- Public Comment
 - Permit for DOT Construction Sites
 - Urban Stormwater Grants
 - Interim Phosphorus Reduction for Leaf
 Management
 - Econ Impact Analysis for NR 152

NORTHLAND POND

- Part of West Wisconsin Ave Study Selected Alternative to reduce flooding west of Mason Street
- Construction began March 20th, 2017
- Contractor will continue work in 2017 as weather allows
- Construction completion
 Spring 2018

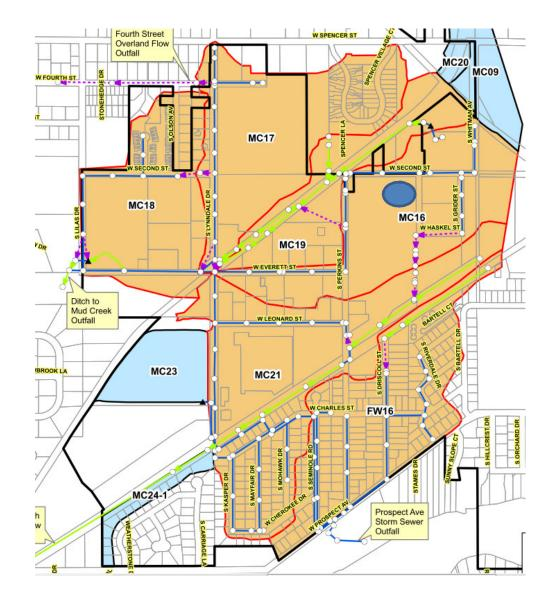




Page 13

COTTER STREET

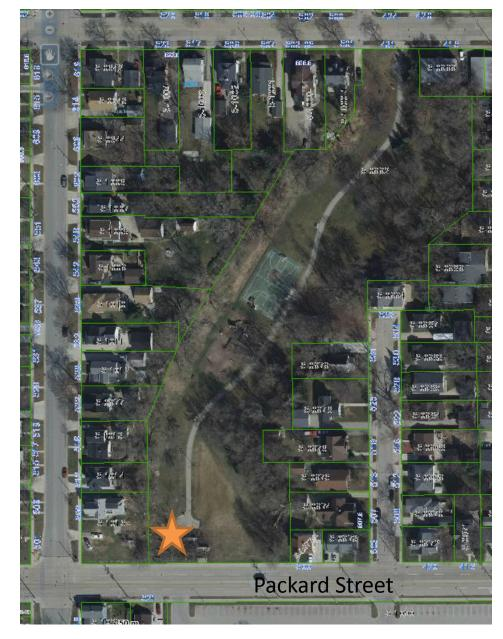
- Wet Pond Alternative approved fall 2016
- Construction complete





ARBUTUS PARK

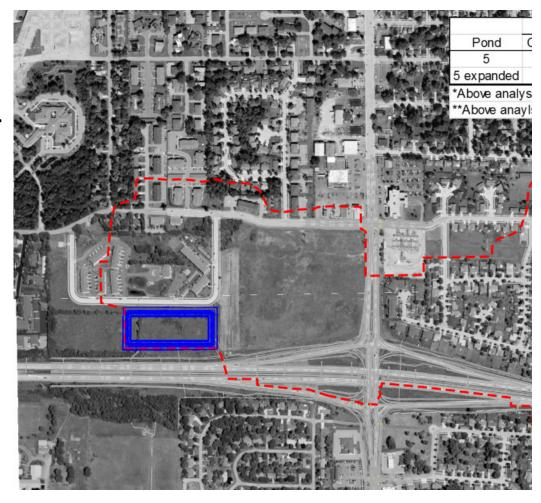
- Stormwater Lift Station
 Rehabilitation
- Construction complete





WisDOT/Valley Road Pond

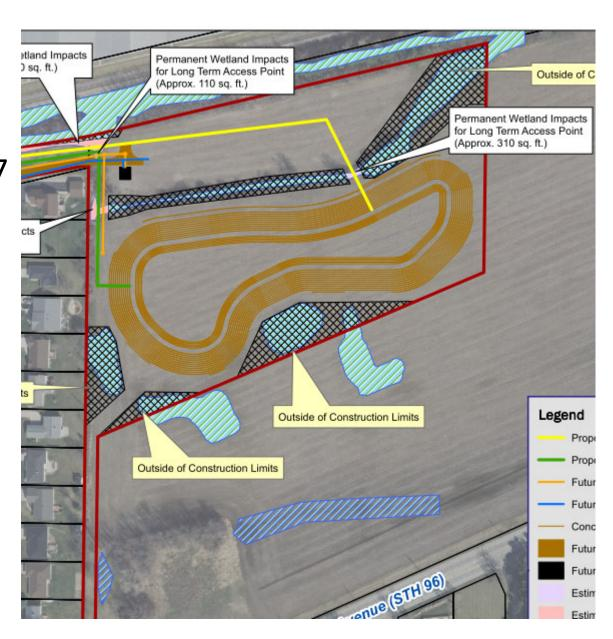
- DOT- led project to expand pond
- Anticipated 2018-2019
 Construction
- Agreement Approved
 By Council in November





Leona Street Pond

- DNR/ACOE Meeting June 2017
- Additional wetland delineation June 2017
- Land Acquisition in Progress
- Permitting in 2018
- Possible Future
 Enhanced P Removal
- Downstream Ballard Storm Sewer Out for Bids



PaveDrain Permeable Pavement

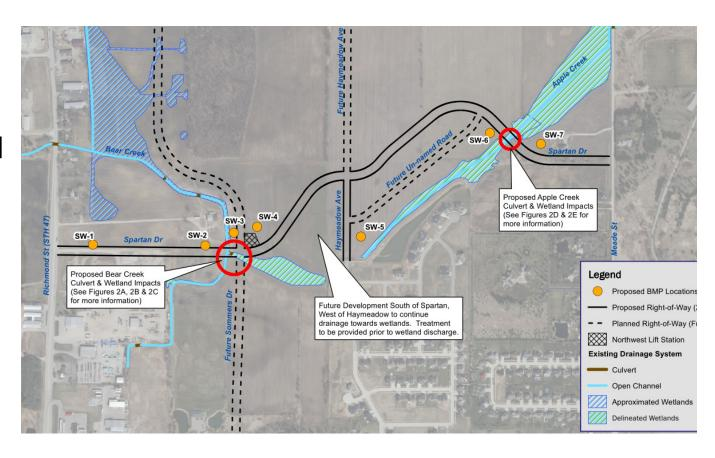
- Pilot Projects at Fire Station #1 (2015) & Sandra St (2016)
- Flood Reduction and Water Quality
- Performance Monitoring is Ongoing





Spartan Drive

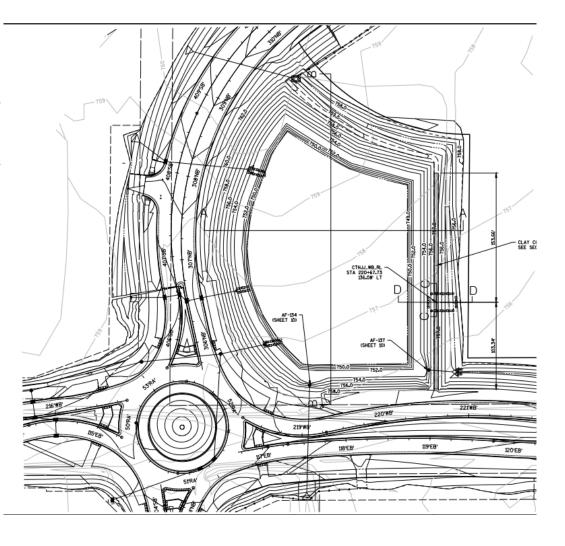
- Discussion with WDOT Regarding STH 47 Connection
- Working on land acquisition
- 60% Design and Permitting in 2018





CTH JJ/Lightning Drive Pond

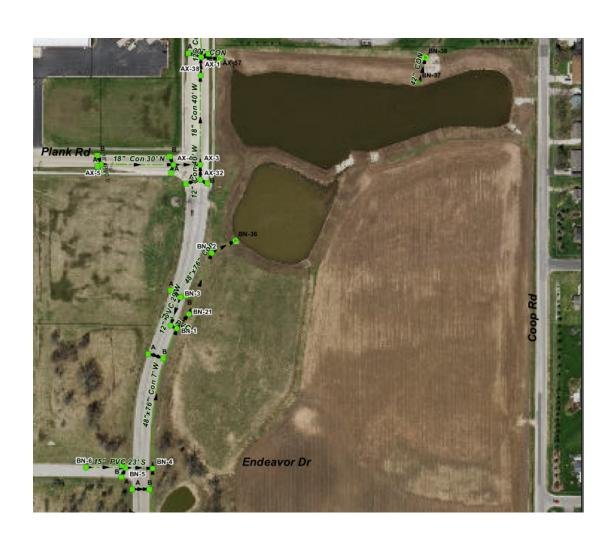
- Joint Project with Outagamie County
- Outagamie County constructed in 2017
- Punchlist Items to be addressed in Spring, 2018





Coop Pond/Eisenhower Dr Sewer

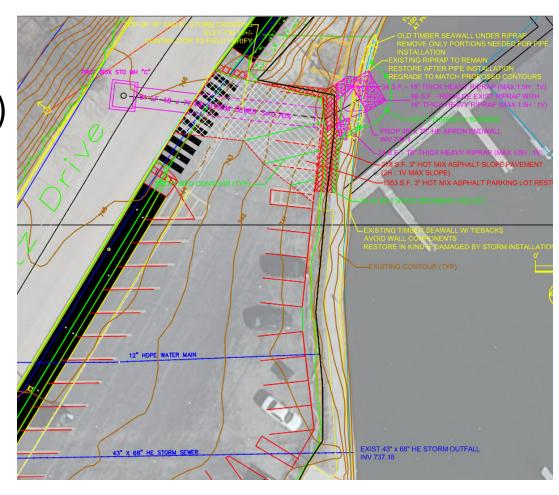
- AECOM evaluated Pond function under current technical standards
- Additional storm sewer done in 2017
- Outlet structure modification RFP issued. Work to be done in 2018





Lutz Drive Outfalls

- Part of Spencer/Locust Basin Study selected alternative to reduce flooding
- Yacht Club Parking
 Parking Lot (Done)
- Pierce Ave Started
 Complete in 2018





Evergreen Drive / Alvin Street

- Joint project with Town of Grand Chute
- Developed Alternatives, Coordinating w/ Church
- Construction Planned for 2018





Storm Sewer Upgrades

- Pursuing drainage study recommendations
- Coordinating with paving schedule
- 2017: Oneida Street, Calumet Street, Weiland Lane, Linwood Ave, Lutz Drive

