

City of Appleton

100 North Appleton Street Appleton, WI 54911-4799 www.appleton.org

Meeting Agenda - Final City Plan Commission

Any questions about items on this meeting are to be directed to the Community and Economic Development Department, 920-832-6468.

Tuesday, February 23, 2021

4:00 PM

Council Chambers, 6th Floor

- 1. Call meeting to order
- 2. Roll call of membership
- Approval of minutes from previous meeting

21-0172 City Plan Minutes from 2-9-21

Attachments: City Plan Minutes 2-9-21.pdf

4. Public Hearings/Appearances

21-0173

Rezoning #2-21 to rezone 2501 N. Meade Street (Tax Id #31-6-1808-00), including all of the adjacent one-half right-of-way, as shown on the attached maps, from C-2 General Commercial District to R-1B Single-family District (Associated with Action Item #21-0174)

Attachments: InformalPublicHearingNotice 2501NMeade St Rezoning#2-21.pdf

5. Action Items

21-0174

Request to approve Rezoning #2-21 to rezone 2501 N. Meade Street (Tax Id #31-6-1808-00), including all of the adjacent one-half right-of-way, as shown on the attached maps, from C-2 General Commercial District to R-1B Single-family District

Attachments: StaffReport 2501NMeadeSt Rezoning For02-23-21.pdf

<u>21-0175</u>

Request to approve the First Addition to Broadway Hills Estates Annexation consisting of approximately 16.6454 acres generally located approximately 1,400 feet north of the intersection of N. French Road and E. Broadway Drive, on the west side of French Road, currently in the Town of Freedom, as shown on the attached maps subject to the stipulation in the attached staff report

Attachments: StaffReport 1stAddBroadwayHillsEstates Annexation For02-23-21.pdf

6. Information Items

7. Adjournment

Notice is hereby given that a quorum of the Common Council may be present during this meeting, although no Council action will be taken.

Reasonable Accommodations for Persons with Disabilities will be made upon Request and if Feasible.



City of Appleton

100 North Appleton Street Appleton, WI 54911-4799 www.appleton.org

Meeting Minutes - Final City Plan Commission

Any questions about items on this meeting are to be directed to the Community and Economic Development Department, 920-832-6468.

Tuesday, February 9, 2021

4:00 PM

Council Chambers, 6th Floor

1. Call meeting to order

Meeting called to order at 4:00 p.m.

2. Roll call of membership

Present: 6 - Robins, Mayor Woodford, Fenton, Buetow, Dane and Uitenbroek

Absent: 1 - Palm

3. Approval of minutes from previous meeting

21-0146 City Plan Minutes from 1-26-21

Attachments: City Plan Minutes 1-26-21.pdf

Buetow moved, seconded by Fenton, that the Minutes be approved. Roll Call. Motion carried by the following vote:

Aye: 6 - Robins, Mayor Woodford, Fenton, Buetow, Dane and Uitenbroek

Absent: 1 - Palm

4. Public Hearings/Appearances

5. Action Items

21-0069 Request to approve the Apple Ridge 2 Preliminary Plat as shown on the

attached maps and subject to the conditions in the attached staff report

<u>Attachments:</u> StaffReport PrePlat AppleRidge2 For02-09-21.pdf

Fenton moved, seconded by Uitenbroek, that the Report Action Item be recommended for approval. Roll Call. Motion carried by the following vote:

Aye: 6 - Robins, Mayor Woodford, Fenton, Buetow, Dane and Uitenbroek

Absent: 1 - Palm

6. Information Items

7. Adjournment

Buetow moved, seconded by Dane, that the meeting be adjourned at 4:05 p.m. Roll Call. Motion carried by the following vote:

Aye: 6 - Robins, Mayor Woodford, Fenton, Buetow, Dane and Uitenbroek

Absent: 1 - Palm

City of Appleton Page 2

NOTICE OF INFORMAL PUBLIC HEARING

OF THE

APPLETON CITY PLAN COMMISSION

Dear property owner(s):

The City of Appleton Plan Commission will conduct an Informal Public Hearing on Tuesday, February 23, 2021, at 4:00 P.M., in Common Council Chambers, 6th Floor, City Hall, 100 North Appleton Street, or as soon thereafter as can be heard, for the following proposed rezoning request:

The owner, Wisconsin Electric Power Company, on behalf of the applicant, Greater Fox Cities Area Habitat for Humanity, is requesting to rezone Property Tax Id #31-6-1808-00 (2501 N. Meade Street) as shown on the attached maps from C-2 General Commercial District to R-1B Single-family District. The R-1B district is intended to provide for and maintain residential areas characterized predominately by single-family, detached dwellings on medium sized lots while protecting residential neighborhoods from the intrusion of incompatible non-residential uses.

Purpose of the Rezoning: This lot was used for a power substation since 1966 that has been removed recently. All adjoining properties, as well as those across the street, are residential. Greater Fox Cities Area Habitat for Humanity would like to construct a single family house on this lot.

ALDERMANIC DISTRICT: 14 – Alderperson Joe Prohaska, Jr.

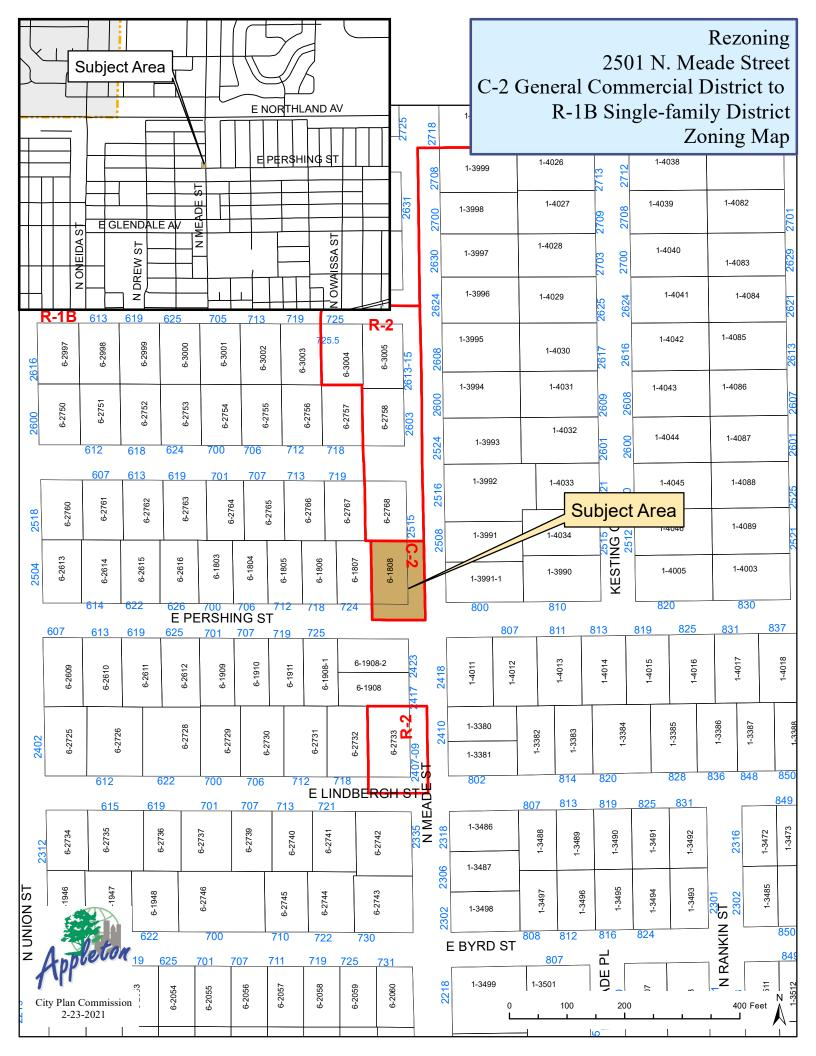
You are being notified as a policy of the City of Appleton Community and Economic Development Department. All persons interested are invited to express your views or concerns regarding the above-described request. The Common Council meeting is open to the public; however, considering the COVID-19 Health Emergency, you are strongly encouraged to share any feedback with council members via written letter, email or phone call instead of appearing in person. Please contact Don Harp, Principal Planner, in the Community and Economic Development Department at 920-832-6466 or by email at don.harp@appleton.org.

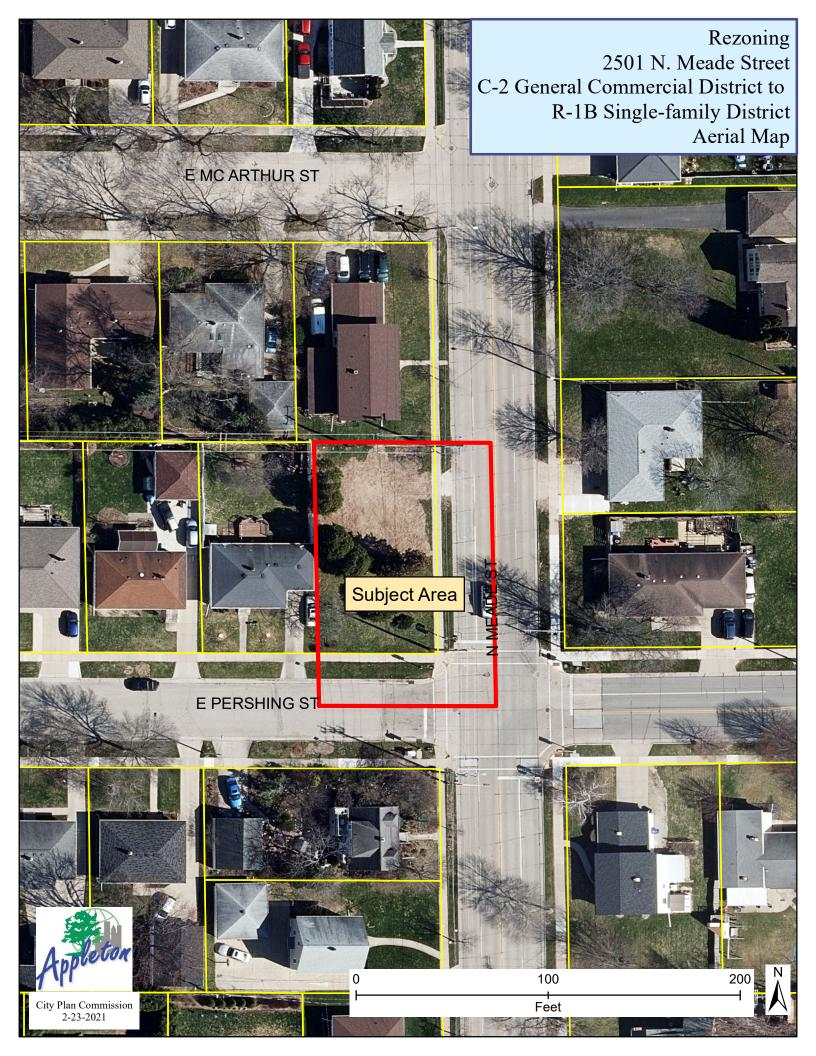
Alternatively, you can also contact the Mayor's Office at mayor@appleton.org and your comments will be forwarded to the Common Council. The Common Council makes the final decision on the matter.

CITY PLAN COMMISSION

COMMUNITY & ECONOMIC DEVELOPMENT CITY HALL - 100 NORTH APPLETON STREET APPLETON, WISCONSIN 54911-4799 920-832-6468

Reasonable accommodations for persons with disabilities will be made upon request and if feasible.







REPORT TO PLAN COMMISSION

Plan Commission Informal Public Hearing Date: February 23, 2021

Common Council Public Hearing & Meeting Date: March 17, 2021

Item: Rezoning #2-21 - 2501 North Meade Street

Case Manager: Don Harp, Principal Planner

GENERAL INFORMATION

Owner: Wisconsin Electric Power Company, Nathaniel Sheahan and Tonya Peters

Applicant: Greater Fox Cities Area Habitat for Humanity, Roger Roth

Address/Parcel#: 2501 North Meade Street / Parcel #31-6-1808-00

Petitioner's Request: Owner/Applicant is requesting a zoning change from C-2 General Commercial District to R-1B Single-family District. Greater Fox Cities Area Habitat for Humanity would like to construct a single-family house on this lot.

BACKGROUND

Since 1966, a power substation occupied the subject site. Recently, the power substation has been removed, and the lot is for sale.

STAFF ANALYSIS

Proposed Zoning Classification: The purpose of the R-1B Single-Family District is to provide for and maintain residential areas characterized predominately by single-family, detached dwellings on medium-sized lots while protecting residential neighborhoods from the intrusion of incompatible non-residential uses.

Zoning Ordinance Review Criteria: Lot development standards (Section 23-93 – R-1B Single-Family District) are as follows:

- Minimum lot area: Six thousand (6,000) square feet.
 - The subject site (6,930 square feet) satisfies this standard.
- Minimum lot width: Fifty (50) feet.
 - The subject site (63 feet) satisfies this standard.

Surrounding zoning and land uses:

North: R-2 Two-Family District – Two-family residential South: R-1B Single-Family District – Single-family residential East: R-1B Single-Family District – Single-family residential West: R-1B Single-Family District – Single-family residential

Appleton Comprehensive Plan 2010-2030: The City of Appleton 2010-2030 Comprehensive Plan Map identifies the subject area as future Single-Family/Two–Family residential land uses.

Overall Community Goals

Goal 1 – Community Growth (Chapter 10 – Land Use)

Appleton will continue to provide opportunities for residential, commercial and industrial growth, including appropriate redevelopment sites within the downtown and existing neighborhoods and greenfield development sites at the City's edge.

Goal 3 – Housing Quality, Variety, and Affordability

Appleton will provide a variety of rental and ownership housing choices in a range of prices affordable to community residents, and ensure that existing housing is adequately maintained in terms of physical quality and market viability.

OBJECTIVE 5.1 Continue efforts to ensure an adequate supply of housing affordable to all income levels in the community.

OBJECTIVE 5.3 Housing and Neighborhoods:

Provide a range of housing options that meet the needs and appeal to all segments of the community and allows residents to age in place.

Policy 5.3.3 Plan for a supply of developable land suitable for residential development.

Standards for Zoning Map Amendments: Per Section 23-65(d)(3) of the Municipal Code, all recommendations for Official Zoning Map amendments shall be consistent with the adopted plans, goals, and policies of the City and with the intent of the Zoning Ordinance. It would appear the criteria established by Section 23-65(d)(3) Zoning Amendments has been satisfied.


Related excerpts are listed below.


- a. Prior to making a recommendation on a proposed rezoning, the Plan Commission shall make a finding to determine if the following conditions exist. No rezoning of land shall be approved prior to finding at least one of the following:
 - 1. The request for a zone change is in conformance with the Comprehensive Plan for the City of Appleton. The rezoning request is in conformance with the Comprehensive Plan 2010-2030 goals and objectives stated above and the Future Land Use Map, which identifies this area for future one and two family residential land uses.
 - 2. A study submitted by the applicant that indicates that there has been an increase in the demand for land in the requested zoning district, and as a result, the supply of land within the City mapped as such on the Official Zoning Map is inadequate to meet the demands for such development.
 - 3. Proposed amendments cannot be accommodated by sites already zoned in the City due to lack of transportation, utilities or other development constraints, or the market to be served by the proposed use cannot be effectively served by the location of the existing zoning district(s).
 - 4. There is an error in the code text or zoning map as enacted.
- b. In addition to the findings required to be made by subsection (a), findings shall be made by the Plan Commission on each of the following matters based on the evidence presented:
 - 1. The adequacy of public facilities such as transportation, utilities and other required public services to serve the proposed site. *The subject area is served by existing infrastructure, and the transportation network should be able to accommodate the future use of subject site.*
 - 2. The effect of the proposed rezoning on surrounding uses. Single-family and two-family uses are already present adjacent to the subject site. Therefore, the proposed rezoning request is unlikely to create adverse impacts in the surrounding neighborhood.

Technical Review Group (TRG) Report: This item appeared on the February 2, 2021 TRG Agenda. No negative comments were received from participating departments.

RECOMMENDATION

Staff recommends, based upon the standards for map amendments as required by Section 23-65(d)(3) of the Zoning Ordinance, that Rezoning Application #2-21 to rezone the subject parcel (Tax Id #31-6-1808-00) from C-2 General Commercial District to R-1B Single-family District, including to the centerline of North Meade Street and East Pershing Street right-of-way, as shown on the attached maps, **BE APPROVED**.







REPORT TO CITY PLAN COMMISSION

Plan Commission Meeting Date: February 23, 2021

Common Council Meeting Date: March 3, 2021

Anticipated Date Annexation Effective: March 9, 2021 at 12:01 a.m.

Item: 1st Addition to Broadway Hills Estates Annexation

Case Manager: Don Harp, Principal Planner

GENERAL INFORMATION

Owner: North Appleton Properties, LLC, Gregory Gauerke - Member

Town Where Property is Located: Town of Freedom

Parcel Number: 090-0855-00

Petitioner's Request: Owners are requesting direct annexation by unanimous approval pursuant to Section 66.0217(2), Wisconsin State Statutes of land currently located in the Town of Freedom, Outagamie County.

Purpose for Annexation: To allow for the future development of a single-family subdivision.

Population of Such Territory: 0

Annexation Area: 16.6454 acres m/l

BACKGROUND

On December 31, 2003, the City of Appleton and the Town of Freedom agreed to and entered into an initial 50 year Intermunicipal Cooperation Agreement pursuant to Section 66.0301, 66.0305 and 66.0225 of the Wisconsin State Statutes for the purpose of defining and expanding the provision of governmental services, including water and sewer services, by establishing the City's growth area and establishing provisions for annexation of land within the Town of Freedom to the City of Appleton.

The Broadway Hills Estates Annexation (39.427 acres m/l) was approved by the Plan Commission on July 7, 2020 and by the Common Council on July 15, 2020. The Broadway Hills Estates Annexation is located directly south of this annexation request and was officially annexed to the City on July 21, 2020.

1st Addition to Broadway Hills Estates Annexation February 23, 2021 Page 2

On September 2, 2020, the Final Plat for Broadway Hills Estates located directly south of this annexation was approved by the Common Council. This plat divided the 39.72 acre property into 20 single-family residential lots and 2 outlots for stormwater ponds.

On February 10, 2021, the Wisconsin Department of Administration (DOA) issued their review letter and has determined the proposed 1st Addition to Broadway Hills Estates Annexation is in the public interest per Wisconsin State Statute 66.0217 (6), and the City can provide the needed municipal services to the annexation area. As a result, the Common Council may act on this request at their March 3, 2021 meeting. (See attached)

STAFF ANALYSIS

The Community and Economic Development Department staff has reviewed the annexation petition and identifies the following:

- The area proposed for annexation is contiguous to the existing City boundary located to the west and south of the annexation area.
- Annexation of the site in question is consistent with the Intermunicipal Cooperation Agreement with the Town of Freedom.
- City sanitary sewer and water infrastructure is already installed along Broadway Drive and within an easement along the west side of annexation area. Annexation to the City of Appleton is required before the subject property could connect to the City sewer and water.
- The owner is requesting the City Plan Commission initiate a rezoning application for the annexation area from temporary AG Agricultural District to a permanent zoning classification of R-1B Single-Family District. This request is anticipated to be scheduled for an informal public hearing at the March 9, 2021 Plan Commission meeting. The temporary zoning classification must be made permanent in accordance with Section 23-65(d), Zoning Map Amendments, within 90 days, or the zoning will revert to AG Agricultural District.
- It has come to the City's attention, a metal storage building (approximate size 40 ft. x 80 ft.) was moved from its original location (City of Appleton Parcel Id Number 1-9210-39, Lot 20 of Broadway Hills Estates) and placed on the parcel identified in this annexation request (Town of Freedom Parcel Id Number 090-0855-00). Based upon information provided by the property owner, building permit #2020-116 was issued on December 14, 2020 by Town of Freedom Building Inspector to allow this building to be moved and placed on Parcel Id Number 090-0855-00. Buildings lawfully existing at the time of annexation to the City may be continued, although the use, size, or location does not conform to the provisions of the Municipal Code. As a result, this metal storage building will be deemed a legal, nonconforming building (size and agricultural storage of farming equipment and bales of hay) and the applicable provisions of Section 23-42 Nonconforming buildings, structures, uses and lots of the Municipal Code shall apply to specific nonconforming circumstances.

1st Addition to Broadway Hills Estates Annexation February 23, 2021 Page 3

Surrounding Zoning Classification and Land Uses:

North: Town of Freedom. The adjacent land use to the north is currently residential and agricultural land.

South: City of Appleton - R-1B Single-Family District. The adjacent land use to the south is currently being developed as single-family residential (Broadway Hills Estates).

East: Town of Freedom. The adjacent land uses to the east are currently a mix of single-family residential and agricultural uses.

West: City of Appleton - AG Agricultural District. City of Appleton sanitary sewer and water easement parcel.

Appleton Comprehensive Plan 2010-2030: The City of Appleton 2010-2030 Comprehensive Plan Map identifies the subject area as future One/Two–Family residential. The proposed annexation is consistent with the following goals and objectives of the *Comprehensive Plan 2010-2030*.

Goal 1 – Community Growth

Appleton will continue to provide opportunities for residential, commercial, and industrial growth, including appropriate redevelopment sites within the downtown and existing neighborhoods, and greenfield development sites at the City's edge.

OBJECTIVE 5.3 Housing and Neighborhoods:

Provide a range of housing options that meet the needs and appeal to all segments of the community and allows residents to age in place.

Policy 5.3.3 Plan for a supply of developable land suitable for residential development.

OBJECTIVE 10.1 Land Use:

Provide an adequate supply of suitable land meeting the demand for development of various land uses.

Technical Review Group (TRG) Report: This item appeared on the February 2, 2021 TRG Agenda. No negative comments were received from participating departments.

FUTURE ACTIONS

• Per Section 23-65(e) of the Municipal Code, a temporary zoning classification of AG Agricultural District is assigned to newly annexed territory, with the permanent rezoning process taking place after the subject site has been annexed to the City. All territory annexed to the City is assigned a zoning classification as recommended by Plan Commission.

1st Addition to Broadway Hills Estates Annexation February 23, 2021 Page 4

- The Plan Commission shall consider the following criteria in selection of an appropriate zoning district for the annexed land:
 - The existing land uses within the territory to be annexed;
 - The surrounding land uses that exist on adjacent properties regardless of municipal boundary lines:
 - The comprehensive plan of the City.
- The owners are requesting that Plan Commission initiate a rezoning for the subject property from temporary AG Agricultural District to a permanent zoning classification of R-1B Single-Family District. A rezoning initiated directly by Plan Commission will be processed in accordance with Section 23-65(d), Zoning Map Amendments, which includes review and action by the Common Council.
- Review and approval of a Preliminary Plat and Final Plat will be needed to subdivide the subject site. Each of these items requires action by Plan Commission and Common Council.

RECOMMENDATION

Staff recommends that the 1st Addition to Broadway Hills Estates Annexation, as shown on the attached maps, **BE APPROVED** with the following stipulation:

1. The Plan Commission initiate the rezoning for the subject property, from temporary AG Agricultural District to a permanent zoning classification of R-1B Single-Family District, pursuant to Section 23-65(d)(1) of the Municipal Code.



TONY EVERS
GOVERNOR
JOEL BRENNAN
SECRETARY

Municipal Boundary Review PO Box 1645, Madison WI 53701

Voice (608) 264-6102 Fax (608) 264-6104 Email: wimunicipalboundaryreview@wi.gov Web: http://doa.wi.gov/municipalboundaryreview

February 10, 2021

PETITION FILE NO. 14366

cc: petitioner

KAMI LYNCH, CLERK CITY OF APPLETON 100 N APPLETON ST APPLETON, WI 54911-4702 COLLEEN LAHA, CLERK TOWN OF FREEDOM W2004 COUNTY RD S FREEDOM, WI 54131-7502

Subject: FIRST ADDITION TO BROADWAY HILLS ESTATES ANNEXATION

The proposed annexation submitted to our office on January 22, 2021, has been reviewed and found to be in the public interest. In determining whether an annexation is in the public interest, s. 66.0217 (6), Wis. Stats. requires the Department to examine "[t]he shape of the proposed annexation and the homogeneity of the territory with the annexing village or city...." so as, to ensure the resulting boundaries are rational and compact. The statute also requires the Department to consider whether the annexing city or village can provide needed municipal services to the territory. The subject petition is for territory that is reasonably shaped and contiguous to the **CITY OF APPLETON**, which is able to provide needed municipal services.

The Department reminds clerks of annexing municipalities of the requirements of s. 66.0217 (9)(a), Wis. Stats., which states:

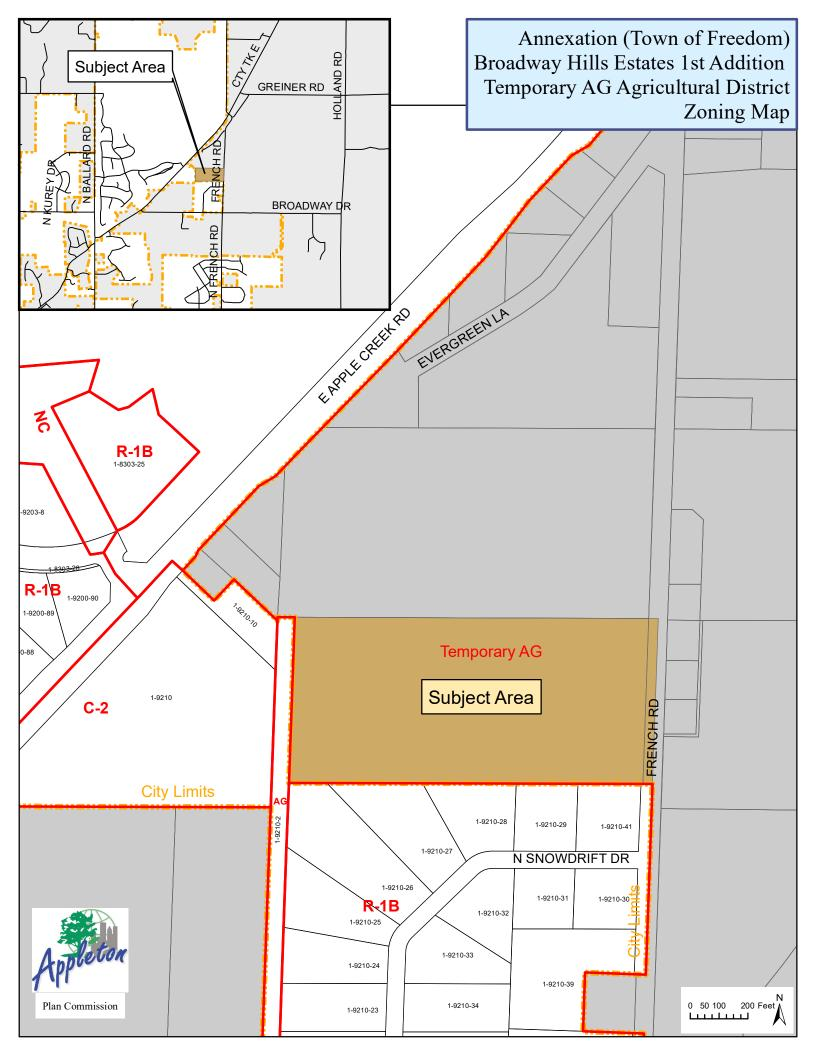
"The clerk of a city or village which has annexed shall file immediately with the secretary of administration a certified copy of the ordinance, certificate and plat, and shall send one copy to each company that provides any utility service in the area that is annexed. The clerk shall record the ordinance with the register of deeds and file a signed copy of the ordinance with the clerk of any affected school district..."

State and federal aids based on population and equalized value may be significantly affected through failure to file with the Department of Administration. Please file a copy of your annexing ordinance, including a statement certifying the population of the annexed territory. **Please include your MBR number 14366 with your ordinance.** Ordinance filing checklist available at http://mds.wi.gov/, click on "Help on How to Submit Municipal Records". Email scanned copy of required materials (color scan maps with color) to mds@wi.gov or mail to: Wisconsin Department of Administration, Municipal Boundary Review, PO Box 1645, Madison WI 53701-1645.

The petition file is available for viewing at: http://mds.wi.gov/View/Petition?ID=2440
Please call me at (608) 264-6102, should you have any questions concerning this annexation review.

Sincerely,

Erich Schmidtke, Municipal Boundary Review







PETITION FOR DIRECT ANNEXATION BY UNANIMOUS APPROVAL PURSUANT TO SECTION 66.0217(2), WISCONSIN STATUTES WHERE NO ELECTORS RESIDE IN TERRITORY

I/We, the undersigned, constituting all of the owners of the real property in which no electors reside in the following territory of the Town of Freedom, Outagamie County, Wisconsin, lying contiguous to the City of Appleton petition the Common Council of the City of Appleton to annex the territory described below and shown on the attached scale map to the City of Appleton, Outagamie County, Wisconsin.

Part of the Northeast 1/4 of the Southeast 1/4 of Section 31, Township 22 North, Range 18 East, Town of Freedom, Outagamie County, Wisconsin, containing 725,074 Square Feet (16.6454 Acres) of land described as follows:

Commencing at the East 1/4 corner of Section 31; thence, along the East line of the Southeast 1/4 of said Section 31, S01'59'40"W, 659.59 feet to the point of beginning; thence, continuing along said East line, S01'59'40"W, 574.22 feet to the Northeast corner of Broadway Hills Estates; thence, along the North line of said Broadway Hills Estates, N89°51'17"W, 1262.37 feet to the East line of Outlot 1, Certified Survey Map, 5664; thence, along said East line, N02°03'47"E, 575.46 feet to the South line of Certified Survey Map 7294; thence, along said South line, S89°47'58"E, 1261.64 feet to the point of beginning, subject to all easements, and restrictions of record.

I/We, the undersigned, elect that this annexation shall take effect to the full extent consistent with outstanding priorities of other annexation, incorporation, or consolidation proceedings, if any.

I/We understand the subject property will be assigned a temporary zoning classification of AG Agricultural District, pursuant to Section 23-65(e)(3) of the Appleton Zoning Ordinance.

I/We further respectfully request that the City Plan Commission initiate a rezoning for the subject property, from temporary AG Agricultural District to a permanent zoning classification of R-IB Single-Family District.

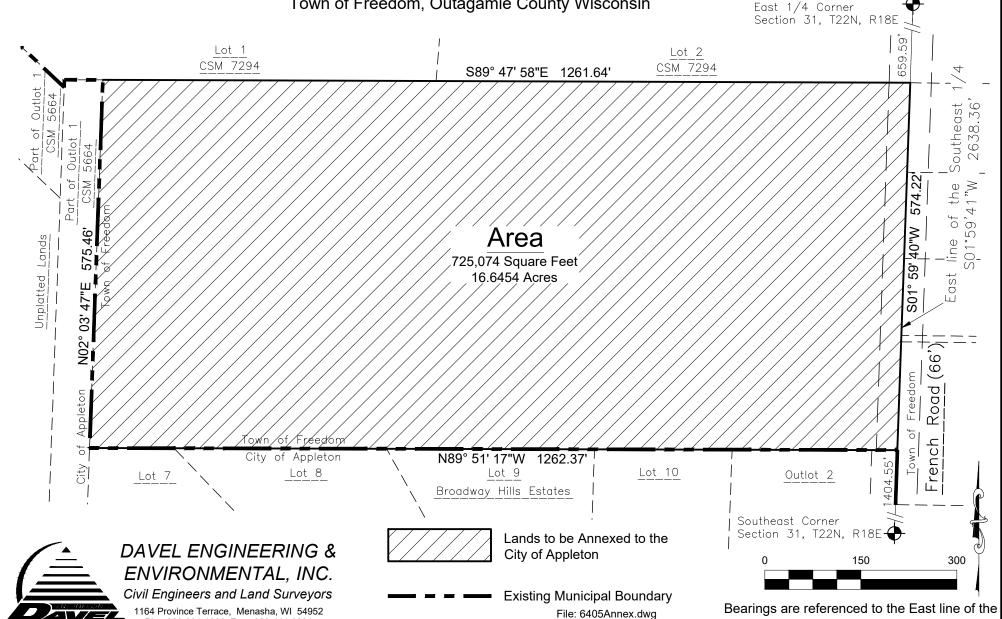
Area of lands to be annexed contains 16.6454 acres m/l. Tax Parcel number of lands to be annexed: 090-0855-00. The current population of such territory is 0.

Signature of Petitioner	Owner	Date of Signing	Address of Petitioner (Include Zip Code)
Song Sanh	North Appleton Properties, LLC Gregory Gauerke, Member	1-11-21	4226 E. Appleseed Drive Appleton, WI 54913
Gregory Gauerke, Member		1	

Owner/Developer:
North Appleton Properties, LLC
C/O Greg Gauerke
4226 E. Appleseed Dr.
Appleton, WI 54913

Annexation Exhibit

Part of the Northeast 1/4 of the Southeast 1/4, Section 31, Township 22 North, Range 18 East, Town of Freedom, Outagamie County Wisconsin



Date: 12/08/2020

Drafted By: jim

Sheet: Exhibit

Northeast 1/4, Section 31, T22N, R18E,

bearing S01°59'41"W, base on the

Outagamie County Coordinate System.

Ph: 920-991-1866 Fax: 920-441-0804

www.davel.pro