

City of Appleton

100 North Appleton Street Appleton, WI 54911-4799 www.appleton.org

Meeting Agenda - Final Municipal Services Committee

Monday, April 8, 2019 4:30 PM Council Chambers, 6th Floor

- 1. Call meeting to order
- 2. Roll call of membership
- 3. Approval of minutes from previous meeting

<u>19-0485</u> Minutes from April 3, 2019

Attachments: Minutes from April 3, 2019.pdf

4. Public Hearings/Appearances

5. Action Items

19-0475 Request from Gabriel Lofts for a Street Occupancy Permit for balconies to extend into the alley right-of-way 6 feet with a minimum clearance of 14 feet at 201 E. College Avenue.

<u>Attachments:</u> <u>Street Occupancy-Gabriel Lofts request for balconies.pdf</u>

19-0476 Approve Street Occupancy Permits for the existing sign & awning (Oneida Street) and steps (Fremont Street for the Far East Restaurant at 1330 S. Oneida Street).

Attachments: Far East Map.pdf

19-0342 R/B-Approve parking restrictions on Evergreen Drive from Haymeadow Avenue to Meade Street.

Attachments: Parking changes related to Evergreen Drive bike lane retrofit project (Haymeado

Legislative History

3/11/19 Municipal Services recommended for approval

Committee

3/20/19 Common Council referred to the Municipal Services Committee

This Item was referred back to the Municipal Services Committee by

Alderperson Spears.

19-0420 R/B-Approve Kimball Street Vacation west of Allen Street, less the future S. Oneida Street right-of-way.

Attachments: Kimball Street Vacation.pdf

Legislative History

4/3/19 Municipal Services recommended for approval

Committee

4/3/19 Common Council referred to the Municipal Services Committee

19-0477 Approve parking changes associated with the Telulah Avenue Reconstruction Project.

Attachments: Parking changes associated with the Telulah Avenue Reconstruction Program.p

19-0478 Approve parking changes on Badger Avenue, adjacent to Appleton West High School (Follow-up to six month trial period)..

Attachments: Parking changes on Badger Avenue adjacent to Appleton West High School.pdf

19-0479 Approve parking changes on Ashbury Drive at Mya Drive near Appleton North High School (Follow-up to six month trial period).

Attachments: Parking changes on Ashbury Drive at Mya Drive.pdf

19-0419 R/B-Request from Renewal by Anderson to replace Radisson Paper Valley signage on the Superior Street Skywalk with their signage.

Attachments: Renewal by Anderson Signage.pdf

Legislative History

4/3/19 Municipal Services recommended for denial

Committee

4/3/19 Common Council referred to the Municipal Services Committee

19-0483 Request from Creative Sign, on behalf of Mile of Music, for Street Occupancy Permits to install 4'X9' "Appleton" signs in the three (3)

locations identified on S. Memorial Drive, E. College Avenue and S.

Oneida Street.

Attachments: Creative Sign on behalf of Mile of Music Street Occupancy Permit.pdf

6. Information Items

19-0480 Inspections Division Permit Summary Comparison Report for March, 2019.

Attachments: Inspections Division Permit Summary Comparison Report for March, 2019.pdf

19-0481 Railroad Quiet Zone Implementation Update.

19-0482 Updated Mobility Study Recommendations incorporating Traffic Impact Analysis for proposed Bluff Site Development (presentation at March 11, 2019 meeting).

7. Adjournment

Notice is hereby given that a quorum of the Common Council may be present during this meeting, although no Council action will be taken.

Reasonable Accommodations for Persons with Disabilities will be made upon Request and if Feasible. Please contact Paula Vandehey at 832-6474 if you have any questions.



City of Appleton

100 North Appleton Street Appleton, WI 54911-4799 www.appleton.org

Meeting Minutes - Final Municipal Services Committee

Wednesday, April 3, 2019

6:30 PM

Council Chambers, 6th Floor

1. Call meeting to order

Alderperson Croatt called meeting to order at 6:46 p.m.

2. Roll call of membership

Present: 5 - Croatt, Coenen, Konetzke, Martin and Williams

3. Approval of minutes from previous meeting

19-0417

Minutes from March 11, 2019

Attachments:

Minutes from March 25, 2019.pdf

Martin moved, seconded by Coenen, that the Minutes be approved. Roll Call. Motion carried by the following vote:

- 4. Public Hearings/Appearances
- Action Items

19-0418

Request from Taste of Thai for a Street Occupancy Permit to place tables and chairs in the College Avenue Beautification strip at 321 E. College Avenue.

Attachments:

Taste of Thai.pdf

Martin moved, seconded by Konetzke, that the Report Action Item be recommended for approval. Roll Call. Motion carried by the following vote:

Aye: 5 - Croatt, Coenen, Konetzke, Martin and Williams

19-0419

Request from Renewal by Anderson to replace Radisson Paper Valley signage on the Superior Street Skywalk with their signage.

Attachments:

Renewal by Anderson Signage.pdf

Konetzke moved, seconded by Coenen, that the Report Action Item be recommended for denial. Roll Call. Motion carried by the following vote:

Aye: 1 - Martin

Nay: 4 - Croatt, Coenen, Konetzke and Williams

19-0420

Approve Kimball Street Vacation west of Allen Street, less the future S. Oneida Street right-of-way.

Attachments:

Kimball Street Vacation.pdf

Konetzke moved, seconded by Coenen, that the Report Action Item be recommended for approval. Roll Call. Motion carried by the following vote:

Aye: 4 - Croatt, Coenen, Konetzke and Martin

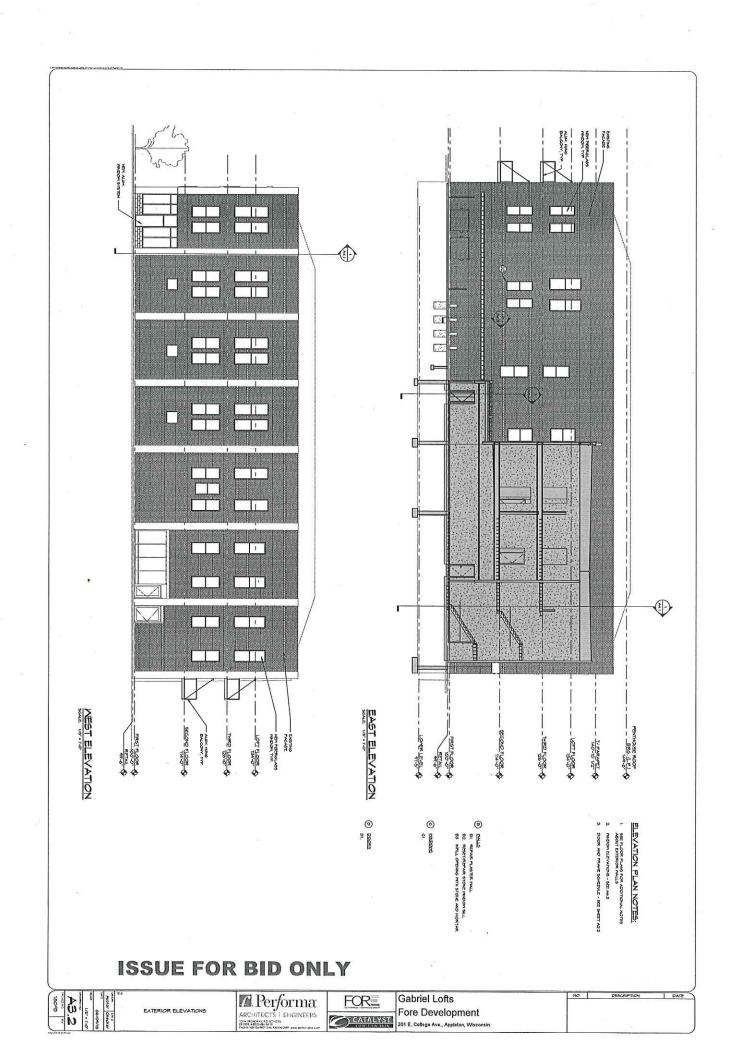
Nay: 1 - Williams

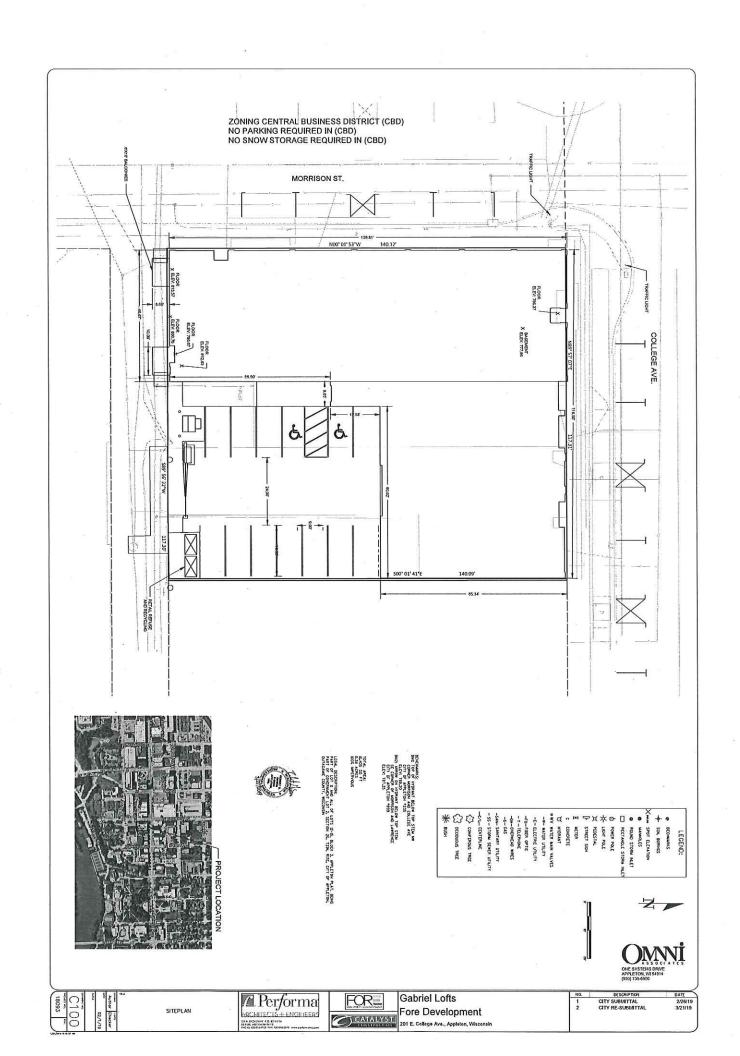
6. Information Items

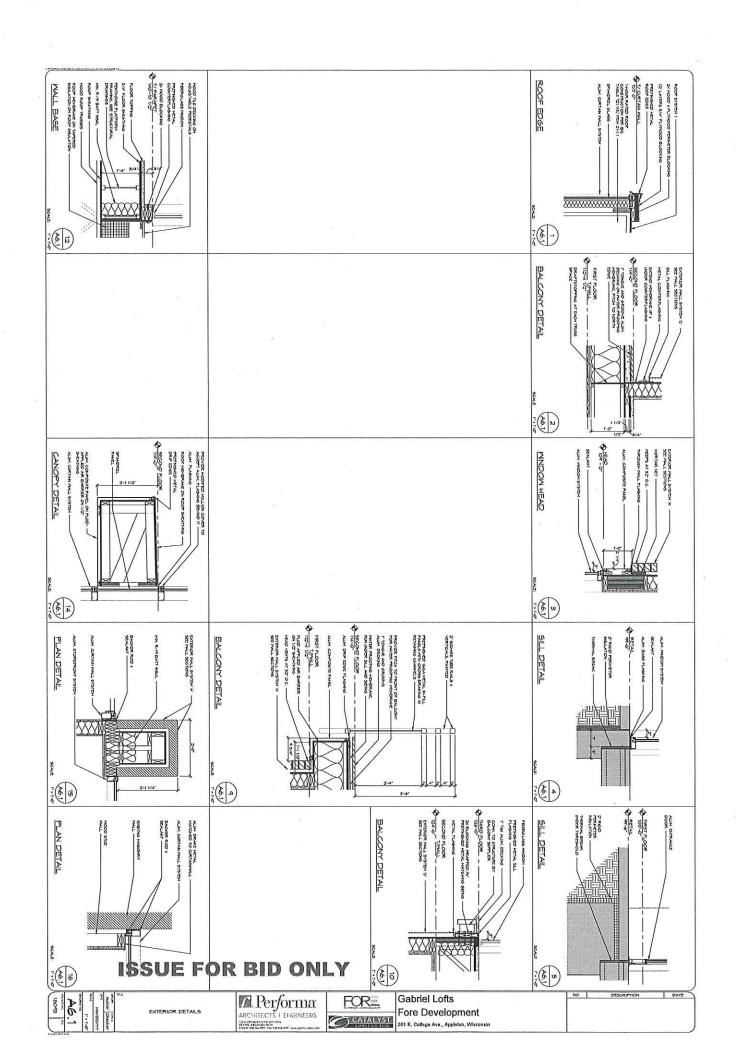
7. Adjournment

Konetzke moved, seconded by Coenen, to adjourn the meeting at 6:48. Roll Call. Motion carried by the following vote:

Aye: 5 - Croatt, Coenen, Konetzke, Martin and Williams







100 - Google Maps Page 1 of 1

Google Maps 100



Image capture: Nov 2018 © 2019 Google

Street View





To:

Municipal Services Committee

From:

Eric Lom, City Traffic Engineer

Date:

March 5, 2019

Re:

Parking changes related to Evergreen Dr bike lane retrofit project (Haymeadow to Meade)

The Evergreen Drive Bike Lane Retrofit Project (from Haymeadow Avenue to Meade Street) was included in the 2019 budget and is scheduled to occur this summer in conjunction with the planned roadway urbanization project that will take place to the west (from Richmond Street to Haymeadow Avenue). This memo addresses the parking restrictions that are necessary to implement this Council-approved project.

Additionally, a letter was mailed to affected property owners which provides more detail about the project. It is attached for reference.

The following ordinance action is required:

1. Create: "Parking be prohibited on Evergreen Drive from Haymeadow Avenue to Meade Street."



March 1, 2019

Dear Evergreen Drive property owner,

For over a decade now, the City of Appleton has been working to identify opportunities to improve bicycle and pedestrian safety throughout the city. Among those efforts was the development of the City of Appleton Trails Master Plan. This plan was unanimously approved by the Common Council and provides a framework for future investments in a system of interconnected bicycle and pedestrian facilities throughout the City. You can view this plan at https://goo.gl/tMA7Pi or by scanning the QR code below.

This spring, we will be upgrading the west end of Evergreen Drive (Richmond St to Haymeadow Ave) to match the standards of our other secondary streets, adding lighting, bike lanes, and sidewalks. Our trails master plan also calls for the east end of Evergreen Drive (Haymeadow Ave to Meade St) to function as an important link for bicycles and pedestrians between the existing and future trails and bike lanes in the area. To accomplish this, three separate projects are planned for 2019:

1. <u>Richmond St to Haymeadow Ave:</u> This portion of Evergreen Dr will be paved with concrete (with curb and gutter) and will include street lights, bike lanes, a 5-foot sidewalk on the south side, and a 10-foot trail on the north side. A new crosswalk will also be added across Richmond St to connect to the existing trail by Kwik Trip. No on-street parking will be allowed.

2. <u>Haymeadow Ave to Meade St:</u> This segment of the roadway is planned to be striped and signed for bike lanes in both directions. To accomplish this, parking is planned to be removed from both sides of the roadway. The City's Municipal Services Committee will discuss this issue at their next meeting (4:30 p.m. on Monday, March 11th, 6th floor of City Center Building, 100 N. Appleton St.).

3. <u>Evergreen Dr / Meade St Intersection:</u> A push-button activated pedestrian crossing system (with strobe lights) will be installed to allow bicyclists and pedestrians to more safely cross Meade Street and access trails to the north, south and east.

By making these connections and improving these crossings, we will create access to safer walking and biking routes for residents north of I-41. This project will also provide the link to existing trails west into Grand Chute, and promote alternative modes of transportation for our residents, while improving our trail network for recreational opportunities.

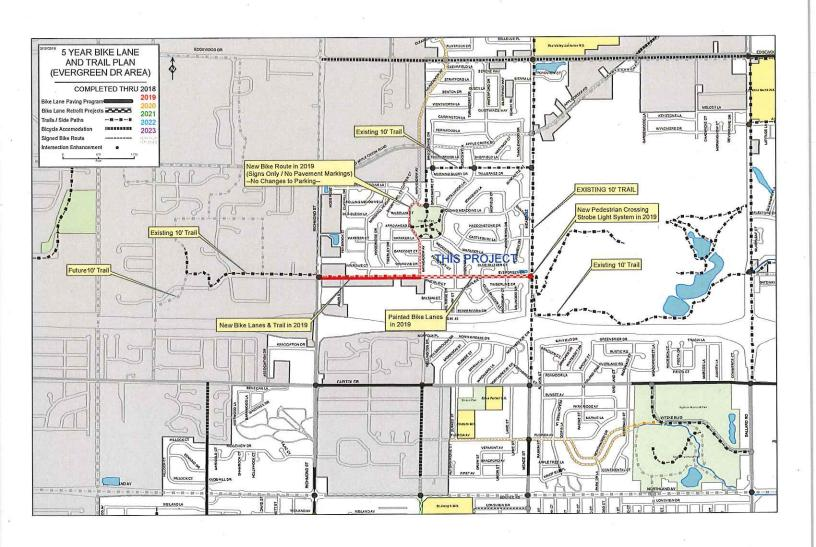
Please look over the attached drawings and feel free to contact your alderperson (Kathleen Plank, district7@appleton.org, 428-2623) or me (eric.lom@appleton.org, 832-3958), with any questions or feedback.

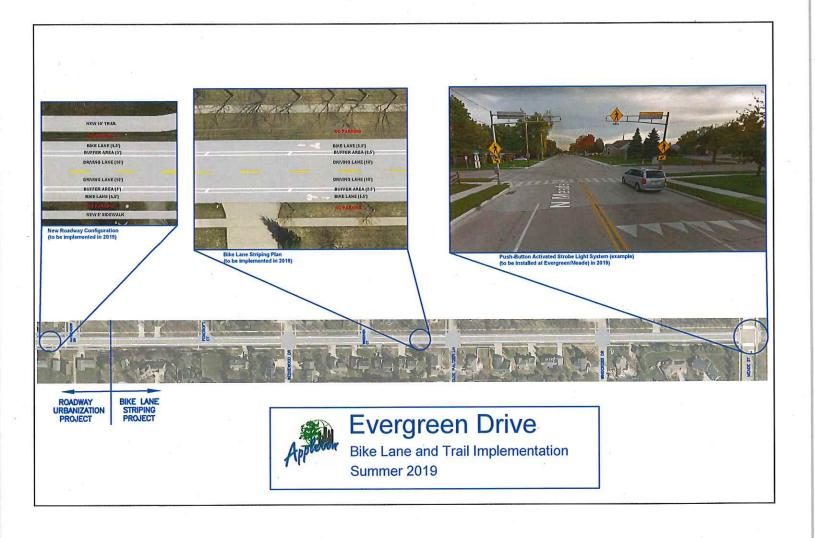
Sincerely,

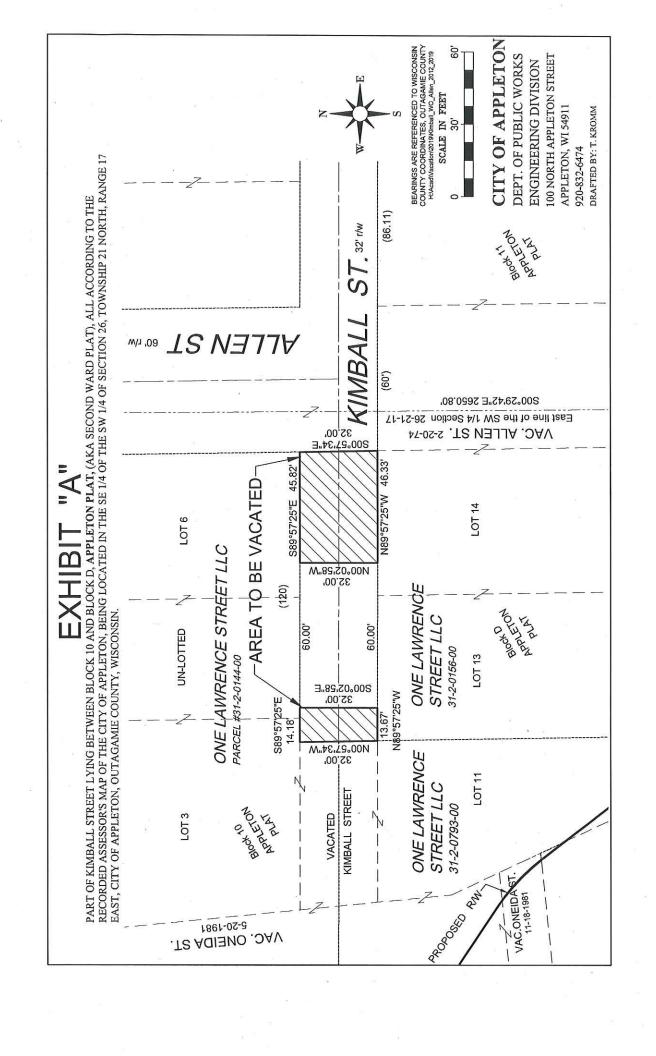
Eric S. Lom, P.E. City Traffic Engineer



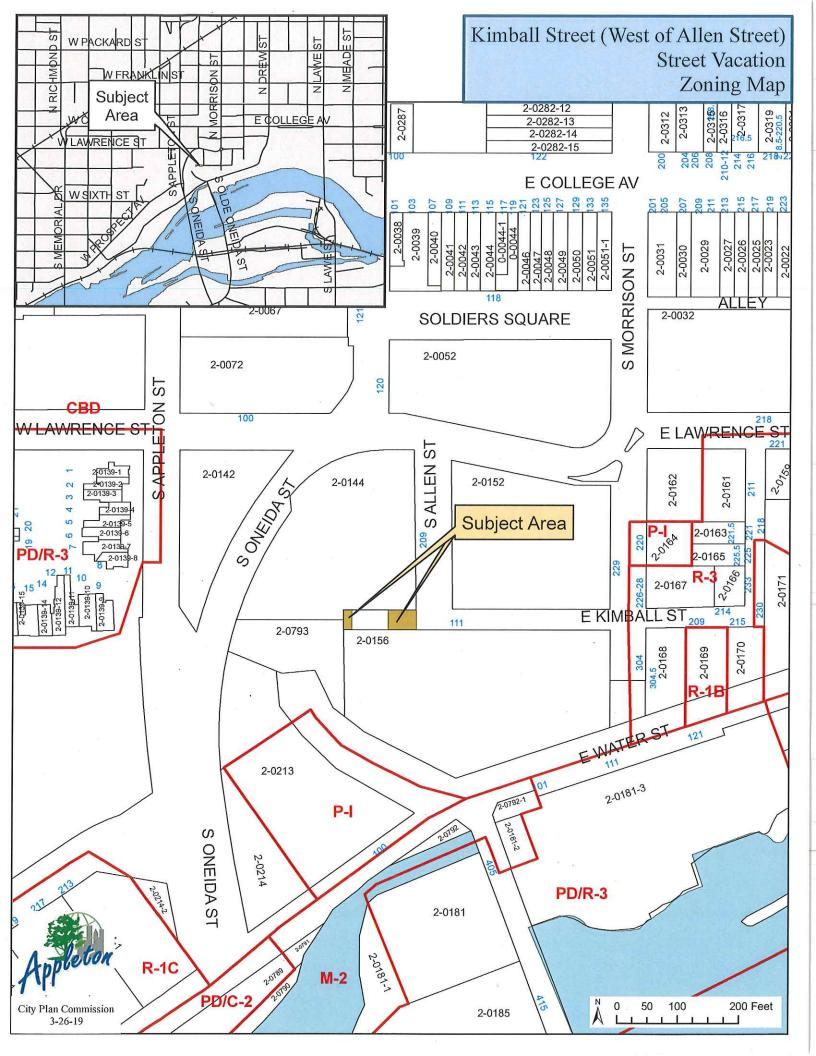
City of Appleton Traffic Section 2/28/2019













DEPARTMENT OF PUBLIC WORKS

Engineering Division - Traffic Section

2625 E. Glendale Avenue

Appleton, WI 54911

TEL (920) 832-5580

FAX (920) 832-5570

To:

Municipal Services Committee

From:

Eric S. Lom, City Traffic Engineer

Date:

April 1, 2019

Re:

Traffic-related ordinance changes for the Telulah Avenue Reconstruction Project

The Telulah Avenue Reconstruction Project will be completed this summer. This memo addresses the parking restrictions that are necessary to implement the Council-approved roadway plans.

The following ordinance action is required:

- 1. Create: "Parking be prohibited on the west side of Telulah Avenue from Calumet Street to Marion Street."
- 2. Create: "Parking be prohibited on Telulah Avenue from Coolidge Street to Calumet Street."
- 3. *Create:* "Parking be prohibited on the east side of Telulah Avenue from Calumet Street to a point 55 feet north of Robin Way."
- 4. *Create:* "Parking be prohibited on the east side of Telulah Avenue from Marion Street to a point 80 feet south of Marion Street."



To:

Municipal Services Committee

From:

Eric Lom, City Traffic Engineer

Date:

April 1, 2019

Re:

Parking restriction changes on Badger Avenue, adjacent to Appleton West High School

Follow-Up to Six-Month Trial Period

The Traffic Section was contacted by a representative from Appleton West High school regarding a parking issue on the east side of Badger Avenue, adjacent to their pool complex. The existing loading zone at this location was being overwhelmed with "regular" vehicles dropping off and picking up students, which was causing problems for the loading and unloading of team buses. In an effort to address this issue, they requested the existing loading zone (which was in effect from 7am to 9am and 2pm to 9pm on school days) be converted to "No Stopping, Standing or Parking, except Buses, from 7am to 9pm on School Days."

Based on our review of the situation, we felt this change would adequately address their concerns without any substantial downside. As such, we instituted a 6-month trial to test the changes.

Upon review at the end of the trial period, AASD was pleased with the effectiveness of the change. Additionally, we have received no negative feedback from the neighborhood regarding this change. As such we recommend making the change permanent.

To accomplish this, the following ordinance action is required:

1. *Create*: "Stopping, standing and parking be prohibited, except for buses, from 7:00 a.m. to 9:00 p.m. on school days, on the east side of Badger Avenue from a point 385 feet southeast of Schneider Place to a point 500 feet southeast of Schneider Place, as measured along the centerline of Badger Avenue."



To:

Municipal Services Committee

From:

Michael Hardy, Assistant City Traffic Engineer

Date:

April 2, 2019

Re:

Parking Change on Ashbury Dr at Mya Dr (by ANHS)

Follow-Up to Six-Month Trial Period

The Traffic Section was contacted by a citizen representing the residences along the private street Mya Drive. The citizen noted there has been increase of Appleton North High School (ANHS) students parking on Ashbury Drive in high density and proximity to Mya Drive. Their request was to restrict parking in the vicinity of Mya Drive to provide better visibility of traffic when exiting onto Ashbury Drive.

Based on a review of situation, we believed the change would have little to no negative impact, as the change would only displace a few parked vehicles that could easily relocate back to the ANHS parking lot or elsewhere on Ashbury Drive. Based on this information, we instituted a 6-month trial to test the changes.

Since implementing the change, we have received no negative feedback from the neighborhood regarding this change. As such, we recommend making the change permanent.

To accomplish this, the following ordinance action is required:

1. *Create:* "Parking be prohibited on school days from 7:30 a.m. to 4:30 p.m. on the south side of Ashbury Drive from a point 810 feet east of Ballard Road to a point 980 feet east of Ballard Road."

Paula Vandehey

From:

Karen Harkness

Sent:

Thursday, March 7, 2019 5:12 PM

To:

Linda Garvey; Paula Vandehey

Cc:

Hannah F

Subject:

Re: Superior Street Skywalk Signage

Thanks Linda.

I've copied Paula on this email she she oversees this process.

K

Sent from my iPhone

On Mar 7, 2019, at 6:09 PM, Linda Garvey < lgarvey@appletonpvh.com wrote:

Hi Karen,

I writing to verify that Red Lion Hotel Paper Valley is releasing the space on the Superior Street skywalk between the hotel and the Red ramp. We previously had a sign there but once we took that down, we decided not to add a new one in its place.

Thank you!

Linda Garvey | Hotel GM T 9207338000ext1660 | Igarvey@appletonpvh.com

Red Lion Hotel Paper Valley
333 W College Ave Appleton WI 54911 US
redlion.com | Facebook | Twitter

FASTSIGNS.
More than fast. More than signs.

Company:Tundraland Contact: Hannah

Date: 3.15.19

FASTSIGNS

Contact: Trevor

Designer: Laura Fuhs

File: Tundraland Renewal 2

Revision: 2

PROJECT DESCRIPTION

Scope:

Process: digital print

Laminate: 8520 matte Media: 180

Substrate: 6mm polymetal Surface:

D/S: S/S:

Hardware:

Font(s):

Notes: Routed Latters

Color(s):


purpose without permission from Fastsigns[®] shall not be reproduced, copied or disposed This rendering is the property of Fastsigns International, Inc. The borrower agrees it

This rendering is private & confidential

International, Inc.

130"

by Andersen. ₹ 37.8" 3.5" 12"



Client signature for approval:

If changes are required, we will be happy to provide you a second proof free of charge. Thereafter, any further proofs will be billed at a \$10.00 minimum each. By signing this release, you are approving production of the work as specified on this document. Please examine all proofs carefully for accuracy.

Date:

*COLORS SHOWN ON THIS DOCUMENT ARE A CONCEPTUAL REPRESENTATION ONLY. IF YOU NEED TO SEE A SAMPLE OF THE ACTUAL COLOR BEFORE APPROVING THE PROOF, PLEASE REDUEST A PHYSICAL COLOR SAMPLE FROM YOUR SALES REPRESENTATIVE.

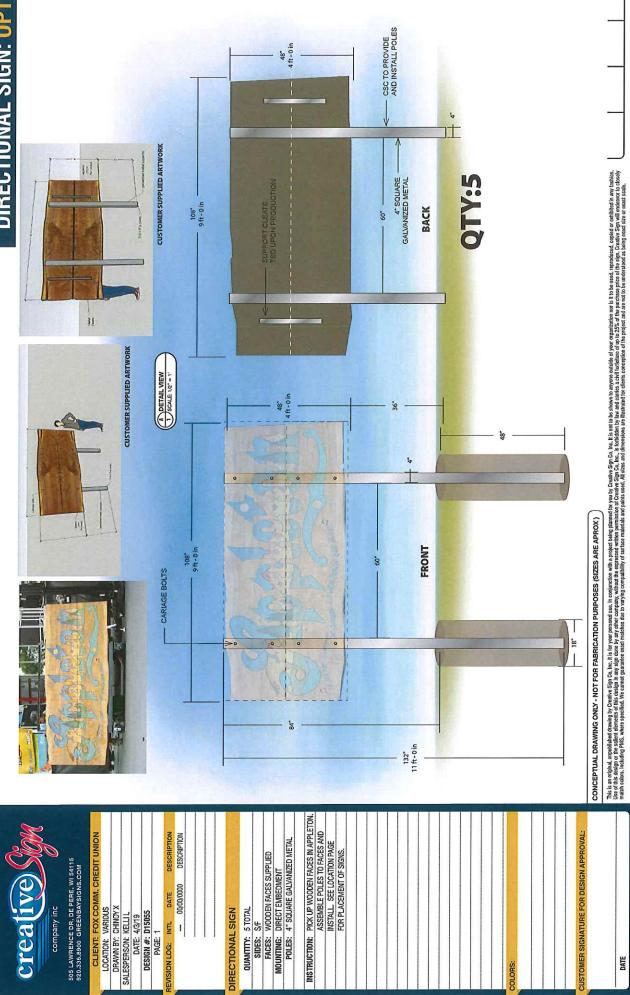
135 S. Casaloma Drive

Appleton, Wisconsin

p 920.954.9778

f 920.954.9336

e 267@fastsigns.com



DATE

IEVISION LOG:



College Av 5 SIGN COULD GO VISION CORNE -REQ'D Memorial Dr (STH 47) WISDOT R/W



CONCEPTUAL DRAWING ONLY - NOT FOR FABRICATION PURPOSES (SIZES ARE APROX)

CUSTOMER SIGNATURE FOR DESIGN APPROVAL

DATE

BETTER VISUAL OF SIGN PLACEMENT This is an original, empoblished chaning by Cheathwa Sign Co, line. It is to your prezonal use, in conjunction with a project being planned to you by Cheathwa Sign Co, line. It is not to be aboven to anyone entation of your organization now is it to be used, represented the project being planned for your by Cheathwa Sign Co, line. It is defined to be an expension or the project being planned for your by the change of the project being planned for your by the change of the project being planned for your by the change of the project planned by the project planned or the project planned and the planned



CLIENT: FOX COMM. CREDIT UNION
LOCATION: VARIOUS
DRAWN BY: CHINDY X
SALESPERSON: KELLI.
DATE: 4/27/9
DESIGN #: D15055
PAGE: 3

505 LAWRENCE DR, DE PERE, WI S4115 920,336,8900 GREENBAYSIGNS,COM DESCRIPTION

00/00/000

SITE PLAN




CONCEPTUAL DRAWING ONLY - NOT FOR FABRICATION PURPOSES (SIZES ARE APROX)

CUSTOMER SIGNATURE FOR DESIGN APPROVAL:

DATE

This is an original, unpublished drawing by Cheakive Sign Co, Inc. It is not your personal sus. In conjunction with a project being planned to you by Cheative Sign Co. Inc. It is not to be aboven to suspice mental original project being planned to your by Cheative Sign Co. Inc. It is before the supplemental planned to the supplemental store or successful planned by the supplemental planned to the supplemental planned to the supplemental store or successful planned by the supplemental planned to the supplemental store or successful planned to the su



CLIENTIFOX COMM. CREDIT UNION
LOCATION: VARIOUS
DRAWN BY:CHINOY X
SALESPERSON:KELLIL
DATE:4/3/19
DESIGN #:D15055
PAGE:4

505 LAWRENCE DR, DE PERE, WI 54115 920,336,8900 GREENBAYSIGNS, COM DESCRIPTION

DATE 00/00/0000

SITE PLAN



CONCEPTUAL DRAWING ONLY - NOT FOR FABRICATION PURPOSES (SIZES ARE APROX)

CUSTOMER SIGNATURE FOR DESIGN APPROVAL

DATE

This is an original, unpublished drawing by Creative Sign Co, line, it is not your personal use, in conjunction with a project being planned by your activities to be allowed to any original, unpublished or the sign of the second planners of linis design is any sign does by any other company, without the expressed willow permission of Creative Sign Co. Inc., is tradiction by law and carries, and original or the protection of the sign of the sign of parties of the parties of the sign of parties of the parties of the sign of parties of the sign of

BETTER VISUAL OF SIGN PLACEMENT

Department of Public Works Inspections Division

Permit Summary Count YTD Comparison

01/01/19 Thru 03/31/19

meeting community needs...enhancing quality of life."

Report Date: 4/2/2019

1 41			Total	Total
Permit	Year	Permit	Estimated	Receipt
Туре	Issued	Count	Cost	Amount
BUILDING	2012	400	10.170.470	/0.714.E0
	2018	129	18,168,478	68,714.58
	2019	121	12,971,993	56,942.16
		-6.20 %	-28.60 %	-17.13 %
DISPLAY SIGN		19721		
	2018	40	383,550	1,589.08
	2019	27	176,316	1,080.00
		-32.50 %	-54.03 %	-32.04 %
ELECTRICAL				
	2018	160	2,669,966	26,083.88
	2019	143	1,525,822	19,913.81
		-10.63 %	-42.85 %	-23.65 %
EROSION CNTL				
	2018	6		750.00
	2019	9		1,150.00
		50.00 %	%	53.33 %
HEATING				
	2018	190	4,145,678	18,642.83
	2019	200	2,504,685	15,661.87
		5.26 %	-39.58 %	-15.99 %
PLAN REVIEW				
19-11-1-11	2018	17		6,880.00
	2019	31		14,017.50
		82.35 %	%	103.74 %
PLUMBING				
LOMDEINO	2018	102	1,064,006	6,953.00
	2019	123	4,739,340	8,643.00
		20.59 %	345.42 %	24.31 %
SEWER		100000000000000000000000000000000000000	Section design de la vector de	800 Magachadon (8798)
SLWLK	2018	40	251,022	16,434.00
	2019	23	147,640	2,075.00
	2017	-42.50 %	-41.18 %	-87.37 %
MELL		12.00 /6	12.20 76	37.37 78
WELL	2010	0		340.00
	2018	9 1		360.00 40.00
	2019		0/	
		-88.89 %	%	-88.89 %

Department of Public Works Inspections Division

Permit Summary Count YTD Comparison

01/01/19 Thru 03/31/19

Report Date: 4/2/2019



