

## **City of Appleton**

100 North Appleton Street Appleton, WI 54911-4799 www.appleton.org

# Meeting Agenda - Final-revised Common Council

Wednes	sday, August 4, 2	2021 7:00 PM	Council Chambers
A.	CALL TO C	ORDER	
В.	INVOCATION	ON	
C.	PLEDGE C	OF ALLEGIANCE TO THE FLAG	
D.	ROLL CAL	L OF ALDERPERSONS	
E.	ROLL CAL	L OF OFFICERS AND DEPARTMENT HEADS	
F.	APPROVA	L OF PREVIOUS COUNCIL MEETING MINUTES	
	<u>21-1094</u>	Common Council Meeting Minutes of July 21, 2021  Attachments: CC Minutes 7-21-21.pdf	
G.	BUSINESS	S PRESENTED BY THE MAYOR	
	<u>21-1106</u>	Recognition of poems selected for the 2021 Sidewalk Poetry Pro	gram
	<u>21-1107</u>	Certificate of Recognition for the Bogenschutz Family	
	<u>21-1108</u>	Certificates of Recognition for the Emergency Operations Center	-
	<u>21-1110</u>	ARPA Fund Allocation Process	
H.	PUBLIC PA	ARTICIPATION	
I.	PUBLIC HE	EARINGS	
	21-0920	Public Hearing for Comprehensive Plan Map Amendment #2-21 LLC from One and Two Family Residential Land Use to Mixed U Use	

Attachments: Public Hearing Notice Comp Plan Amend #2-21.pdf

21-0921 Public Hearing for Rezoning #7-21 along W. Packard Street, N. Richmond Street, and W. Harris Street

Attachments: RZ #7-21 Notice of Public Hearing.pdf

- J. SPECIAL RESOLUTIONS
- K. ESTABLISH ORDER OF THE DAY
- L. COMMITTEE REPORTS

#### 1. MINUTES OF THE MUNICIPAL SERVICES COMMITTEE

<u>21-0870</u> Approve updated Sidewalk Maintenance Policy.

Attachments: Sidewalk Maintance Policy.pdf

Legislative History

6/21/21 Municipal Services recommended for approval

Committee

21-0872 Approve update to Municipal Code Section 4-141 regarding prohibited accessory buildings.

Attachments: Municipal Code 4-141.pdf

Update-Section 4-141 Municipal Code.pdf

Legislative History

6/21/21 Municipal Services recommended for approval

Committee

7/7/21 Common Council referred to the Municipal Services Committee

7/12/21 Municipal Services held

Committee

7/26/21 Municipal Services recommended for approval

Committee

Amend: remove part 2 from section (f) prohibiting pole buildings greater than

200 sq. ft. 4-1 passes.

21-0873 Approve update to Municipal Code Section 4-392 related to electrical work

by a home owner.

Attachments: Municipal Code 4-392.pdf

Legislative History

6/21/21 Municipal Services recommended for approval

Committee

7/7/21 Common Council referred to the Municipal Services Committee

7/12/21 Municipal Services held Committee recommended for approval 7/26/21 **Municipal Services** Committee 21-1049 Request from AT&T for a street occupancy permit to place a cabinet in the terrace at 2018 S. Kernan Avenue. Attachments: AT&T-2018 S Kernan Ave.pdf Legislative History 7/26/21 recommended for approval **Municipal Services** Committee 21-1050 Request from AT&T for a street occupancy permit to place a cabinet in the terrace at 1407 W. Kamps Avenue. Attachments: AT&T-1407 W Kamps Ave.pdf Legislative History 7/26/21 Municipal Services recommended for approval Committee 21-1052 Request from AT&T for a street occupancy permit to place a cabinet in the terrace at 1130 W. Commercial Street. Attachments: AT&T-1130 W Commercial St.pdf Legislative History 7/26/21 Municipal Services recommended for approval Committee 21-1053 Request from Ruby's Pantry for a monthly street occupancy permit to close a portion of Ida Street the first Tuesday of each month from 2:00 p.m. to 7:00 p.m. adjacent to First English Lutheran Church. Attachments: First English Lutheran Church-St Occ Permit.pdf Legislative History 7/26/21 recommended for approval Municipal Services Committee 21-1054 Approve updated InterGovernmental Agreement with the Town of Grand Chute and Outagamie County for intersection improvements at CTH OO/Oneida Street, CTH OO/Ballard Road and CTH OO/Roemer Road. Attachments: CTH OO-Intersection Improvements.pdf Legislative History 7/26/21 Municipal Services recommended for approval

Committee

21-1055 Approve Six Month Trial Period to convert existing 5 minute loading zone (5:00 p.m. to 11:00 p.m.) and taxi loading zone only (11:00 p.m. to 3:00 a.m.) to a standard 15-minute loading zone (5:00 p.m. to 3:00 a.m.) for the six parking stalls on the north side of the 400 W. College Avenue block adjacent to the Fox Cities PAC.

Attachments: 400 W College Ave-parking meters.pdf

Legislative History

7/26/21 Municipal Services recommended for approval

Committee

Request from Building for Kids Children's Museum for a street occupancy 21-1056 permit to install stickers and spray paint for a safe route to the museum. All installation and maintenance is the responsibility of the museum.

Attachments: Building for Kids-St Occ Permit.pdf

Legislative History

7/26/21 recommended for approval Municipal Services

Committee

Approve proposed traffic control for Trail View Estates South Subdivision. 21-1060

Attachments: Trail View Estate South Subdivision.pdf

Legislative History

7/26/21 recommended for approval Municipal Services

Committee

21-1061 Approve proposed traffic control for the Sixth and Seventh Additions to

Emerald Valley Subdivision.

Attachments: Subdivision traffic control-Emerald Valley.pdf

Legislative History

7/26/21 Municipal Services recommended for approval

Committee

21-1064 Approve proposed parking restrictions related to the Bennett

Street/Wisconsin Avenue enhanced pedestrian crossing.

Attachments: Parking changes-Bennett St-Wisconsin Ave.pdf

Legislative History

7/26/21 Municipal Services recommended for approval

Committee

21-1065 Approve proposed parking restrictions related to the Meade Street/Grant Street enhanced pedestrian crossing.

Attachments: Parking changes-Meade St-Grant St.pdf

Legislative History

7/26/21 Municipal Services recommended for approval

Committee

#### 2. MINUTES OF THE SAFETY AND LICENSING COMMITTEE

21-1051 Class "A" Beer and "Class A" Liquor- Cider Only Change of Agent application for Kwik Trip Inc, d/b/a Tobacco Outlet Plus Grocery, Pattie Jo Vergenz, New Agent, located at 1342 W Prospect Ave, contingent upon approval from the Police Department.

Attachments: Pattie Jo Vergenz S&L.pdf

Legislative History

7/28/21 Safety and Licensing recommended for approval

Committee

#### 3. MINUTES OF THE CITY PLAN COMMISSION

21-0847 Request to approve Comprehensive Plan 2010-2030 Future Land Use Map Amendment #2-21 for 719 West Packard Street (Tax Id #31-5-1232-00) from future One and Two-Family Residential land use designation to Mixed Use land use designation, as shown on the attached map, and approve the attached Resolution

<u>Attachments:</u> StaffReport\_FormerVFWSite\_CompPlan+Rezoning\_For06-23-21.pdf

EmailFromAnaHauser\_07-14-21.pdf

Legislative History

6/23/21 City Plan Commission recommended for approval

Proceeds to Council on August 4, 2021.

21-0849 Request to approve Rezoning #7-21 for subject parcels generally located west of North Richmond Street and south of West Packard Street (Tax Id #31-5-1232-00, #31-5-1234-00, #31-5-1236-00, and #31-5-1238-00), including the adjacent one-half (1/2) right-of-way of West Packard Street, North Richmond Street (aka S.T.H. 47), and West Harris Street, as shown on the attached maps, from C-2 General Commercial District, R-2 Two-Family District, and R-1C Central City Residential District to C-1 Neighborhood Mixed Use District

Attachments: StaffReport FormerVFWSite CompPlan+Rezoning For06-23-21.pdf

EmailFromAnaHauser 07-14-21.pdf

Legislative History

6/23/21 City Plan Commission recommended for approval

Proceeds to Council on August 4, 2021.

#### 4. MINUTES OF THE PARKS AND RECREATION COMMITTEE

#### 5. MINUTES OF THE FINANCE COMMITTEE

21-0946 Request to approve the allocation of excess General Fund balance at December 31, 2020 and the following related 2021 Budget amendments:

_		_		
C	nera			
1701	1612		111161	

Transfer Out - Debt Service/Capital Projects Fund	+\$3	,840,000
Transfer Out - Industrial Park Land Fund	+\$	250,000
Transfer Out - Facilities Capital Projects Fund	+\$	185,000
Transfer Out - IT Capital Projects Fund	+\$	65,000
Mayor's Office	+\$	75,000
Public Works Department	+\$	200,000
Finance Department	+\$	50,000
General Fund Balance - Reserve for Brand Study	+\$	450,000
General Fund Balance	- \$5	5,115,000

#### **Debt Service/Capital Projects Fund**

Transfer In - General Fund	+\$3,840,000
Debt Service Reduction	+\$3,840,000

#### **Industrial Park Land Fund**

Transfer In - General Fund	+\$	250,000
Industrial Park Land	+\$	250,000

#### Facilities Management Capital Projects Fund

Transfer In - General Fund	+\$	185,000
Parks Improvements	+\$	175,000
City Hall Improvements	+\$	10,000

#### **Information Technology Capital Projects Fund**

Fransfer In - General Fund	+\$	65,000
Council Chamber AV Project	+\$	65,000

to allocate excess general fund balance at 12/31/20 per City Fund Balance Policy (2/3 vote of Council required)

Attachments: Finance Committee - Fund Balance Policy 2021.pdf

Mayor Memo.pdf

Legislative History

7/12/21 Finance Committee recommended for approval

	7/21/21	Common Council  This item was referred back  Zeeland.	referred to the Finance Committee to the Finance Committee by Alderperson Van
	7/26/21	Finance Committee  Amended to include the cha Mayor.	recommended for approval anges outlined in the attached Memo from the
<u>21-0949</u>	Faith Techr		atment Facility Fire Alarm project to of \$51,228 with a contingency of \$61,228
	Attachment	s: 2021 WT Fire Alarm.pdf	
	Legislative His	<u>story</u>	
	7/26/21	Finance Committee	recommended for approval
<u>21-1032</u>	Mayor's Re	esponse to Resolution #9-Re	-21, Transportation Utility Study
	Attachments	s: #9-R-21 TU Resolution.pdf	
		_	esolution Response Memo.pdf
	Legislative His	storv	
	7/21/21	Common Council	referred to the Finance Committee
	7/26/21	Finance Committee	recommended for approval
<u>21-1069</u>	•		Beth Nienhaus in the amount of leball complex at Telulah Park
	Attachment	s: 2021 Donation for Pickleball C	Courts.pdf
	Legislative His	story	
	7/26/21	Finance Committee	recommended for approval
<u>21-1075</u>	Parks Hard for installing of \$60,947	lscapes Project - AMP Park g Engineered Base Stabilize resulting in an increase of t	for Contract 42-21 for the 2021 ing Lot #3 Reconstruction Project er (EBS) and drain tile in the amount he contingency from \$50,000 to contract amount of \$10,947
	Attachment	s: 2021 AMP Parking Lot #3 Rer	novation Change Order #1.pdf
	Legislative His	story	
	7/26/21	Finance Committee	recommended for approval

21-1076 RIVERSIDE CEMETERY ASSOCIATION submitting a request for payment for maintenance of Veteran's graves

<u>Attachments:</u> Riverside Cemetery - 2021 Veteran Grave Care Reimbursement.pdf

Riverside Cemetery - Veterans July 2020 to June 2021.pdf

Riverside Cemetery - Military Report - 7-14-2021.xlsx

Legislative History

7/26/21 Finance Committee recommended for approval

#### 6. MINUTES OF THE COMMUNITY AND ECONOMIC DEVELOPMENT COMMITTEE

#### 7. MINUTES OF THE UTILITIES COMMITTEE

21-1042 Amend 2021A Stormwater Management Plan Review contract with Brown and Caldwell by an increase of \$20,000 for a total contract amount not to exceed \$57,500.

Attachments: 2021A SWM Plan Review BC Amendment Memo Util Cmte.pdf

Legislative History

7/27/21 Utilities Committee recommended for approval

21-1043 Amend 2021B Stormwater Management Plan Review contract with raSmith by an increase of \$20,000 for a total contract amount not to exceed \$57,500.

Attachments: 2021B SWM Plan Review raSmith Amendment Memo Util Cmte.pdf

Legislative History

7/27/21 Utilities Committee recommended for approval

## 8. MINUTES OF THE HUMAN RESOURCES & INFORMATION TECHNOLOGY COMMITTEE

21-0830 Request to approve Information Technology to overhire position of Help Desk Analyst.

Attachments: Help Desk Overhire Request 2021.pdf

Legislative History

7/28/21 Human Resources & recommended for approval

Information Technology

Committee

#### 9. MINUTES OF THE FOX CITIES TRANSIT COMMISSION

#### 10. MINUTES OF THE BOARD OF HEALTH

#### M. CONSOLIDATED ACTION ITEMS

#### N. ITEMS HELD

21-0853

Request to approve Rezoning #8-21 for the subject undeveloped parcel located on Coolidge Court (Tax Id #31-9-1117-00), including the adjacent one-half (1/2) right-of-way, as shown on the attached maps, from PD/C-2 Planned Development General Commercial District #34-84 to R-3 Multi-Family District

Attachments: StaffReport CoolidgeCourt Rezoning For06-23-21.pdf

#### Legislative History

6/23/21 City Plan Commission recommended for approval

Proceeds to Council on July 21, 2021.

7/21/21 Common Council held

#### O. ORDINANCES

21-1093 Ordinances #40-21, #42-21 through #56-21

Attachments: Ordinances going to Council 8-4-21.pdf

- P. LICENSE APPLICATIONS AND COMMUNICATIONS REFERRED TO COMMITTEES OF JURISDICTION
- Q. RESOLUTIONS SUBMITTED BY ALDERPERSONS REFERRED TO COMMITTEES OF JURISDICTION
- R. OTHER COUNCIL BUSINESS
- S. ADJOURN

Kami Lynch, City Clerk

Reasonable accommodations for persons with disabilities will be made upon request and if feasible.

Remote meeting attendance may be permitted pursuant to Section 2-29 of the Appleton Municipal Code and Rules of Council.



### **City of Appleton**

100 North Appleton Street Appleton, WI 54911-4799 www.appleton.org

# Meeting Minutes - Final Common Council

Wednesday, July 21, 2021 7:00 PM Council Chambers

A. CALL TO ORDER

The meeting was called to order by Mayor Woodford at 7:00 p.m.

B. INVOCATION

The Invocation was offered by Alderperson Schultz

- C. PLEDGE OF ALLEGIANCE TO THE FLAG
- D. ROLL CALL OF ALDERPERSONS

#### **Alderperson Smith was Absent**

Present: 14 - Alderperson William Siebers, Alderperson Vered Meltzer, Alderperson Brad

Firkus, Alderperson Joe Martin, Alderperson Katie Van Zeeland,

Alderperson Denise Fenton, Alderperson Matthew Reed, Alderperson Alex

Schultz, Alderperson Michael Smith, Alderperson Kristin Alfheim,

Alderperson Nate Wolff, Alderperson Sheri Hartzheim, Alderperson Chad

Doran and Mayor Jake Woodford

Excused: 2 - Alderperson Maiyoua Thao and Alderperson Joe Prohaska

E. ROLL CALL OF OFFICERS AND DEPARTMENT HEADS

All were represented with the exception of Utilities, who was excused.

F. APPROVAL OF PREVIOUS COUNCIL MEETING MINUTES

21-1002 Common Council Meeting Minutes of July 7, 2021

Attachments: CC Minutes 7-7-21.pdf

Alderperson Doran moved, seconded by Alderperson Firkus, that the Minutes be approved. Roll Call. Motion carried by the following vote:

Aye: 12 - Alderperson William Siebers, Alderperson Vered Meltzer, Alderperson Brad

Firkus, Alderperson Joe Martin, Alderperson Katie Van Zeeland,

Alderperson Denise Fenton, Alderperson Matthew Reed, Alderperson Alex Schultz, Alderperson Kristin Alfheim, Alderperson Nate Wolff, Alderperson

Sheri Hartzheim and Alderperson Chad Doran

Excused: 2 - Alderperson Maiyoua Thao and Alderperson Joe Prohaska

Absent: 1 - Alderperson Michael Smith

Abstained: 1 - Mayor Jake Woodford

#### G. BUSINESS PRESENTED BY THE MAYOR

21-1022 Proclamations:

- Parks & Recreation Month

- Children's Week

Attachments: Parks and Recreation Month Proclamation.pdf

Childrens Week Proclamation.pdf

21-1028 Parade Committee Awards & Recognition of Harvey Samson

The awards and recognition were presented.

21-1031 8th Grade Team 10851B VEX IQ Robotics from Riverview Lutheran

School

<u>21-1029</u> Human Resources Director Recommendation

<u>Attachments:</u> HR Director Recommendation to Council.pdf

Jay Ratchman Resume.pdf

Alderperson Alfheim moved, seconded by Alderperson Firkus, that the Human Resources Director Appointment be approved. Roll Call. Motion carried by the following vote:

Aye: 12 - Alderperson William Siebers, Alderperson Vered Meltzer, Alderperson Brad

Firkus, Alderperson Joe Martin, Alderperson Katie Van Zeeland,

Alderperson Denise Fenton, Alderperson Matthew Reed, Alderperson Alex Schultz, Alderperson Kristin Alfheim, Alderperson Nate Wolff, Alderperson

Sheri Hartzheim and Alderperson Chad Doran

Excused: 2 - Alderperson Maiyoua Thao and Alderperson Joe Prohaska

Absent: 1 - Alderperson Michael Smith

Abstained: 1 - Mayor Jake Woodford

<u>21-1030</u> Library Board Appointments

<u>Attachments:</u> <u>Library Board Appointment Memo 7'21'21.pdf</u>

Alderperson Van Zeeland moved, seconded by Alderperson Fenton, that the Library Board Appointments be approved. Roll Call. Motion carried by the following vote:

Aye: 12 - Alderperson William Siebers, Alderperson Vered Meltzer, Alderperson Brad

Firkus, Alderperson Joe Martin, Alderperson Katie Van Zeeland,

Alderperson Denise Fenton, Alderperson Matthew Reed, Alderperson Alex Schultz, Alderperson Kristin Alfheim, Alderperson Nate Wolff, Alderperson

Sheri Hartzheim and Alderperson Chad Doran

Excused: 2 - Alderperson Maiyoua Thao and Alderperson Joe Prohaska

Absent: 1 - Alderperson Michael Smith

Abstained: 1 - Mayor Jake Woodford

#### H. PUBLIC PARTICIPATION

Jennifer Stephany, ADI spoke regarding Item 21-0974

#### I. PUBLIC HEARINGS

21-0827 Public Hearing for Comprehensive Plan Map Amendment #1-21 -

Commercial Horizons Inc. from Public/Institutional Land Use to

Commercial Land Use

Attachments: Public Hearing Notice CC Comp Plan Amend #1-21.pdf

The Public Hearing was held, no one spoke during the hearing.

21-0828 Public Hearing for Rezoning #5-21 for Commercial Horizons - N. Alvin

Street from P-I Public Institutional District to C-2 General Commercial

District.

Attachments: RZ #5-21 Notice of Public Hearing.pdf

The Public Hearing was held, no one spoke during the hearing.

21-0923 Public Hearing for Rezoning #6-21, Family Video, from PD/C-2 Family

Video Planned Development District #23-99 to C-2 General Commercial

District

Attachments: RZ #6-21\_Notice of Public Hearing.pdf

The Public Hearing was held. Michael Cohen, representing the applicant spoke during

the hearing.

Public Hearing for Rezoning #8-21 Coolidge Court from PD/C-2 Planned Development General Commercial District #34-84 to R-3 Multi-Family District

Attachments: RZ #8-21 Notice of Public Hearing.pdf

The Public Hearing was held. No one spoke during the hearing.

#### J. SPECIAL RESOLUTIONS

21-1019 Resolution Authorizing and Providing for the Sale and Issuance of

\$14,500,000 General Obligation Promissory Notes

Attachments: Appleton 2021 G.O. Promissory Notes - Award Resolution.pdf

Appleton 2021 G.O. Promissory Notes - FINAL Award Resolution.pdf

Alderperson Meltzer moved, seconded by Alderperson Fenton, that the Final Resolution as attached, be approved. Roll Call. Motion carried by the following vote:

Aye: 12 - Alderperson William Siebers, Alderperson Vered Meltzer, Alderperson Brad

Firkus, Alderperson Joe Martin, Alderperson Katie Van Zeeland,

Alderperson Denise Fenton, Alderperson Matthew Reed, Alderperson Alex Schultz, Alderperson Kristin Alfheim, Alderperson Nate Wolff, Alderperson

Sheri Hartzheim and Alderperson Chad Doran

Excused: 2 - Alderperson Maiyoua Thao and Alderperson Joe Prohaska

Absent: 1 - Alderperson Michael Smith

Abstained: 1 - Mayor Jake Woodford

21-1020

Resolution Authorizing and Providing for the Sale and Issuance of \$8,360,000 Water System Revenue Refunding Bonds

<u>Attachments:</u> Appleton 2021 Water Revenue Refunding Bonds - Award

Resolution.pdf

Appleton 2021 Water Revenue Refunding Bonds - FINAL Award

Resolution.pdf

Alderperson Fenton moved, seconded by Alderperson Doran, that the Final Resolution as attached, be approved. Roll Call. Motion carried by the following vote:

Aye: 12 - Alderperson William Siebers, Alderperson Vered Meltzer, Alderperson Brad

Firkus, Alderperson Joe Martin, Alderperson Katie Van Zeeland,

Alderperson Denise Fenton, Alderperson Matthew Reed, Alderperson Alex Schultz, Alderperson Kristin Alfheim, Alderperson Nate Wolff, Alderperson

Sheri Hartzheim and Alderperson Chad Doran

Excused: 2 - Alderperson Maiyoua Thao and Alderperson Joe Prohaska

Absent: 1 - Alderperson Michael Smith

Abstained: 1 - Mayor Jake Woodford

21-1021 Resolution Authorizing and Providing for the Sale and Issuance of \$9,040,000 Sewerage System Revenue Refunding Bonds

Attachments: Appleton 2021 Sewer Revenue Refunding Bonds - Award

Resolution.pdf

Appleton 2021 Sewer Revenue Refunding Bonds - FINAL Award

Resolution.pdf

Alderperson Fenton moved, seconded by Alderperson Meltzer, that the Final Resolution as attached, be approved. Roll Call. Motion carried by the following vote:

Aye: 12 - Alderperson William Siebers, Alderperson Vered Meltzer, Alderperson Brad

Firkus, Alderperson Joe Martin, Alderperson Katie Van Zeeland,

Alderperson Denise Fenton, Alderperson Matthew Reed, Alderperson Alex Schultz, Alderperson Kristin Alfheim, Alderperson Nate Wolff, Alderperson

Sheri Hartzheim and Alderperson Chad Doran

Excused: 2 - Alderperson Maiyoua Thao and Alderperson Joe Prohaska

Absent: 1 - Alderperson Michael Smith

Abstained: 1 - Mayor Jake Woodford

#### K. ESTABLISH ORDER OF THE DAY

21-0851

Request to approve Rezoning #6-21 for the subject parcel located at 2700 East Calumet Street (Tax Id #31-4-5880-00), including the adjacent one-half (1/2) right-of-way of East John Street and East Calumet Street, as shown on the attached maps, from PD/C-2 Family Video Planned Development General Commercial District #23-99 to C-2 General Commercial District

Attachments: StaffReport Family Video Rezoning For06-23-21.pdf

Alderperson Martin moved, seconded by Alderperson Schultz, that the Rezoning be approved. Roll Call. Motion carried by the following vote:

Aye: 12 - Alderperson William Siebers, Alderperson Vered Meltzer, Alderperson Brad

Firkus, Alderperson Joe Martin, Alderperson Katie Van Zeeland,

Alderperson Denise Fenton, Alderperson Matthew Reed, Alderperson Alex Schultz, Alderperson Kristin Alfheim, Alderperson Nate Wolff, Alderperson

Sheri Hartzheim and Alderperson Chad Doran

Excused: 2 - Alderperson Maiyoua Thao and Alderperson Joe Prohaska

Absent: 1 - Alderperson Michael Smith

Abstained: 1 - Mayor Jake Woodford

Request to approve Rezoning #8-21 for the subject undeveloped parcel located on Coolidge Court (Tax Id #31-9-1117-00), including the adjacent one-half (1/2) right-of-way, as shown on the attached maps, from PD/C-2 Planned Development General Commercial District #34-84 to R-3 Multi-Family District

Attachments: StaffReport CoolidgeCourt Rezoning For06-23-21.pdf

Alderperson Schultz moved, seconded by Alderperson Van Zeeland, that Rezoning #8-21 be held. Roll Call. Motion carried by the following vote:

Aye: 9 - Alderperson William Siebers, Alderperson Vered Meltzer, Alderperson Katie Van Zeeland, Alderperson Denise Fenton, Alderperson Matthew Reed, Alderperson Alex Schultz, Alderperson Kristin Alfheim, Alderperson Nate Wolff and Alderperson Sheri Hartzheim

Nay: 3 - Alderperson Brad Firkus, Alderperson Joe Martin and Alderperson Chad Doran

Excused: 2 - Alderperson Maiyoua Thao and Alderperson Joe Prohaska

Absent: 1 - Alderperson Michael Smith

Abstained: 1 - Mayor Jake Woodford

Request to approve the allocation of excess General Fund balance at December 31, 2020 and the following related 2021 Budget amendments:

General Fund
--------------

General i unu		
Transfer Out - Debt Service/Capital Projects Fund	+\$3	3,840,000
Transfer Out - Industrial Park Land Fund	+\$	250,000
Transfer Out - Facilities Capital Projects Fund	+\$	210,000
Transfer Out - IT Capital Projects Fund	+\$	65,000
Mayor's Office	+\$	75,000
Public Works Department	+\$	175,000
Finance Department	+\$	50,000
General Fund Balance - Reserve for Brand Study	+\$	450,000
General Fund Balance	- \$5	5,115,000
Debt Service/Capital Projects Fund		
Transfer In - General Fund	+\$3	3,840,000
Debt Service Reduction	+\$3	3,840,000
Industrial Park Land Fund		
Transfer In - General Fund	+\$	250,000
Industrial Park Land	+\$	250,000
Facilities Management Capital Projects Fund		
Transfer In - General Fund	+\$	210,000
Parks Improvements	+\$	200,000
City Hall Improvements	+\$	10,000
Information Technology Capital Projects Fund		
Transfer In - General Fund	+\$	65,000

to allocate excess general fund balance at 12/31/20 per City Fund Balance Policy (2/3 vote of Council required)

65,000

Attachments: Finance Committee - Fund Balance Policy 2021.pdf

Council Chamber AV Project

This item was referred back to the Finance Committee by Alderperson Van Zeeland.

This Report Action Item was referred to the Finance Committee due back on 7/26/2021.

Request to approve change to seasonal pay plan to move election worker positions to a fixed hourly rate.

<u>Attachments:</u> Seasonal election position change.pdf

Alderperson Fenton moved, seconded by Alderperson Van Zeeland, that the Election Worker Pay Modification be approved. Roll Call. Motion carried by the following vote:

Aye: 10 - Alderperson William Siebers, Alderperson Vered Meltzer, Alderperson Brad Firkus, Alderperson Joe Martin, Alderperson Katie Van Zeeland, Alderperson Denise Fenton, Alderperson Matthew Reed, Alderperson Kristin Alfheim, Alderperson Nate Wolff and Alderperson Chad Doran

Nay: 1 - Alderperson Alex Schultz

Excused: 2 - Alderperson Maiyoua Thao and Alderperson Joe Prohaska

Absent: 1 - Alderperson Michael Smith

Abstained: 2 - Alderperson Sheri Hartzheim and Mayor Jake Woodford

21-0867

Temporary Class "B" Beer and "Class B" Wine License application for Sculpture Valley, Dave Willems, Person in Charge, located at Houdini Plaza for Mile of Music, August 5-8, 2021, contingent upon approval from all departments.

Attachments: MoM-Houdini Plaza S&L.pdf

Alderperson Fenton moved, seconded by Alderperson Hartzheim, that the license be approved. Roll Call. Motion carried by the following vote:

Aye: 11 - Alderperson William Siebers, Alderperson Vered Meltzer, Alderperson Brad Firkus, Alderperson Joe Martin, Alderperson Katie Van Zeeland, Alderperson Denise Fenton, Alderperson Matthew Reed, Alderperson Kristin Alfheim, Alderperson Nate Wolff, Alderperson Sheri Hartzheim and Alderperson Chad Doran

Excused: 2 - Alderperson Maiyoua Thao and Alderperson Joe Prohaska

Absent: 1 - Alderperson Michael Smith

Abstained: 2 - Alderperson Alex Schultz and Mayor Jake Woodford

21-0869

Temporary Class "B" Beer and "Class B" Wine License application for Sculpture Valley, Dave Willems, Person in Charge, located at 303 N Oneida St, Outer Edge Stage for Mile of Music, August 5-8, 2021, contingent upon approval from all departments.

Attachments: MoM-Outer Edge Stage S&L.pdf

Alderperson Hartzheim moved, seconded by Alderperson Fenton, that the Report Action Item be approved. Roll Call. Motion carried by the following vote:

Aye: 11 - Alderperson William Siebers, Alderperson Vered Meltzer, Alderperson Brad

Firkus, Alderperson Joe Martin, Alderperson Katie Van Zeeland, Alderperson Denise Fenton, Alderperson Matthew Reed, Alderperson Kristin Alfheim, Alderperson Nate Wolff, Alderperson Sheri Hartzheim and

Alderperson Chad Doran

Excused: 2 - Alderperson Maiyoua Thao and Alderperson Joe Prohaska

Absent: 1 - Alderperson Michael Smith

Abstained: 2 - Alderperson Alex Schultz and Mayor Jake Woodford

#### L. COMMITTEE REPORTS

#### Balance of the action items on the agenda.

Alderperson Martin moved, Alderperson Alfheim seconded, to approve the balance of the agenda. The motion carried by the following vote:

Aye: 12 - Alderperson William Siebers, Alderperson Vered Meltzer, Alderperson Brad

Firkus, Alderperson Joe Martin, Alderperson Katie Van Zeeland,

Alderperson Denise Fenton, Alderperson Matthew Reed, Alderperson Alex Schultz, Alderperson Kristin Alfheim, Alderperson Nate Wolff, Alderperson

Sheri Hartzheim and Alderperson Chad Doran

Excused: 2 - Alderperson Maiyoua Thao and Alderperson Joe Prohaska

Absent: 1 - Alderperson Michael Smith

Abstained: 1 - Mayor Jake Woodford

#### 1. MINUTES OF THE MUNICIPAL SERVICES COMMITTEE

21-0863 Alvin Street, from Wisconsin Avenue to Marquette Street, be reconstructed with asphalt pavement and concrete curb & gutter to a width of 31' from back of curb to back of curb, which is 2' narrower than the existing street. Existing parking provisions within the project limits will

remain unchanged.

This Report Action Item was approved.

21-0971 Request from Appleton Downtown Inc. for a street occupancy permit to host a Sidewalk Sale on Saturday, August 7, 2021 from 10:00 am to 6:00 pm (during Mile of Music) on the College Avenue beautification strip from

600 W. College Avenue to 300 E. College Avenue.

Attachments: ADI Sidewalk Sale during M.O.M.pdf

21-0972 Approve Department of Public Works Modified Operations Plan effective April 1, 2022.

<u>Attachments:</u> Proposed Modified Operations Plan for DPW.pdf

This Report Action Item was approved.

21-0973 Request from Creative Downtown Appleton Inc. for a street occupancy permit to install outdoor LED string lights on the College Avenue planter railings, from Badger Avenue to Drew Street, for the remainder of the 2021 summer season.

<u>Attachments:</u> Request from CDA to install LED lights.pdf

This Report Action Item was approved.

21-0974 Request from Creative Downtown Appleton Inc. for a street occupancy permit to place an on-street parklet in parking stalls STN 102 and STN 104 on the east side of the 100 N. State Street block from August 1, 2021 through September 30, 2021. This would be a pilot program in hopes of developing a full Parklet Policy for future consideration.

Attachments: Request from CDA for a parklet pilot program.pdf

This Report Action Item was approved.

21-0975 Approve parking restriction changes on the 300 block of N. Kalata Place. Follow-up to six month trial period.

Attachments: Parking Restriction Change on the 300 block of N. Kalata Place.pdf

This Report Action Item was approved.

21-0976 Approve reducing the speed limit on French Road from CTH JJ to the north City limits from 45 MPH to 35 MPH.

Attachments: Speed Limit Change on French Road.pdf

<u>21-0977</u>	Approve removal of traffic signal and installation of all-way stop control at
	the intersection of Lawrence Street and Walnut Street. Follow-up to six
	month trial period.

<u>Attachments:</u> <u>Traffic Signal Removal Test.pdf</u>

This Report Action Item was approved.

21-0978 Approve parking restriction changes on N. Jarchow Street and E. Lindbergh Street near Franklin Elementary School. Follow-up to six month trial period.

Attachments: Parking Restriction changes near Franklin Elementary SChool.pdf

This Report Action Item was approved.

21-0979 Approve proposed traffic control for Phase 2 of the North Edgewood Estates Subdivision.

Attachments: Proposed traffic control for Phase 2 of the North Edgewood Estates

Subdivision.pdf

This Report Action Item was approved.

21-0980 Approve Six Month Trial Period to convert existing commercial truck loading zone to standard 15-minute loading zone for the first three parking stalls on the southside of College Avenue east of Appleton Street.

<u>Attachments:</u> Six Month Trial Period to Convert Loading Zones.pdf

This Report Action Item was approved.

21-0981 Request from Postmaster Ryan Schultz for a street occupancy permit to relocate the USPS collection box during the Zuelke Building construction project in the Oneida Street right-of-way at 103 W. College Avenue.

<u>Attachments:</u> Request to Relocate USPS Collection Box.pdf

#### 2. MINUTES OF THE SAFETY AND LICENSING COMMITTEE

Class "B" Beer and "Class B" Liquor License application for Los Amigos LLC d/b/a Mr. Taco, Julia Nino Gomez, Agent, located at 106 S State St, contingent upon approval from Health, DPW and Inspections departments.

Attachments:

Mr. Taco.pdf

Mr.TacoDenial July 2021 SL.pdf

The Committee recommendation to deny the license was approved.

21-0825

Class "B" Beer License application for Jackson Investment Group LLC d/b/a Jimmy's Chicken and Fish, James Jackson III, Agent, located at 205 N Richmond St, contingent upon approval from the Community Development department.

Attachments: Jimmy's Chicken and Fish.pdf

This Report Action Item was approved.

21-0834

Class "B" Beer and "Class B" Liquor License application for Calaveras Fine Fusions LLC d/b/a Calaveras Fine Fusions, Rebekka Garcia, Agent, located at 528 W College Ave, contingent upon approval from the Health and Inspections departments.

Attachments: Calaveras Fine Fusions.pdf

This Report Action Item was approved.

21-0916

Temporary Premise Amendment application for DDCT, INC d/b/a Jim's Place, Jay Plamann, Agent, located at 223 E College Ave, August 5-8, 2021, contingent upon approval from all departments.

Attachments: Jim's Place S&L.pdf

Permission to use 219.pdf

This Report Action Item was approved.

21-0917

Temporary Premise Amendment application for Wooden Nickel Restaurant and Lounge Inc d/b/a Wooden Nickel Sports Bar & Grill, Anthony Mueller, Agent, located at 217 E College Ave, August 5-8, 2021, contingent upon approval from all departments.

Attachments: Wooden Nickel S&L.pdf

<u>21-0925</u>	Temporary Premise Amendment application for TNE, INC d/b/a Emmett's Bar & Grill, Sharon Reader, agent, located at 139 N Richmond St, on August 5-8, 2021, contingent upon approval from the Health department.
	Attachments: Emmett's Bar & Grill S&L.pdf
	This Report Action Item was approved.
<u>21-0927</u>	Class "B" Beer and "Class B" Liquor License Change of Agent application for Dong Po Restaurant in Appleton Inc d/b/a Dong Po Restaurant, Jian Chen, New Agent, located at 719 W College Ave.
	Attachments: Jian Chen S&L.pdf
	This Report Action Item was approved.
<u>21-0940</u>	Class "A" Beer and "Class A" Liquor License Change of Agent application for Wisconsin CVS Pharmacy, LLC d/b/a CVS Pharmacy #8525, Nicholas D Fahrner, New Agent, located at 700 W Wisconsin Ave.
	Attachments: Nicholas D Fahrner S&L.pdf
	This Report Action Item was approved.
<u>21-0957</u>	Temporary Premise Amendment application for Riverside Bar & Grill, Gregg Van Dinter, Agent, located at 906 S Olde Oneida St, on August 5-8, 2021, contingent upon approval from all departments.
	Attachments: Riverside Bar & Grill S&L.pdf
	This Report Action Item was approved.
21-0987	Temporary Premise Amendment application for Fox Cities Performing Arts Center, Pilar Martinez, Person in Charge, located at 400 W College Ave, on August 17, 2021, contingent upon approval from all departments.  Attachments: Fox Cities PAC S&L.pdf
	This Report Action Item was approved.
	This Report Action item was approved.
<u>21-0992</u>	Pet Store License application for Fish Cave LLC, Ton Vang, applicant, located at 2110 S Memorial Dr, contingent upon approval from all departments.
	Attachments: Fish Cave LLC S&L.pdf
	This Report Action Item was approved.

21-0993 Class "A" Beer License application for Oneida Mini Mart LLC d/b/a

Oneida BP, Prabhu Dhungana, Agent, located at 1306 S Oneida St,

contingent upon approval from all departments.

Attachments: Oneida Mini Mart LLC.pdf

This Report Action Item was approved.

21-0996 Temporary Premise Amendment application for Rookies Sports Bar &

Grill, Steve Carrow, Agent, located at 325 N Appleton St, August 5-8,

2021, contingent upon approval from all departments.

Attachments: Rookies Sports Bar & Grill.pdf

This Report Action Item was approved.

#### 3. MINUTES OF THE CITY PLAN COMMISSION

21-0764 Request to approve Comprehensive Plan 2010-2030 Future Land Use

Map Amendment #1-21 for the subject parcel generally located along North Alvin Street, south of West Evergreen Drive and north of Interstate 41 (Tax Id #31-6-4500-01), from future Public/Institutional land use designation to Commercial land use designation as shown on the

attached map and approve the attached Resolution

Attachments: StaffReport CommercialHorizonsNAlvinSt CompPlan+Rezoning For0

6-09-21.pdf

This Report Action Item was approved.

21-0766 Request to approve Rezoning #5-21 for the subject parcel generally

located along North Alvin Street, south of West Evergreen Drive and north of Interstate 41 (Tax Id #31-6-4500-01), including the adjacent one-half (1/2) right-of-way of North Alvin Street and Interstate 41, as shown on the attached maps, from P-I Public Institutional District and AG Agricultural

District to C-2 General Commercial District

Attachments: StaffReport CommercialHorizonsNAlvinSt CompPlan+Rezoning For0

6-09-21.pdf

Request to approve Special Use Permit #2-21 for a restaurant with alcohol sales and service located at 205 North Richmond Street (Tax Id #31-5-1184-00), as shown on the attached maps and per attached plan of operation, to run with the land subject to the conditions in the attached staff report and approve attached Resolution (2/3 vote of Common Council required for approval)

<u>Attachments:</u> <u>StaffReport JimmysChickenAndFish SUP For07-14-21.pdf</u>

EmailFromMegynBera 07-09-21.pdf

This Report Action Item was approved.

21-0955

Request to approve the M&J Weyenberg Properties, LLC Annexation consisting of approximately 1.696 acres generally located at the southeast corner of Ballard Road and Ridge Haven Lane, currently in the Town of Grand Chute, as shown on the attached maps, subject to the stipulation in the attached staff report

Attachments: StaffReport M&JWeyenbergProperties Annexation For07-14-21.pdf

DOA Annexation Review Letter 14409 7-14-21.pdf

This Report Action Item was approved.

**21-0956** 

Request to approve Certified Survey Map #10-21, which crosses a plat boundary, to combine two existing parcels, 6600 North Ballard Road (Tax Id #31-1-9203-09) and North Tiburon Lane (Tax Id #31-1-9203-10), into one new parcel as shown on the attached maps

Attachments: StaffReport 6600 N

Ballard CSMCrossingPlatBoundary For07-14-21.pdf

This Report Action Item was approved.

#### 4. MINUTES OF THE PARKS AND RECREATION COMMITTEE

#### 5. MINUTES OF THE FINANCE COMMITTEE

21-1025

Request to approve a resolution authorizing and providing for the sale and issuance of \$14,500,000 General Obligation Promissory Notes, Series 2021 and all related details

<u>Attachments:</u> Appleton 2021 G.O. Promissory Notes - Final Award Resolution.pdf

<u>21-1026</u>	Request to approve a resolution authorizing and providing for the sale and issuance of \$8,265,000 Water System Revenue Refunding Bonds, Series 2021 and all related details.						
	Attachments:	Appleton 2021 Water Revenue Refunding Bonds - Final Award Resolution.pdf					
	This Report Action Item was approved.						
<u>21-1027</u>	Request to approve a resolution authorizing and providing for the sale and issuance of \$8,845,000 Sewerage System Revenue Refunding Bonds, Series 2021 and all related details						
	Attachments:	Appleton 2021 Sewer Revenue Refunding Bonds - Final Award Resolution.pdf					
	This Report Action Item was approved.						
<u>20-0527</u>	Resolution #8-R-20 City of Appleton Brand Study						
	Attachments:	#8-R-20 Branding Resolution-format.pdf					
		Brand Study RFP Memo.pdf					
		CoA Brand Study RFP_DRAFT 020121.pdf					
	This Report Action Item was approved.						
<u>21-0943</u>	Request for Finance Director to sell \$14,500,000 of General Obligation Promissory Notes						
	This Report Action Item was approved.						
<u>21-0944</u>	Request for Finance Director to sell \$8,360,000 Water System Revenue Refunding Bonds						
	This Report Action Item was approved.						
<u>21-0945</u>	Request for Finance Director to sell \$9,040,000 Sewerage System Revenue Refunding Bonds						
	This Report Action Item was approved.						

21-0947 Request to approve the following 2021 Budget adjustment:

#### **General Fund**

Transfer Out - Risk Management Fund +\$1,300,000 Wage Reserve -\$1,300,000

#### **Risk Management Fund**

Transfer In - General Fund +\$1,300,000 Uninsured Claims - Workers Compensation +\$1,300,000

to transfer funds to Risk Management Fund required reserve and current year claims (2/3 vote of Council required)

<u>Attachments:</u> Finance Committee - Risk Reserve Fund Transfer 2021.pdf

Actuarial Report 2020 Final Risk Management.pdf

This Report Action Item was approved.

#### 6. MINUTES OF THE COMMUNITY AND ECONOMIC DEVELOPMENT COMMITTEE

21-0986 Request to amend the Development Agreement for the Zuelke Project

located at 103 W. College Avenue in Tax Increment Financing District No. 11 and approve the associated Houdini Plaza Lease Agreement

<u>Attachments:</u> Memo to CEDC 1st Amendment to Zuelke Project Dev

Agrmt 7-8-21.pdf

Zuelke - Fully Executed Dev Agrm.pdf

MemotoCouncil TaxReformBill 12-18-17.pdf

<u>First Amendment to Dev Agrm - Zuelke-City - FINAL.pdf</u> <u>Zuelke - Houdini Plaza Lease Agreement - FINAL .pdf</u>

TID No. 11 Project Plan Amendment FINAL.pdf

This Report Action Item was approved.

#### 7. MINUTES OF THE UTILITIES COMMITTEE

21-0936 Adopt Authorized Representative Resolution for the Environmental

Improvement Fund.

<u>Attachments:</u> <u>Environmental Grant Fund Resolution for PAV.pdf</u>

21-0937 Approve Department of Public Works Modified Operations Plan effective

April 1, 2022.

Attachments: Proposed Changes to DPW Operations.pdf

This Report Action Item was approved.

## 8. MINUTES OF THE HUMAN RESOURCES & INFORMATION TECHNOLOGY COMMITTEE

21-0959 Request to approve Public Works HVAC position overhire

Attachments: HVAC Inspector Over Hire.pdf

This Report Action Item was approved.

21-0960 Request to approve Worker's Compensation third party administrator

change

<u>Attachments:</u> WC TPA recommendation.pdf

This Report Action Item was approved.

21-0967 Request to approve changes to Health Department table of organization

<u>Attachments:</u> Health Department reorg.pdf

This Report Action Item was approved.

#### 9. MINUTES OF THE FOX CITIES TRANSIT COMMISSION

#### 10. MINUTES OF THE BOARD OF HEALTH

#### M. CONSOLIDATED ACTION ITEMS

21-1033 Consolidated Action Items: DPW Modified Operations Plan

Item #21-0972 Municipal Services Committee

Item #21-0937 Utilities Committee

Alderperson Fenton moved, seconded by Alderperson Meltzer, that the Consolidated Action Items be approved as amended in Utilities Committee.

Roll Call. Motion carried by the following vote:

Aye: 11 - Alderperson William Siebers, Alderperson Vered Meltzer, Alderperson Brad

Firkus, Alderperson Joe Martin, Alderperson Katie Van Zeeland,

Alderperson Denise Fenton, Alderperson Matthew Reed, Alderperson Alex Schultz, Alderperson Kristin Alfheim, Alderperson Sheri Hartzheim and

Alderperson Chad Doran

Nay: 1 - Alderperson Nate Wolff

Excused: 2 - Alderperson Maiyoua Thao and Alderperson Joe Prohaska

Absent: 1 - Alderperson Michael Smith

Abstained: 1 - Mayor Jake Woodford

#### N. ITEMS HELD

#### O. ORDINANCES

21-1001 Ordinances #37-21 to #41-21 (M&J Weyenberg Properties, LLC

Annexation)

<u>Attachments:</u> Ordinances going to Council 7-21-21.pdf

Alderperson Alfheim moved, seconded by Alderperson Hartzheim, that the Ordinances, with the exception of Ord. #40-21 (Rezoning #8-21 held) be approved. Roll Call. Motion carried by the following vote:

Aye: 12 - Alderperson William Siebers, Alderperson Vered Meltzer, Alderperson Brad

Firkus, Alderperson Joe Martin, Alderperson Katie Van Zeeland,

Alderperson Denise Fenton, Alderperson Matthew Reed, Alderperson Alex Schultz, Alderperson Kristin Alfheim, Alderperson Nate Wolff, Alderperson

Sheri Hartzheim and Alderperson Chad Doran

Excused: 2 - Alderperson Maiyoua Thao and Alderperson Joe Prohaska

Absent: 1 - Alderperson Michael Smith

Abstained: 1 - Mayor Jake Woodford

- P. LICENSE APPLICATIONS AND COMMUNICATIONS REFERRED TO COMMITTEES OF JURISDICTION
- Q. RESOLUTIONS SUBMITTED BY ALDERPERSONS REFERRED TO COMMITTEES OF JURISDICTION
- R. OTHER COUNCIL BUSINESS

<u>21-1032</u> Mayor's Response to Resolution #9-R-21, Transportation Utility Study

Attachments: #9-R-21 TU Resolution.pdf

Transportation Utility Study Resolution Response Memo.pdf

This item was referred to the Finance Committee due back on 7/26/2021.

#### S. ADJOURN

Alderperson Hartzheim moved, seconded by Alderperson Fenton, that the meeting be adjourned at 8:15 p.m. Roll Call. Motion carried by the following vote:

Aye: 12 - Alderperson William Siebers, Alderperson Vered Meltzer, Alderperson Brad Firkus, Alderperson Joe Martin, Alderperson Katie Van Zeeland, Alderperson Denise Fenton, Alderperson Matthew Reed, Alderperson Alex Schultz, Alderperson Kristin Alfheim, Alderperson Nate Wolff, Alderperson Sheri Hartzheim and Alderperson Chad Doran

**Absent:** 3 - Alderperson Maiyoua Thao, Alderperson Michael Smith and Alderperson Joe Prohaska

Abstained: 1 - Mayor Jake Woodford

Kami Lynch, City Clerk

#### CITY OF APPLETON

#### NOTICE OF PUBLIC HEARING

#### PROPOSED COMPREHENSIVE PLAN FUTURE LAND USE MAP AMENDMENT

NOTICE IS HEREBY GIVEN of a Public Hearing to be held before the Appleton Common Council on Wednesday, August 4, 2021, at 7:00 P.M. in Council Chambers, 6th Floor, City Hall, 100 North Appleton Street, or as soon thereafter as can be heard, for the purpose of considering a Comprehensive Plan Future Land Use Map Amendment request.

Pursuant to Chapter 12: Implementation of the City of Appleton Comprehensive Plan 2010-2030, to consider a request by the owner/applicant Core LLC for a parcel located at 719 West Packard Street (Tax Id #31-5-1232-00) to amend the Comprehensive Plan Future Land Use Map from future One and Two Family Residential land use to Mixed Use land use.

A copy of the proposed amendment to the Comprehensive Plan Future Land Use Map is available in the Appleton Community and Economic Development Department or the Office of the City Clerk from 8:00 a.m. until 4:30 p.m., Monday through Friday.

All persons interested are invited to express your views or concerns regarding the above-described request. The Common Council meeting is open to the public. Feedback can also be shared with Common Council members via written letter, email, or phone call. Alternatively, you can also contact the Mayor's Office at <a href="mayor@appleton.org">mayor@appleton.org</a> and your comments will be forwarded to the Common Council.

Any questions regarding this matter should be directed to David Kress, Principal Planner, in the Community and Economic Development Department at 920-832-6428 or by email at <a href="mailto:david.kress@appleton.org">david.kress@appleton.org</a>.

KAMI LYNCH CITY CLERK

Reasonable accommodations for persons with disabilities will be made upon request and if feasible.

RUN: June 29, 2021

#### NOTICE OF PUBLIC HEARING

**#7-21** 

#### **RE: Proposed Zone Change**

A public hearing will be held in the Council Chambers, City Hall, Appleton, Wisconsin, on August 4, 2021, at 7:00 P.M., or as soon thereafter as can be heard, to consider the following proposed zone change:

**Rezoning #7-21:** A rezoning request has been initiated by the owner/applicant, Core LLC, in the matter of amending Chapter Twenty-three (Zoning Ordinance) of the Municipal Code of the City of Appleton for the following described real estate. The owner requests to rezone:

Parcels located on West Packard Street, North Richmond Street, and West Harris Street (Tax Id #31-5-1232-00, #31-5-1234-00, #31-5-1236-00, and #31-5-1238-00), including the adjacent one-half (1/2) right-of-way of West Packard Street, North Richmond Street (aka S.T.H. 47), and West Harris Street, from C-2 General Commercial District, R-2 Two-Family District, and R-1C Central City Residential District to C-1 Neighborhood Mixed Use District.

**Legal Description**: PARCELS: 31-5-1232-00, 31-5-1234-00, 31-5-1236-00, and 31-5-1238-00

All of Lots 1, 2, 3, 4 and 5 and the East 45.5 feet of Lot 6, Block 37, Fifth Ward Plat, City of Appleton, Outagamie County, Wisconsin. Including the adjacent one-half (1/2) right-of-way of West Packard Street, North Richmond Street (aka S.T.H. 47), and West Harris Street.

July 8, 2021

RUN: July 13, 2021 **KAMI LYNCH**July 20, 2021 **City Clerk** 

## CITY OF APPLETON SIDEWALK MAINTENANCE POLICY

#### INTRODUCTION AND PURPOSE

The Department of Public Works ("Department") is charged with maintenance of maintains the existing sidewalk network within city street right-of-way. This charge is met through the "Green Dot" Program, Street Reconstruction Programs and general notification of damaged sidewalk. This policy is intended to serve as a guide to assist the Department as it evaluates where and how to allocate available resources and budgeted funds to maintain the sidewalk network.

#### INSPECTION CYCLE

The "Green Dot" Program is intended to provide for the periodic inspection of the City's sidewalk network. Areas within the network will be inspected on a rotating basis, with the area size and frequency of inspection being determined by the Department of Public Works based upon available budgeted funds and similar resources. This periodic inspection will help to determine whether any portion of the sidewalk in the area should be considered in need of repair or replacement.

The downtown core area as designated on Exhibit "A" will be inspected annually.

Citizens Members of the public are encouraged to report conditions that may qualify for repair or replacement to the Department of Public Works.

#### REPAIR / REPLACEMENT CRITERIA

In order to sustain the safety of sidewalks in the City and avoid the development of unsafe conditions, sidewalks Sidewalks that meet any of the following criteria during an inspection will may be subject to prioritized repair or replacement at the discretion of the Department based upon available resources:

- 1. 3/4" vertical differential between or within sidewalk sections
- 2. crack width of ½" between or within sidewalk sections
- 3. broken corners greater than 3 inches in any direction

#### RESPONSE TIME

All reports of damaged sidewalks received by the Department-general notification of damaged sidewalk will be inspected and repaired, if necessary, within a reasonable amount of time based upon available resources, the location, amount of pedestrian traffic, overall condition of the sidewalks in the area, cost versus effect, public feedback, and at the discretion of the Department Director or designee.

#### ASSESSMENTS REPLACEMENT COST

Sidewalks meeting the replacement criteria above will-can be replaced at City cost. Sidewalk sections which are out of conformance with design grade to a degree that water ponds, shall-can be replaced at City cost when part of a Total Street Reconstruction Program. Alternatively, property owners may elect to replace sections of sidewalk which are out of conformance with design grades to a degree that water ponds, at their sole discretion and expense and with an approved City permit.

#### DEPARTMENT OF PUBLIC WORKS

100 North Appleton Street Appleton, WI 54911 Phone (920) 832-6474 Fax (920) 832-6489

TO:

**Municipal Services Committee** 

FROM:

Kurt W. Craanen, Inspections Supervisor Wll

Paula Vandehey, Director of Public Works PW

SUBJECT:

Update to Section 4-141 of the Municipal Code

DATE:

June 21, 2021

In order to maintain the residential character of the City's neighborhoods, staff recommends the prohibition of pole buildings and metal shipping containers for use as storage sheds. These types of storage buildings are becoming an inexpensive alternative to traditional storage shed construction. Staff believes allowing these types of buildings will have a negative impact on the City's neighborhoods.

#### Sec. 4-141. Garages and accessory buildings.

- (a) *Unattached.* Unattached one- or 2-family accessory buildings shall be constructed on concrete slabs and shall conform to UDC and American Concrete Institute (ACI) standards. No concrete slab shall be required for accessory buildings where the structure does not exceed one hundred (100) square feet in area and the building is securely anchored. Accessory buildings less than fifty (50) square feet are exempt from permits, however must comply with all zoning ordinance standards. Unattached accessory buildings shall maintain a fire separation distance that meets UDC standards. All one- or 2-family unattached buildings with overhead doors shall have at least one exit door that is a minimum of 32" in width. The overhead door shall not e used as an exit door. Accessory buildings that are 150 square feet or larger are considered a garage for the purposes of this section.
- (b) Wall brace plans. Wall brace plans are required for accessory buildings greater in width or length than twelve (12) feet. Wall brace plans must meet UDC standards. Exterior walls and roofs shall meet UDC standards for design, structural requirements and covering. Stairs or stairways, handrails, guardrails or elevated areas inside and outside of the accessory building shall meet UDC standards.
- (c) Attached. Attached garages, carports and shelters that are connected to a residence shall have footings and foundations to the established frost line. Attached garages with exterior siding shall be framed to meet all general requirements. Floor drains in garages shall not connect to the foundation drain tile or a clear water sump. Attached carports and unheated shelters that are designed to compensate for movement or flexing and meet all other general requirements may be erected or installed on concrete slabs without frost walls and footings, provided that detailed drawings of design and method of construction are submitted with the permit application.
- (d) *Construction time frame.* Unattached garages or accessory buildings must be completed within one (1) year from the date that the building permit is issued. Failure to complete the construction of garages and accessory buildings will require a new permit. The permit fee for additional permits will be double the original permit fee.
- (e) Garage door required. All attached and detached garages, excluding carports, must have an operating garage door.
- (f) Prohibited Accessory Buildings. Pole buildings and metal shipping containers are prohibited in residential zoning districts.

The Department of Public Works recommends approval of the changes to Section 4-141 of the Municipal Code of the City of Appleton.

cc: Nicholas VandeCastle

#### DEPARTMENT OF PUBLIC WORKS

100 North Appleton Street Appleton, WI 54911 Phone (920) 832-6474 Fax (920) 832-6489

TO:

Municipal Services Committee

FROM:

Kurt W. Craanen, Inspections Supervisor

Paula Vandehey, Director of Public Works

SUBJECT:

Update to Section 4-141 of the Municipal Code

DATE:

July 26, 2021

In order to maintain the residential character of the City's neighborhoods, staff recommends the prohibition of pole buildings and metal shipping containers for use as storage sheds. These types of storage buildings are becoming an inexpensive alternative to traditional storage shed construction. Staff believes allowing these types of buildings will have a negative impact on the City's neighborhoods.

#### Sec. 4-141. Garages and accessory buildings.

- (a) Unattached. Unattached one- or 2-family accessory buildings shall be constructed on concrete slabs and shall conform to UDC and American Concrete Institute (ACI) standards. No concrete slab shall be required for accessory buildings where the structure does not exceed one hundred (100) square feet in area and the building is securely anchored. Accessory buildings less than fifty (50) square feet are exempt from permits, however must comply with all zoning ordinance standards. Unattached accessory buildings shall maintain a fire separation distance that meets UDC standards. All one- or 2-family unattached buildings with overhead doors shall have at least one exit door that is a minimum of 32" in width. The overhead door shall not e used as an exit door. Accessory buildings that are 150 square feet or larger are considered a garage for the purposes of this section.
- (b) Wall brace plans. Wall brace plans are required for accessory buildings greater in width or length than twelve (12) feet. Wall brace plans must meet UDC standards. Exterior walls and roofs shall meet UDC standards for design, structural requirements and covering. Stairs or stairways, handrails, guardrails or elevated areas inside and outside of the accessory building shall meet UDC standards.
- (c) Attached. Attached garages, carports and shelters that are connected to a residence shall have footings and foundations to the established frost line. Attached garages with exterior siding shall be framed to meet all general requirements. Floor drains in garages shall not connect to the foundation drain tile or a clear water sump. Attached carports and unheated shelters that are designed to compensate for movement or flexing and meet all other general requirements may be erected or installed on concrete slabs without frost walls and footings, provided that detailed drawings of design and method of construction are submitted with the permit application.
- (d) Construction time frame. Unattached garages or accessory buildings must be completed within one (1) year from the date that the building permit is issued. Failure to complete the construction of garages and accessory buildings will require a new permit. The permit fee for additional permits will be double the original permit fee.
- (e) Garage door required. All attached and detached garages, excluding carports, must have an operating garage door.

#### (f) Prohibited Accessory Buildings.

- (1) Metal Shipping Containers are prohibited in residential zoning, except as permitted in Section 23-54(i)(3) Temporary Uses and Structures.
- (2) Pole Buildings greater than 200 sq. ft. are prohibited in residential zoning.

The Department of Public Works recommends approval of the changes to Section 4-141 of the Municipal Code of the City of Appleton.

cc: Nicholas VandeCastle

#### DEPARTMENT OF PUBLIC WORKS

100 North Appleton Street Appleton, WI 54911 Phone (920) 832-6474 Fax (920) 832-6489

TO:

Municipal Services Committee

FROM:

Kurt W. Craanen, Inspections Supervisor QUI Paula Vandehey, Director of Public Works PW

SUBJECT:

Update to Section 4-392 of the Municipal Code

DATE:

June 21, 2021

Staff recommends the following changes to Section 4-392 of the Municipal Code related to electrical work. In 2018, changes were made to this section to prohibit homeowners from doing their owner service changes in their homes. The proposed changes below further clarifies what is required in order to install a new service, as well as solar installations, by a home owner in their own home.

#### Sec. 4-392. Exemptions.

As allowed under Wis. Stats. §101.862(4)(a), a residential property owner may perform electrical work in his own dwelling which he owns and occupies without a license, with the exception of installing or replacing of service equipment, as long as the work is being conducted in a single-family dwelling. In the case of installing or replacing service equipment in a single-family dwelling, solar photovoltaic installations or electrical work performed on a residential property which is not a single-family owner occupied dwelling, the electrical work will need to shall be performed by a licensed electrical contractor, meeting all the requirements of SPS 305.41 as amended from time to time. The owner of the property must procure a permit prior to starting any electrical work. The property owner may not procure a permit on behalf of an electrical contractor or another individual.

The Department of Public Works recommends approval of the changes to Section 4-392 of the Municipal Code of the City of Appleton.

cc: Nicholas VandeCastle




### PERMIT TO OCCUPY THE PUBLIC RIGHT-OF-WAY

Permit #:	
Effective Date:	
Expiration Date:	
Fee:	\$40.00
Paid (yes or no):	add to excavation permit

Rev. 04-10-15							
Applicant Information	<u> </u>						
Name (print): GARY LAABS Cor			npany: ATT UT#A020xyw				
Address: 221 W WASHINGTON ST Te			lephone: 920-735-3063 FAX:				
APPLETO	ON WI 54911		mail: GL1784@ATT	T.COM			
Applicant Signature:	GARY LAABS	Digitally signed by GAR Date: 2021.06.11 10:45	Y LAABS :23 -05'00'	Date: 6/11/2021			
Occupancy Information	<u>on</u>						
General Description: PLACE NEW FIBER CABINET ON COMMERCIAL FOR THE PURPOSE OF FEEDING THE							
DETAILED AREA PROVIDED WITH FIBER SERVICES							
Street Address.	KERNAN AVE			Tax Key No.:			
Street: KERNAN		From: CALUMET		To: COOLIDGE AVE			
Multiple Streets:							
(Department use only)							
Occupancy Type	_9	Sub-Type	<del></del>	ocation			
Permanent (\$40)		Sandwich Board		Sidewalk			
Temporary - max. 35 da	iys (\$40)	Tables / Chairs		Terrace			
Amenity/Annual (\$40)		Dumpster		Roadway			
Blanket/Annual (\$250)		POD / Container					
Block Party (\$15)		Obstruction / Other					
Additional Requirements  Plan/Sketch  Certificate of Insurance  Bond  Other:							
Traffic Control Requir	rements N/A	Δ	Contact Traffic D	ivision (832-2379) 1 business day prior to a	nv		
	sed Traffic Control:		lane closure, or 2 business days prior to a full road closure.				
	City Manual Page(	(e)	Additional Requirements:				
	State Manual Page(		Additional Requi	rements.			
	Other (attach plan)	.3/					
Approved by:	Date:						
This permit approval is subject to	the following conditions:						
1. Permittee is responsible to obtain any further permits that may be required as part of this occupancy. 2. Permittee shall adhere to any plan(s) that were submitted to the City of Appleton as part of this application. 3. This permit is subject to IMMEDIATE REVOCATION and/or issuance of a MUNCIPAL CITATION if conditions of the permit are not met. 4. This permit is subject to IMMEDIATE REVOCATION if unfavorable traffic conditions develop during the period the occupancy is permitted. 5. 6.							
				erein. The applicant, in exchange for receiving this			
permit, warranties that all street occupancies will be performed in conformity to City ordinances, standards and policies, be properly barricaded and lighted, and be performed in a safe manner. By applying for and accepting this permit, the applicant assumes full liability and/or any costs incurred by the City for corrective work required to bring the subject area into compliance with said ordinances, standards, policies and permit conditions. No occupancy shall occur prior to approval of this permit by the Department of Public Works.							
The Grantee shall guarantee at their expense, the repair or replacement of pavement, sidewalk and any other facilities within the public right-of-way damaged or destroyed by the Grantee or any sub-contractor working for them. The Grantee shall assume complete and full liability and responsibility, in accordance with existing ordinances and policies, in the event of injury or damage to persons or property resulting from their facilities within the public right-of-way.							
APPROVED BY:				DATE:			

(Department of Public Works)








#### PERMIT TO OCCUPY THE **PUBLIC RIGHT-OF-WAY**

Permit #:	
Effective Date:	
Expiration Date:	
Fee:	\$40.00
Paid (ves or no):	add to excavation permit

Rev. 04-10-15	_			21-0517-P\
Applicant Informati	ion			
Name (print): GARY I	LAABS	Comp	any: ATT UT#A01YE	EM3
Address: 221 W	WASHINGTON ST	Teleph	one: 920-735-3063	FAX:
APPLE	TON WI 54911		mail: GL1784@ATT.0	СОМ
Applicant Signature:	GARY LAABS	Digitally signed by GAR Date: 2021.06.11 10:45	Y LAABS :23 -05'00' D	Pate: 6/11/2021
Occupancy Informa	ation			
The second secon	A THE STATES AND A SECURE OF THE SECURITY OF T	ABINET ON COMMERC	IAL FOR THE PURI	POSE OF FEEDING THE
	ETAILED AREA PRO	VIDED WITH FIBER SE	RVICES	=
Street Address: 14	107 W KAMPS AVE			Tax Key No.:
- or-	Service and the service and th			
Street; KAMPS		From: DEAD END		To: N DOUGLAS ST
Multiple Streets:				
(Department use only)	Total Care Sales (1)			
Occupancy Type		Sub-Type	100	cation
Permanent (\$40)		Sandwich Board	-	Sidewalk
Temporary - max. 35		Tables / Chairs		Terrace
Amenity/Annual (\$40		Dumpster		Roadway
Blanket/Annual (\$250	))	POD / Container		
Block Party (\$15)		Obstruction / Other		
Additional Requiren Plan/Sketch Other:		Certificate of Insurance	5	Bond
Traffic Control Requ	uirements N/	'A	Contact Traffic Divi	ision (832-2379) 1 business day prior to any
	oposed Traffic Control:	THE STATE OF		pusiness days prior to a full road closure.
Arterial/CBD	City Manual Page	a(s)	Additional Requirer	
Collector	State Manual Page	2(s)		
Local	Other (attach plan)			
Approved by:	Date:			
<ol> <li>Permittee shall adhere to</li> <li>This permit is subject to</li> </ol>	to obtain any further permits o any plan(s) that were submi IMMEDIATE REVOCATION ar	that may be required as part of that may be required as part of anitted to the City of Appleton as nd/or issuance of a MUNCIPAL funfavorable traffic conditions of	part of this application. CITATION if conditions of	
permit, warranties that all street o manner. By applying for and acc compliance with said ordinances, The Grantee shall guarantee at the	occupancies will be performed in a cepting this permit, the applicant a s, standards, policies and permit of their expense, the repair or replace	conformity to City ordinances, stand assumes full liability and/or any cost conditions. No occupancy shall occu- tement of pavement, sidewalk and a	dards and policies, be properly ts incurred by the City for corre ur prior to approval of this perm any other facilities within the pu	ein. The applicant, in exchange for receiving this  r barricaded and lighted, and be performed in a safe  ective work required to bring the subject area into  it by the Department of Public Works.  Iblic right-of-way damaged or destroyed by the Grantee or  sting ordinances and policies, in the event of injury or
	esulting from their facilities within		isibliny, in accordance that one	Stilly Olumanices and policies, in the event of injury of
APPROVED BY:				DATE:
	(Departme	ent of Public Works)		







APPROVED BY:

# PERMIT TO OCCUPY THE PUBLIC RIGHT-OF-WAY

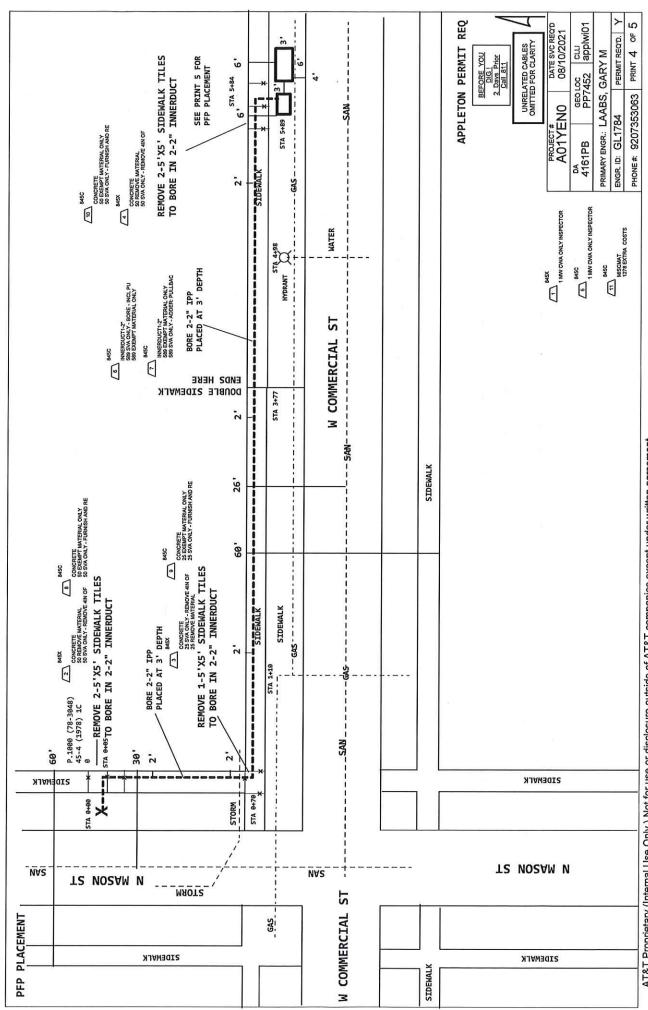
Permit #:	
Effective Date:	
Expiration Date:	
Fee:	\$40.00
Paid (ves or no):	add to excavation permit

Paid (yes or no): 44 Applicant Information Name (print): GARY LAABS Company: ATT UT#A01YEN0 Address: 221 W WASHINGTON ST Telephone: 920-735-3063 FAX: **APPLETON WI 54911** e-mail: GL1784@ATT.COM Digitally signed by GARY LAABS Date: 2021.06.11 10:45:23 -05'00' **GARY LAABS** Date: 6/11/2021 Applicant Signature: Occupancy Information PLACE NEW FIBER CABINET ON COMMERCIAL FOR THE PURPOSE OF FEEDING THE General Description: DETAILED AREA PROVIDED WITH FIBER SERVICES 1130 W COMMERCIAL ST Street Address: Tax Key No .: \_\_ - or-Street: COMMERICAL From: MASON To: SUMMIT Multiple Streets: (Department use only) Occupancy Type Sub-Type ocation Permanent (\$40) Sandwich Board Sidewalk Temporary - max. 35 days (\$40) Tables / Chairs Terrace Amenity/Annual (\$40) Dumpster Roadway Blanket/Annual (\$250) POD / Container Block Party (\$15) Obstruction / Other <u>Additional Requirements</u> Certificate of Insurance Bond Plan/Sketch Other: Traffic Control Requirements N/A Contact Traffic Division (832-2379) 1 business day prior to any Type of Street: Proposed Traffic Control: lane closure, or 2 business days prior to a full road closure. Arterial/CBD City Manual Additional Requirements: Page(s) Collector State Manual Page(s) Local Other (attach plan) Approved by: Date: This permit approval is subject to the following conditions: 1. Permittee is responsible to obtain any further permits that may be required as part of this occupancy. 2. Permittee shall adhere to any plan(s) that were submitted to the City of Appleton as part of this application. 3. This permit is subject to IMMEDIATE REVOCATION and/or issuance of a MUNCIPAL CITATION if conditions of the permit are not met. 4. This permit is subject to IMMEDIATE REVOCATION if unfavorable traffic conditions develop during the period the occupancy is permitted. 5. This permit is issued to the applicant upon payment of the permit fee and is expressly limited to the location and type described herein. The applicant, in exchange for receiving this permit, warranties that all street occupancies will be performed in conformity to City ordinances, standards and policies, be properly barricaded and lighted, and be performed in a safe manner. By applying for and accepting this permit, the applicant assumes full liability and/or any costs incurred by the City for corrective work required to bring the subject area into compliance with said ordinances, standards, policies and permit conditions. No occupancy shall occur prior to approval of this permit by the Department of Public Works The Grantee shall guarantee at their expense, the repair or replacement of pavement, sidewalk and any other facilities within the public right-of-way damaged or destroyed by the Grantee or any sub-contractor working for them. The Grantee shall assume complete and full liability and responsibility, in accordance with existing ordinances and policies, in the event of injury or damage to persons or property resulting from their facilities within the public right-of-way.

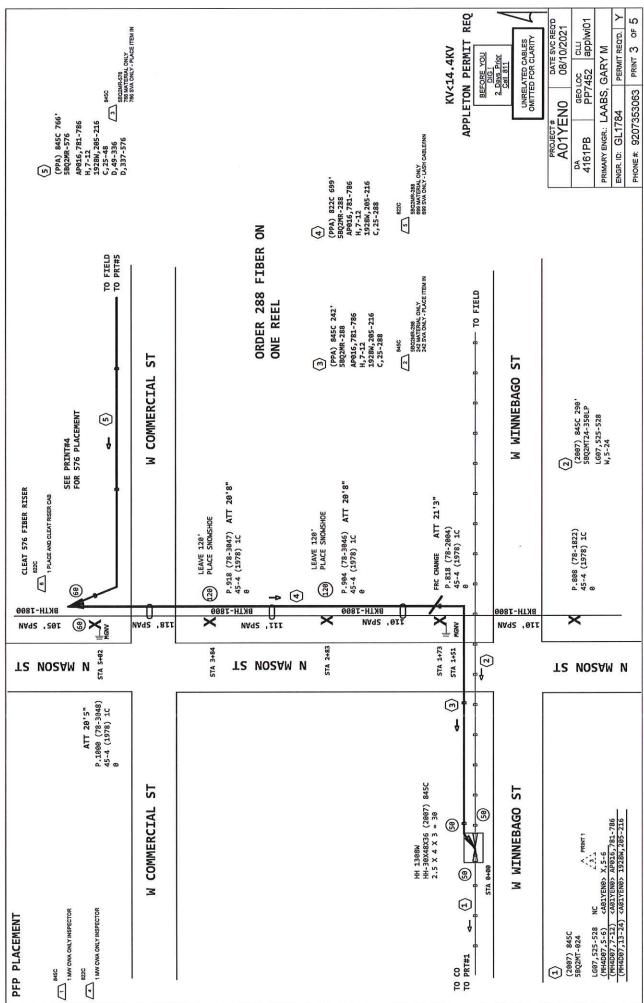
(Department of Public Works)

DATE:


	£.		



AT&T Proprietary (Internal Use Only.) Not for use or disclosure outside of AT&T companies except under written agreement.



AT&T Proprietary (Internal Use Only.) Not for use or disclosure outside of AT&T companies except under written agreement.





# PERMIT TO OCCUPY THE PUBLIC RIGHT-OF-WAY

Permit #:	-	-	
Effective Date:	140 1000		
Expiration Date:			
Fee:			
Paid (yes or no):			

Rev. 04-10-15	raid (yes of flo).
Applicant Information	
Name (print): Deni Kuchler	Company: First English Lutheran Church/Ruby's Pantry
Address: 326 E. North Street	Telephone: 920-733-2303 FAX:
Appleton,(WI 54911	e-mail: dkuchler@felc.com
Applicant Signature:	Date: 07.12.2021
Occupancy Information  General Description: Ruby's Pantry Monthly Food Distr	ribution. Requesting street colsure from 2pm to 7pm the first Tuesday of each month
ts and the second secon	closure just in front of FELC church office. See attached map for details
Street Address:	Tax Key No.:
- or- Street: Ida Street Fro	om: E. North Street To: 527 N. Ida Street
Multiple Streets:	
(Department use only)	
Occupancy Type         Sub           Permanent (\$40)         \$           Temporary - max. 35 days (\$40)         \$           Amenity/Annual (\$40)         \$           Blanket/Annual (\$250)         \$	D-Type Sandwich Board Sidewalk Tables / Chairs Dumpster POD / Container Obstruction / Other
Additional Requirements  Plan/Sketch  Other:	Certificate of Insurance Bond
Traffic Control Requirements       □ N/A         Type of Street:       Proposed Traffic Control:         □ Arterial/CBD       □ City Manual Page(s)	[ Contact Traffic Division (832-2379) 1 business day prior to any lane closure, or 2 business days prior to a full road closure.  Additional Requirements:
Collector State Manual Page(s)  Collector Other (attach plan)  Approved by: Date:	
This permit approval is subject to the following conditions:  1. Permittee is responsible to obtain any further permits that 2. Permittee shall adhere to any plan(s) that were submitted 3. This permit is subject to IMMEDIATE REVOCATION and/or 4. This permit is subject to IMMEDIATE REVOCATION if unfared. 5. 6.  This permit is issued to the applicant upon payment of the permit fee any permit, warranties that all street occupancies will be performed in conformanner. By applying for and accepting this permit, the applicant assum compliance with said ordinances, standards, policies and permit conditions.	to the City of Appleton as part of this application.  r issuance of a MUNCIPAL CITATION if conditions of the permit are not met.  avorable traffic conditions develop during the period the occupancy is permitted.  Indicate the conditions develop during the period the occupancy is permitted.  Indicate the conditions develop during the period the occupancy is permitted.  Indicate the conditions develop during the period the occupancy is permitted.  Indicate the conditions develop during the period the occupancy is permitted.  Indicate the conditions develop during the period the occupancy is permitted.  Indicate the conditions develop during the permitted to bring the subject area into cons. No occupancy shall occur prior to approval of this permit by the Department of Public Works.  Into f pavement, sidewalk and any other facilities within the public right-of-way damaged or destroyed by the Grantee or lete and full liability and responsibility, in accordance with existing ordinances and policies, in the event of injury or
	용명하다고 살았는 것이는 가게 말했다며 나쁜 사는 이번에 모든데
APPROVED BY: (Department of	Public Works)



TO:	Paula Vandehey	FROM:	Deni Kuchler	
FAX:	(920) 832-6489	FAX:	Sender fax	
PHONE:	(920) 832-6474	PHONE:	920-733-2303	
SUBJECT:	Permit to Occupy Application	DATE:	07.12.2021	

COMMENTS: Ruby's Pantry newest pop-up site will be hosted at First English Lutheran, 326 E North St, Appleton, WI 54911.

The Appleton distributions occur every first Tuesday of the month with the first distribution scheduled for Tuesday, August 3rd.

I met with Officer Mark Moderson to walk our site today and review the traffic flow. He suggested I apply for a Street Occupancy permit as we would like to request that Ida Street be closed from the corner of Ida and E. North Street to 527 N. Ida Street. Essentially the street that runs between the church building and the church parking lot. We'd request the closure to be in effect from 2pm to 7pm. Residents of N. Ida Street will still have access to their homes and driveways via Pacific Street.

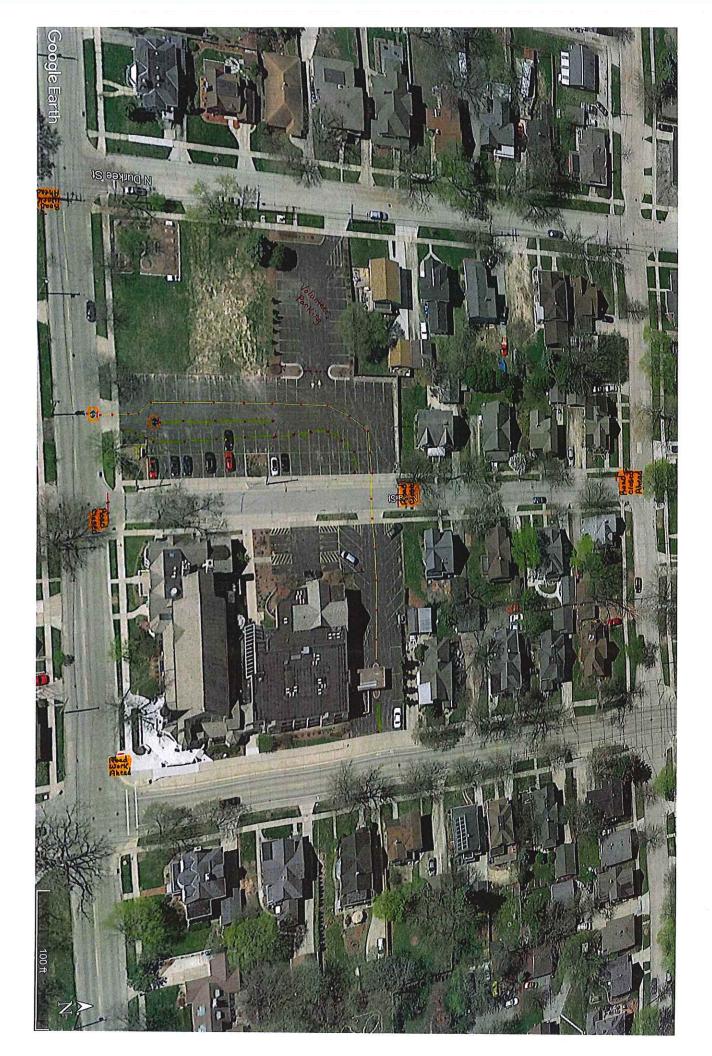
Attached is the application as well as a map outlining the traffic flow for the events. Please advise as to the cost of the permit – as I'm not sure how this would be classified in terms of an "Occupancy Type" since it's only a few hours each month.

Ruby's Pantry is a food distribution service that is for ANYONE who eats.

Ruby's Pantry gathers various food shortages, surpluses and bumper crops into generous food bundles for a low \$20 contribution.

Additional information can be found at https://www.rubyspantry.org/location/149

Please direct all questions to Deni Kuchler at 920-733-2303 or 920-358-0554, dkuchler@felc.com



#### **OUTAGAMIE COUNTY HIGHWAY DEPARTMENT**

#### **COUNTY / MUNICIPAL AGREEMENT**

CTH OO - Traffic Signals at Roemer Rd, Ballard Rd, & Oneida St. Intersections Outagamie County Project No. 581800 / 581900 / 582000 PROJECT: CTH OO Intersection Imprvmts
HIGHWAY: CTH "OO" / Northland Avenue
LIMITS: Oneida Street to Roemer Rd.
MUNICIPALITY: City of Appleton
MUNICIPALITY: Township of Grand Chute

The signatory municipalities **City of Appleton** and **Town of Grand Chute**, hereinafter called the Municipalities, through its undersigned duly authorized officers or officials, hereby requests the County of Outagamie, through its Highway Department, hereinafter called the County, to initiate and effect the highway or street improvement hereinafter described.

#### PROJECT DESCRIPTION:

Agreement is for engineering, right-of-way (*if needed*), and construction of various intersection improvements along the CTH "OO"/ Northland Avenue corridor. The intersections listed above are scheduled to undergo construction in order to provide traffic signal and associated geometric improvements to improve safety and accommodate future traffic volumes. Outagamie County, the City of Appleton, and Town of Grand Chute will share the design, construction and oversight costs as follows:

- 1a.) General assumption that one (1) approach leg of the Oneida Street intersection is under Town of Grand Chute jurisdiction; one (1) approach leg of the Oneida Street intersection is under City of Appleton jurisdiction; and two (2) approach legs of the Oneida Street intersection is under Outagamie County jurisdiction (County project 581900).
- 1b.) General assumption that one (1) approach leg of the CTH E / Ballard Road intersection is under City of Appleton jurisdiction; and three (3) approach legs of the CTH E / Ballard Road intersection is under Outagamie County jurisdiction (County project 581800).
- 1c.) General assumption that two (2) approach legs of the Roemer Road intersection is under City of Appleton jurisdiction; and two (2) approach legs of the Roemer Road intersection is under Outagamie County jurisdiction (County project 582000).
- 2.) Share costs of participating intersection improvement including engineering design & fees based on proportion of maintaining jurisdiction of each intersection leg;
- 3.) Share of all other project elements such as Storm Sewers, Sanitary Sewers/Water Mains, Lighting, Traffic Signals, Signing, Landscaping, Pavement Markings, and Bike/Pedestrian facilities in accordance with Outagamie County Administrative Rule AR 10-02.

The following table is similar to the original project agreement, dated 4/30/2020, but has been updated as shown below to further define and clarify specific funding amounts based on each respective project and location. The terms and conditions of the original agreement still apply, unless otherwise identified below as \*\*REVISED\*\*.

		COST ESTIMA	ATE AND PAR				
			***** EST	IMATED COSTS **	****		
PHASE	Total Estimated Cost	Outagamie County	%	City of Appleton	%	Town of Grand Chute	%
ENGINEERING:							
Design - CTH OO & Oneida	\$20,000	\$10,000	50%	\$5,000	25%	\$5,000	25%
Design - CTH OO & Ballard	\$20,000	\$15,000	75%	\$5,000	25%	\$0	0%
Design - CTH OO & Roemer	\$20,000	\$10,000	50%	\$10,000	50%	\$0	0%
TOTAL ENGINEERING	\$60,000	\$35,000		\$20,000		\$5,000	
RIGHT OF WAY:	\$0	\$0	100%	\$0	0%	\$0	0%
CONSTRUCTION: CTH OO	& ONEIDA ST. IN	TERSECTION					
Participating Items	\$100,000	\$50,000	50%	\$25,000	25%	\$25,000	25%
C. Appleton Non-Part.	\$100,000	\$0	0%	\$1	100%	\$0	0%
T. Grand Chute Non-Part.	\$1	\$0	0%	\$0	0%	\$1	100%
Storm Sewer	\$20,000	\$10,000	50%	\$5,000	25%	\$5,000	25%
Traffic Signals	\$170,000	\$85,000	50%	\$42,500	25%	\$42,500	25%
Signing & Pav't Marking*	\$15,000	\$7,500	50%	\$3,750	25%	\$3,750	25%
Intersection Lighting	\$25,000	\$12,500	50%	\$6,250	25%	\$6,250	25%
* Signing and pavement m		A CONTRACT OF STATE O	- 2				
Construction Oversight	\$15,000	\$7,500	50%	\$3,750	25%	\$3,750	25%
			50,0		2070		2570
ONEIDA ST. TOTALS	\$345,002	\$172,500		\$86,251		\$86,251	
CONSTRUCTION: CTH OO	& BALLARD RD. I	NTERSECTION					
Participating Items	\$265,000	\$198,750	75%	\$66,250	25%	\$0	0%
C. Appleton Non-Part.#	\$20,000	\$0	0%	\$20,000	100%	\$0	0%
# Assumed pavement re		ear hox culvert					
Storm Sewer	\$40,000	\$30,000	75%	\$10,000	25%	\$0	0%
Traffic Signals	\$225,000	\$168,750	75%	\$56,250	25%	\$0	0%
Signing & Pav't Marking*	\$20,000	\$15,000	75%	\$5,000	25%	\$0	0%
Intersection Lighting	\$35,000	\$26,250	75%	\$8,750	25%	\$0	0%
* Signing and pavement m	C-000000000000000000000000000000000000	1860,000,000,000,000	tive parking sh	NAMES AND ADDRESS OF THE PARTY	inicipality (No		
Construction Oversight	\$20,000	\$15,000	75%	\$5,000	25%	\$0	0%
BALLARD RD. TOTALS	\$625,000	\$453,750		\$171,250		\$0	
CONSTRUCTION: CTH OO	   & ROEMER RD. II	NTERSECTION					
Participating Items	\$200,000	\$100,000	50%	\$100,000	50%	\$0	0%
C. Appleton Non-Part.	\$1	\$0	0%	\$1	100%	\$0	0%
Storm Sewer	\$20,000	\$10,000	50%	\$10,000	50%	\$0	0%
Traffic Signals	\$140,000	\$70,000	50%	\$70,000	50%	\$0	0%
Signing & Pav't Marking*	\$15,000	\$7,500	50%	\$7,500	50%	\$0	0%
Intersection Lighting	\$30,000	\$15,000	50%	\$15,000	50%	\$0	0%
Roemer Lighting	\$25,000	\$0	0%	\$25,000	100%	\$0	0%
* Signing and pavement m	arking costs related	l to parking or restric	tive parking sh	all be the cost of M	ınicipality (No	n-Participating)	
Construction Oversight	\$15,000	\$7,500	50%	\$7,500	50%	\$0	0%
ROEMER RD. TOTALS	\$445,001	\$210,000		\$235,001		\$0	
TOTAL CONSTRUCTION	\$1,415,003	\$836,250		\$492,502		\$86,251	
TOTAL PROJECT COST	\$1,475,003	\$871,250	+ +	\$512,502	+ 1	\$91,251	

This request for the programming, engineering design and construction of an urban highway improvment is subject to the terms and conditions that follow and is made by the undersigned under proper authority to make such requests for the designated Municipality and upon acceptance by the Highway Commissioner shall constitute an agreement between the County and the Municipality unless specifically modified or amended by supplemental written agreement between the County and the Municipality.

#### **Terms and Conditions**

- When Federal Funds are involved, the improvement will be subject to the applicable Federal Aid Highway Acts and Regulations of the Federal Highway Administration, U.S. Department of Transportation.
- This is a joint agreement between the County and the Municipalities. The Municipalities will be kept informed on the project status and will have input regarding the project. This project will be administered under the County Administrative Rule 10-02.
- 3. If the Municipalities should withdraw the project, it will pay to the County any cost that has been incurred by the County on behalf of the project.
- 4. The project cost in the agreement is an estimate. The Municipalities will be invoiced periodically, and agrees to pay based on actual costs incurred. Such costs may be greater or less than the estimated amou however, the Municipalities acknowledges that costs between the time this agreement is executed and t actual time of construction can vary.
- The County's obligation to perform under this contract shall be subject to County Board appropriation of funds sufficient to fund the County's obligations herein.
- 6. The County and Municipalities agree and understand that the Municipalities is reserving its rights to asse any and all costs incurred by the Municipalities for this project. The Municipalities and County hereby fur agree that the Municipalities have the right to assess any of its costs upon terms deemed acceptable by t Municipalities subject to the following: In the event county property is assessed or subject to assessment the county reserves the right to object to the propriety and / or correctness of the assessment formula or methodology, however, such right to object does not extend to the municipality's ability to assess. The county's right to object includes the ability to challenge the assessment methodology or formula in circuit court and to pursue appeals of circuit court decisions.
- Operations and Maintenance responsibilities of facilities built with this project are as follows:

Outagamie County shall maintain the following:

- a. County Highway surface and roadway base between outside curblines
- b. Curb & gutter along the County Trunk Highway, including median and splitter islands
- c. Roadway signing and pavement marking
- d. Typical county mowing for safety and brush clearing within the right-of-way
- e. Street lighting required at signalized intersections or roundabouts for safety
- f. Maintain records of the highway and right-of-way, and utility and access permits on County R/W

The Municipalities shall maintain the following:

- a. Storm sewers, drainage pipes, and related stormwater appurtenances
- b. Off-road sidewalks, multimodal facilities and crossings
- c. Signing and pavement markings symbols for multi-modal facilities
- d. Aesthetic grass mowing or landscaping within the right-of-way
- e. Street lighting for sidestreet connections or pedestrian/multimodal areas
- f. Maintenance of side streets commencing at radius return of exterior curb radii

Y:	Dean E. Steingraber, P.E.	Outagamie Co. Highway Commi	ssione Date
<b>Y</b> :	Signed for and on behalf of:	City of Appleton	Date
<b>/</b> :			

#### County 00 Traffic Signal Improvements

#### Town of Grand Chute, City of Appleton



This project will construct minor geometric improvements and upgrade the existing traffic signal equipment and pedestrian crossings to current standards.

Date: Starting Monday, July 19th

Anticipated Completion Date: September 2021

**Traffic Impacts**: Single lane closures and lane restrictions will be in place beginning on Monday, July 19th along CTH OO at the Oneida Street and CTH E/Ballard Road intersections. CTH OO/Northland Avenue will close to traffic in late July for approximately four (4) weeks while the CTH E/Ballard Road traffic signals are replaced. Through traffic on northbound/southbound CTH E/Ballard Road will be maintained during the CTH OO closure.

Detour:

Posted detour will utilize WIS 441, I-41, and WIS 47 during the CTH OO/Northland Avenue closure.

Local access will be maintained to all properties.

Project Contact: Joe Zellmer, P.E. Highway Engineer 920-832-5673

highwayemail@outagamie.org

Project updates will be available at: www.outagamie.org/highwayprojectupdates

# County 00 Traffic Signal Improvements Town of Grand Chute, City of Appleton



This project will construct minor geometric improvements and upgrade the existing traffic signal equipment and pedestrian crossings to current standards.

Date: Starting Monday, July 19th

Anticipated Completion Date: September 2021

**Traffic Impacts**: Single lane closures and lane restrictions will be in place beginning on Monday, July 19th along CTH OO at the Oneida Street and CTH E/Ballard Road intersections. CTH OO/Northland Avenue will close to traffic in late July for approximately four (4) weeks while the CTH E/Ballard Road traffic signals are replaced. Through traffic on northbound/southbound CTH E/Ballard Road will be maintained during the CTH OO closure.

Detour:

Posted detour will utilize WIS 441, I-41, and WIS 47 during the CTH OO/Northland Avenue closure.

Local access will be maintained to all properties.

Project Contact: Joe Zellmer, P.E. Highway Engineer 920-832-5673 highwayemail@outagamie.org

Project updates will be available at: www.outagamie.org/highwayprojectupdates

# Google Maps 411 W College Ave




Image capture: Jul 2019 © 2021 Google

Appleton, Wisconsin

Soogle Google

Street View



#### **Paula Vandehey**

From:

Oliver Zornow <ozornow@buildingforkids.org>

Sent:

Tuesday, July 20, 2021 9:53 AM

To:

Paula Vandehey

Subject:

Safe Rout to the Building for Kids

**Attachments:** 

Safe Route Map.pdf

#### Paula,

I apologize again for the delay with this. The Building for Kids is excited to propose the attached Safe Route to the BFK plan. It is important to note that placement on the map is illustrative and not to scale. Actual placement will vary, but I also included a slide with details of the stencils and stickers we hope to utilize. We request some flexibility on the action words if possible in the approval. Please let me know if you need any additional information.

Thank you again for your help.

Best,





Empowered children. • Engaged parents. • Energized communities.

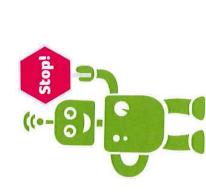
100 W. College Avenue • Appleton, WI 54911 920.734.3226 • buildingforkids.org

Attention: This message was sent from a source external to the City of Appleton. Please use caution when opening attachments or clicking links.



Be sure to stop at the robots!

2' x 3' Sticker

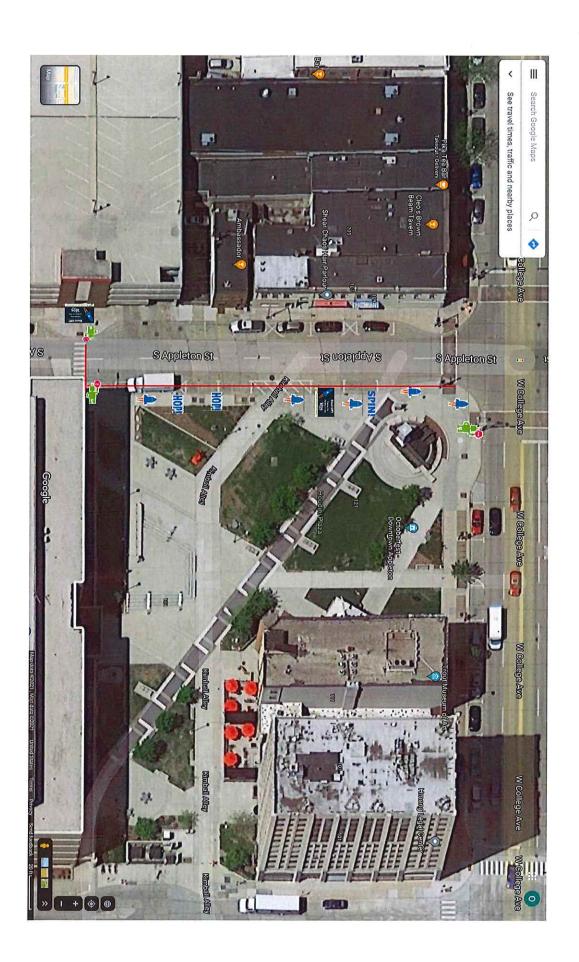


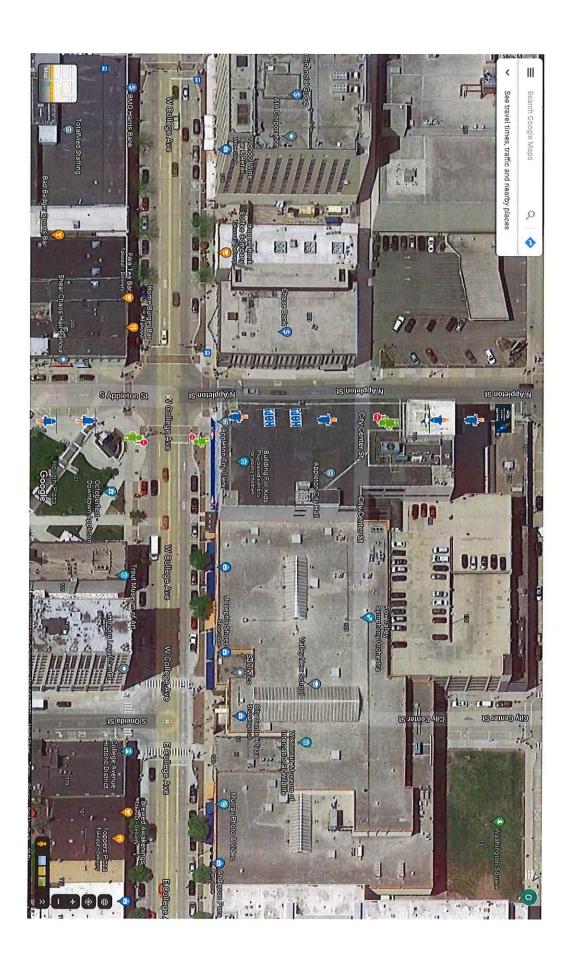


8" x 8" Sticker

# SPIN: HOP

8" x 8" Spray Paint







DEPARTMENT OF PUBLIC WORKS Engineering Division – Traffic Section 2625 E. Glendale Avenue Appleton, WI 54911 TEL (920) 832-5580 FAX (920) 832-5570

To:

Municipal Services Committee

From:

Eric S. Lom, City Traffic Engineer

Date:

June 28, 2021

Re:

Trail View Estates South subdivision traffic control

The *Trail View Estates South* subdivision is currently being developed. Outlined below are the recommended traffic-related ordinance changes associated with these added roadways.

#### **INTERSECTION CONTROL**

Based on its recommended functional classification as a *Collector/Through Street*, all streets intersecting with Rubyred Drive must be controlled with Stop signs as required in Section 19-41 of the Municipal Code. To accomplish this, the following ordinance action is required:

- 1. Create: "Install stop signs on Gladiolus Place at Cherryvale Avenue."
- 2. Create: "Install stop signs on Golden Gate Drive at Cherryvale Avenue."

#### FUNCTIONAL CLASSIFICATION

Cherryvale Drive has been designed and construuted as a collector/through street. In order to update our records as such, the following ordinance action is required:

The following street be designated as a Through Street in Chapter 19 of the Municipal Code and be designated as a Collector on the official Arterial/Collector Street Map.

1. "Cherryvale Drive from Edgewood Drive (CTH "JJ") south to the City limits."



DEPARTMENT OF PUBLIC WORKS Engineering Division – Traffic Section 2625 E. Glendale Avenue Appleton, WI 54911 TEL (920) 832-5580 FAX (920) 832-5570

To:

Municipal Services Committee

From:

Eric S. Lom, City Traffic Engineer

Date:

June 28, 2021

Re:

Subdivision traffic control for the 6th & 7th additions to Emerald Valley

The 6<sup>th</sup> & 7<sup>th</sup> additions to the Emerald Valley subdivision are currently being developed. Outlined below are the recommended traffic-related ordinance changes associated with these added roadways.

#### INTERSECTION CONTROL

Based on its recommended functional classification as a *Collector/Through Street*, all streets intersecting with Cherryvale Avenue must be controlled with Stop signs as required in Section 19-41 of the Municipal Code. To accomplish this, the following ordinance action is required:

- 1. Create: "Install stop signs on Turquoise Lane at Providence Avenue."
- 2. Create: "Install stop signs on Sunstone Place at Providence Avenue."



DEPARTMENT OF PUBLIC WORKS Engineering Division – Traffic Section 2625 E. Glendale Avenue Appleton, WI 54911 TEL (920) 832-5580 FAX (920) 832-5570

To:

Municipal Services Committee

From:

Eric Lom, City Traffic Engineer

Date:

July 12, 2021

Re:

Parking changes related to the Bennett St/Wisconsin Av RRFB installation project

A project to enhance the pedestrian crossing across Wisconsin Avenue at Bennett Street was included in the 2021 budget and is currently under construction, with completion expected in late July. This memo addresses the parking restrictions that are necessary to implement this Council-approved project.

#### The following ordinance action is required:

- 1. *Create:* "Parking be prohibited on the west side of Bennett Street from Wisconsin Avenue to a point 70 feet north of Wisconsin Avenue."
- 2. *Create:* "Parking be prohibited on the east side of Bennett Street from Wisconsin Avenue to a point 58 feet south of Wisconsin Avenue."



DEPARTMENT OF PUBLIC WORKS **Engineering Division - Traffic Section** 2625 E. Glendale Avenue Appleton, WI 54911 TEL (920) 832-5580 FAX (920) 832-5570

To:

Municipal Services Committee

From:

Eric Lom, City Traffic Engineer

Date:

July 12, 2021

Re:

Parking changes related to the Meade St/Grant St RRFB installation project

A project to enhance the pedestrian crossing across Meade Street at Grant Street was included in the 2021 budget and is currently under construction, with completion expected in late July. This memo addresses the parking restrictions that are necessary to implement this Council-approved project.

#### The following ordinance action is required:

1. Create: "Parking be prohibited on the south side of Grant Street from Meade Street to a point 55 feet west of Meade Street."

## Schedule for Appointment of Agent by Corporation / Nonprofit Organization or Limited Liability Company

Submit to municipal clerk.

All corporations/organizations or limited liability companies applying for a license to sell fermented malt beverages and/or intoxicating liquor must appoint an agent. The following questions must be answered by the agent. The appointment must be signed by an officer of the corporation/organization or one member/manager of a limited liability company and the recommendation made by the proper local official. Town County of Outagamie of Appleton To the governing body of: Village ✓ City The undersigned duly authorized officer/member/manager of KWIK TRIP, INC. (Registered Name of Corporation / Organization or Limited Liability Company) a corporation/organization or limited liability company making application for an alcohol beverage license for a premises known as Tobacco Outlet Plus Grocery 556 (Trade Name) located at 1342 W. Prospect Ave., Appleton, WI 54914 Pattie J. Vergenz appoints (Name of Appointed Agent) 2115 S. 9th St., Manitowoc, WI 54220 (Home Address of Appointed Agent) to act for the corporation/organization/limited liability company with full authority and control of the premises and of all business relative to alcohol beverages conducted therein. Is applicant agent presently acting in that capacity or requesting approval for any corporation/ organization/limited liability company having or applying for a beer and/or liquor license for any other location in Wisconsin? If so, indicate the corporate name(s)/limited liability company(ies) and municipality(ies). Yes TV No Yes Is applicant agent subject to completion of the responsible beverage server training course? How long immediately prior to making this application has the applicant agent resided continuously in Wisconsin? Since 2008 Place of residence last year 2115 S. 9th St., Manitowoc, WI 54220 For: KWIK TRIP, (Name of Corporation / Organization / Limited Liability Company) (Signature of Officer / Member / Manager) Any person who knowingly provides materially false information in an application for a license may be required to forfeit not more than \$1,000. **ACCEPTANCE BY AGENT** I. Pattie J. Vergenz , hereby accept this appointment as agent for the (Print / Type Agent's Name) corporation/organization/limited liability company and assume full responsibility for the conduct of all business relative to alcohol beverages conducted on the premises for the corporation/organization/limited liability company. Agent's age Date of birth 2115 S. 9th St., Manitowoc, WI 54220 (Home Address of Agent) APPROVAL OF AGENT BY MUNICIPAL AUTHORITY (Clerk cannot sign on behalf of Municipal Official) I hereby certify that I have checked municipal and state criminal records. To the best of my knowledge, with the available information, the character, record and reputation are satisfactory and I have no objection to the agent appointed. Approved on (Signature of Proper Local Official) (Town Chair, Village President, Police Chief) (Date)

# Auxiliary Questionnaire Alcohol Beverage License Application

Submit to municipal clerk.

Indiv						)r. Lic. #		
	vidual's Full Name (please print) (last name)		(first nam	e)		(middle na	ame)	
	Vergen	)Z	Pattie	<del>)</del>		Jo		
На	me Address (street/route)	Post Office		City		State	Zìp Code	
	15 S. 9th St.	Manitowoc				WI	54220	
	me Phone Number		Age	Date of Birth		Place of B	irth	
						Esca	anaba, MI	
_								
	above named individual provides the Applying for an alcohol beverage lice A member of a partnership which is	nse as an <b>individua</b> l	i.					
X	Agent	of K	(wik Trip,	Inc. Name of Corporation, Limited	11: 1:10.		(h Arasalvalian)	
	(Officer / Director / Member / Manager / /		•	lame of Corporation, Limited	з сіавініў Сотрапу	or tvonpron	u Organization)	
	which is making application for an alc	cohol beverage licens	še.					
3./	Have you ever been convicted of any violation of any federal laws, any Wiscor municipality?	offenses (other than consin laws, any laws, trial court, trial date a com is needed, continue by pending against yo Visconsin laws, any laws of a limited liability, director, stockholde	traffic units of any of officer, digrams, Localidar, agent of any compan	related to alcohol be other states or ordinal of the states or ordinal of this form.)  Than traffic unrelated ther states or ordinal or or agent of a many holding or applying on and Type of License/Perm	everages) for ances of any of the alcohol be need for any of corporation/noing for any other.	on and verages ounty or onprofit or alcoho	s) 	No No
5.	member/manager/agent of a limited li	ability company hold	ing or app	plying for a wholesal	le beer permit	•1		√ No
5.	member/manager/agent of a limited li brewery/winery permit or wholesale li If yes, identify.	ability company hold	ing or app	plying for a wholesal	le beer permit of Wisconsin?		Yes	√ No
5.	member/manager/agent of a limited li brewery/winery permit or wholesale li If yes, identify.  (Name of W.	ability company hold quor, manufacturer o Tholesale Licensee or Permitte	ing or app or rectifier	plying for a wholesal permit in the State o	le beer permit of Wisconsin?	•1	Yes	₩ No
5. 6.	member/manager/agent of a limited li brewery/winery permit or wholesale li If yes, identify. (Name of W Named individual must list in chronolo	ability company hold quor, manufacturer o Tholesale Licensee or Permitte	ing or app or rectifier	plying for a wholesal permit in the State o	le beer permit of Wisconsin? (Address		Yes	₩ No
5. 6.	member/manager/agent of a limited li brewery/winery permit or wholesale li If yes, identify. (Name of W Named individual must list in chronolo Employer's Name	ability company hold quor, manufacturer o Indiesale Licensee or Permitto ogical order last two o	ing or app or rectifier ea) employers	plying for a wholesal permit in the State o	le beer permit of Wisconsin? (Address Employed From		Yes d County)	₩ No
5. 6.	member/manager/agent of a limited li brewery/winery permit or wholesale li If yes, identify. (Name of W Named individual must list in chronolo	ability company hold quor, manufacturer o Tholesale Licensee or Permitte	ing or app or rectifier ea) employers	plying for a wholesal permit in the State o	le beer permit of Wisconsin? (Address		Yes	₩ No



#### **REPORT TO CITY PLAN COMMISSION**

**Plan Commission Public Hearing Meeting Date:** June 23, 2021

**Common Council Public Hearing Meeting Date:** August 4, 2021 (Public Hearing on Comprehensive Plan Amendment and Rezoning)

**Items:** City of Appleton *Comprehensive Plan 2010-2030* Future Land Use Map Amendment #2-21 and Rezoning #7-21

Case Manager: David Kress, Principal Planner

#### **GENERAL INFORMATION**

Owner/Applicant: Core, LLC c/o David Allen

**Address/Parcel:** Generally located west of North Richmond Street and south of West Packard Street (Tax Id #31-5-1232-00, #31-5-1234-00, #31-5-1236-00, and #31-5-1238-00)

**Petitioner's Request:** The applicant is requesting to amend the City's *Comprehensive Plan 2010-2030* Future Land Use Map from the One and Two-Family Residential designation to the Mixed Use designation for parcel #31-5-1232-00. In conjunction with this request, the applicant is proposing to rezone all four subject parcels from C-2 General Commercial District, R-2 Two-Family District, and R-1C Central City Residential District to C-1 Neighborhood Mixed Use District. The requests are being made to establish a uniform Future Land Use Map designation and zoning classification for the subject property, and in doing so, allow for future redevelopment.

#### **BACKGROUND**

On March 15, 2017, the Common Council approved/adopted the 5-year update to the Comprehensive Plan 2010-2030 and Future Land Use Map. This plan establishes a vision for future land use, physical development, and quality of life in the City and provides a comprehensive set of goals, policies, and initiatives to achieve that vision. The Comprehensive Plan document and the accompanying Future Land Use Map also serve as a guide for future growth and development in the City. Periodically, development proposals or changing circumstances within the City may trigger consideration of an amendment to the Comprehensive Plan 2010-2030. That is the case for this request.

Before being purchased by Core, LLC in 2020, the subject property was owned by the Veterans of Foreign Wars (VFW) Post 2778. Three of the four subject parcels are paved and were previously used as parking for the former VFW restaurant and dance hall.

In conjunction with the Comprehensive Plan amendment and rezoning requests, a Certified Survey Map (CSM) was submitted to combine the four subject parcels into one lot. CSMs are administratively reviewed and approved by City staff. However, per Section 23-40(b) of the Municipal Code, there shall not be more than one zoning district on any parcel of land. Therefore, uniform zoning is needed before the commonly-owned parcels can be combined.

Page 2

#### STAFF ANALYSIS

**Procedural Findings:** When *Comprehensive Plan 2010-2030* Future Land Use Map Amendment and Rezoning applications are required for the same development project, the respective staff reports are consolidated together as one.

**Existing Site Conditions:** Parcels #31-5-1234-00, #31-5-1236-00, and #31-5-1238-00 consist of paved areas that were previously used as parking lots. Parcel #31-5-1232-00 is currently developed with a two-family dwelling (duplex) and detached garage. Combined, the subject land area totals approximately 43,418 square feet. The property has frontage along West Packard Street, North Richmond Street, and West Harris Street. On the City's Arterial/Collector Plan, Packard Street is classified as a collector street, Richmond Street is classified as an arterial street, and Harris Street is classified as a local street.

#### Surrounding Zoning Classification, Future Land Use Designation, and Current Land Uses:

North: Zoning – C-2 General Commercial District.

Future Land Use Designation – Mixed Use.

Current Land Use – Various commercial uses, including the former VFW restaurant and dance hall building and Community First Credit Union.

South: Zoning – R-3 Multi-Family District and R-1C Central City Residential District.

Future Land Use Designation – Mixed Use.

Current Land Use – Vacant, undeveloped land and single-family residential.

East: Zoning – PD/C-2 Planned Development General Commercial District #11-01.

Future Land Use Designation – Mixed Use.

Current Land Use – Mixed-use building (Richmond Terrace) with commercial and multi-family residential.

West: Zoning – R-2 Two-Family District and R-1C Central City Residential District.

Future Land Use Designation – One and Two-Family Residential.

Current Land Use – Mix of two-family and single-family residential.

**Proposed Future Land Use Designation:** Amendments to the Comprehensive Plan are sometimes triggered by technical corrections to omissions or errors, specific development proposals, or changing circumstances in the City. In this case, a specific development proposal for the subject land area is necessitating the change to Mixed Use designation. Three of the subject parcels (#31-5-1234-00, #31-5-1236-00, and #31-5-1238-00) are already shown as Mixed Use designation on the Future Land Use Map, so the proposed amendment would represent an expansion of the Mixed Use designation and establish a uniform designation for the development area.

Comprehensive Plan 2010-2030 Goals and Objectives: The Comprehensive Plan 2010-2030 and Future Land Use Map are intended to guide City growth and development in an organized, efficient manner. The Plan addresses a range of topics related to land use, housing and neighborhoods, economic development, transportation, utilities and community facilities, and more. Evaluating the proposed amendment for consistency with relevant goals, objectives, and policies is necessary in determining if

#### Comprehensive Plan 2010-2030 Future Land Use Map Amendment #2-21 & Rezoning #7-21 June 23, 2021

Page 3

changes to the Future Land Use Map are appropriate. The proposed amendment appears to be consistent with the following excerpts from the City's *Comprehensive Plan 2010-2030*.

#### *Goal 1 – Community Growth*

Appleton will continue to provide opportunities for residential, commercial, and industrial growth, including appropriate redevelopment sites within the downtown and existing neighborhoods, and greenfield development sites at the City's edge.

#### Goal 3 – Housing Quality, Variety, and Affordability

Appleton will provide a variety of rental and ownership housing choices in a range of prices affordable to community residents, and ensure that existing housing is adequately maintained in terms of physical quality and market viability.

#### Goal 8 – Economic Development

Appleton will pursue economic development that retains and attracts talented people, brings good jobs to the area, and supports the vitality of its industrial areas, downtown, and neighborhood business districts.

#### *OBJECTIVE 5.3 Housing and Neighborhoods:*

Provide a range of housing options that meet the needs and appeal to all segments of the community and allows residents to age in place.

Policy 5.3.2 Identify preferred locations and encourage urban infill and redevelopment to meet the needs of retirees and Generation X and Millennial buyers or renters, such as redevelopment sites on the north side of downtown.

#### OBJECTIVE 10.1 Land Use:

Provide an adequate supply of suitable land meeting the demand for development of various land uses.

Policy 10.1.1 Adopt, and as necessary, amend the Future Land Use Map in the Comprehensive Plan.

#### OBJECTIVE 10.5 Land Use:

Support the continued redevelopment and revitalization of land uses adjacent to Appleton's key transportation corridors and downtown.

#### Chapter 16: Richmond Street Corridor Plan, Redevelopment Opportunities:

In the southern portion of the corridor, a large area has been identified in which redevelopment may occur. This includes approximately three blocks on Richmond Street. Market demand, traffic volume, parcel size, and current under-utilization of the space suggests that these properties are among the most likely to redevelop.

**Proposed Zoning Classification:** The purpose of the C-1 Neighborhood Mixed Use District is to provide for mixed use areas, including a range of commercial and denser residential uses. Development is intended to be pedestrian-oriented, with businesses and services that are part of the fabric of the neighborhood and allow residents to meet daily needs on foot, bicycle, and public transit. Development standards provide added flexibility to encourage redevelopment along commercial corridors, without

### Comprehensive Plan 2010-2030 Future Land Use Map Amendment #2-21 & Rezoning #7-21 June 23, 2021

Page 4

being detrimental to established residential neighborhoods. Per Section 23-112(h) of the Municipal Code, the development standards for the C-1 District are listed below:

- 1) Minimum lot area: 6,000 square feet.
- 2) Maximum lot coverage: 90%.
- 3) Minimum lot width: 40 feet.
- 4) Minimum front yard: None.
- 5) Minimum rear yard: 20 feet.
- 6) Minimum side yard:
  - a. None.
  - b. 10 feet if abutting a residentially zoned district.
- 7) Maximum building height: 60 feet.

**Zoning Ordinance Review Criteria:** A rezoning is often triggered by development proposals or changing circumstances in the City. In this case, the request is being made to establish uniform zoning, allow for combining of lots via CSM, and accommodate future development. If the rezoning request is approved, any future development would need to conform to the C-1 Neighborhood Mixed Use District zoning regulations listed above and other applicable sections of the Zoning Ordinance. Ultimately, Site Plan review and approval would be required, pursuant to Section 23-570 of the Municipal Code, prior to the issuance of a building permit by the Inspections Division.

When rezoning parcels prior to a redevelopment project, the sequence of steps can be somewhat complex. Sometimes steps need to occur after the rezoning in order to achieve conformity. For example, parcel #31-5-1238-00 on its own does not meet the minimum lot area requirement for the C-1 District, but if the four lots are combined via CSM, the new lot would comply with applicable lot area and lot width standards (based on initial CSM review). Also, a duplex and parking lot are not permitted as standalone uses in the C-1 District, but a change of use is anticipated if the rezoning request is approved.

Per Section 23-112(i) of the Municipal Code, the C-1 District shall be utilized in areas identified with a future Mixed Use designation on the Comprehensive Plan Future Land Use Map. Three of the subject parcels are already shown as Mixed Use designation on the Future Land Use Map, and the requested amendment would change parcel #31-5-1232-00 to Mixed Use designation as well.

**Standards for Zoning Map Amendments:** Per Section 23-65(d)(3) of the Municipal Code, all recommendations for Official Zoning Map amendments shall be consistent with the adopted plans, goals, and policies of the City and with the intent of the Zoning Ordinance. Related excerpts are listed below.

- a. Prior to making a recommendation on a proposed rezoning, the Plan Commission shall make a finding to determine if the following conditions exist. No rezoning of land shall be approved prior to finding at least one of the following:
  - 1. The request for a zone change is in conformance with the Comprehensive Plan for the City of Appleton. The Future Land Use Map already identifies parcels #31-5-1234-00, #31-5-1236-00, and #31-5-1238-00 for future mixed uses. If Future Land Use Map Amendment #2-21 is

#### Comprehensive Plan 2010-2030 Future Land Use Map Amendment #2-21 & Rezoning #7-21 June 23, 2021

Page 5

approved, to identify this entire area for future mixed uses, the rezoning request will be in conformance with the Comprehensive Plan 2010-2030.

- 2. A study submitted by the applicant that indicates that there has been an increase in the demand for land in the requested zoning district, and as a result, the supply of land within the City mapped as such on the Official Zoning Map is inadequate to meet the demands for such development.
- 3. Proposed amendments cannot be accommodated by sites already zoned in the City due to lack of transportation, utilities or other development constraints, or the market to be served by the proposed use cannot be effectively served by the location of the existing zoning district(s).
- 4. There is an error in the code text or zoning map as enacted.
- b. In addition to the findings required to be made by subsection (a), findings shall be made by the Plan Commission on each of the following matters based on the evidence presented:
  - 1. The adequacy of public facilities such as transportation, utilities and other required public services to serve the proposed site. *The subject area is served by existing infrastructure, and the transportation network should be able to accommodate the proposed rezoning.*
  - 2. The effect of the proposed rezoning on surrounding uses. Commercial zoning already exists on two of the subject parcels. A mix of commercial and/or multi-family residential uses are already located north and east of the subject site, including the Richmond Terrace building directly across the street. C-1 District development standards, such as setbacks, and perimeter parking lot landscape buffers would be reviewed in accordance with Zoning Ordinance requirements at the time of Site Plan review. Therefore, the proposed rezoning request is unlikely to create adverse impacts in the surrounding neighborhood.

**Review Criteria:** Based upon the above analysis, it would appear the criteria established by Section 23-65(d)(3) Zoning Amendments has been satisfied, provided Comprehensive Plan Future Land Use Map Amendment #2-21 is approved.

**Technical Review Group (TRG) Report:** These items appeared on the June 1, 2021 TRG agenda. No negative comments were received from participating departments.

#### RECOMMENDATION

Based upon the above analysis, staff recommends the proposed City of Appleton *Comprehensive Plan 2010-2030* Future Land Use Map Amendment #2-21 for specified property (Tax Id #31-5-1232-00) from One and Two-Family Residential designation to Mixed Use designation and resolution, **BE APPROVED**; and

Staff recommends, based upon the standards for zoning map amendments as required by Section 23-65(d)(3) of the Zoning Ordinance, that Rezoning Application #7-21 to rezone the subject parcels located west of North Richmond Street and south of West Packard Street (Tax Id #31-5-1232-00, #31-5-1234-00,

Comprehensive Plan 2010-2030 Future Land Use Map Amendment #2-21 & Rezoning #7-21 June 23, 2021 Page 6

#31-5-1236-00, and #31-5-1238-00) from C-2 General Commercial District, R-2 Two-Family District, and R-1C Central City Residential District to C-1 Neighborhood Mixed Use District, including to the centerline of the adjacent West Packard Street, North Richmond Street (aka S.T.H. 47), and West Harris Street right-of-way, as shown on the attached map, **BE APPROVED**.

**NOTE:** If approved, Rezoning #7-21 will be reported out at the same Common Council meeting as the proposed Comprehensive Plan Amendment #2-21 to accurately reflect the change in future land use from One and Two-Family Residential designation to Mixed Use designation.

# RESOLUTION CITY OF APPLETON

# ADOPTION OF THE RECOMMENDED AMENDMENT TO THE COMPREHENSIVE PLAN AS PREPARED BY THE CITY OF APPLETON PLAN COMMISSION

**WHEREAS**, the Common Council of the City of Appleton pursuant to Section 62.23 of the Wisconsin Statutes, has established a City Plan Commission; and

**WHEREAS**, on March 3, 2010, the Common Council adopted the City of Appleton Comprehensive Plan to promote public health, safety and welfare of the City by effectively guiding long-range growth and development within the city and its statutory extraterritorial planning jurisdiction; and

**WHEREAS**, Chapter 12: Implementation, Comprehensive Plan Update Procedures, of the Comprehensive Plan was created in the City of Appleton Code of Ordinances to provide procedures and criteria for amending and updating the City of Appleton Comprehensive Plan; and

**WHEREAS**, members of the public were invited to make comments at a meeting held on June 23, 2021, by the City Plan Commission, wherein the following Comprehensive Plan amendment (Amendment #2-21) herein adopted were reviewed and commented upon by members of the public; and

**WHEREAS**, the City of Appleton Plan Commission has reviewed the recommended amendment to the Comprehensive Plan Future Land Use Map at a meeting held on June 23, 2021; and

**WHEREAS**, the City of Appleton Plan Commission reviewed the following Comprehensive Plan Amendments, found these amendments to meet the criteria outlined in Chapter 12: Implementation, Comprehensive Plan Update Procedures, warranting inclusion in this resolution:

1. Having been filed with the City Clerk by the City of Appleton Community and Economic Development Department requesting a Comprehensive Plan Future Land Use Map Amendment to change future land use designations for specified property (Tax Id #31-5-1232-00) on the Future Land Use Map from One and Two-Family Residential Use to Mixed Use.

**WHEREAS**, members of the public, adjacent and nearby local governmental units will be given a 30-day review and comment period prior to the public hearing, which will be conducted by the Common Council for the Comprehensive Plan proposed amendment; and

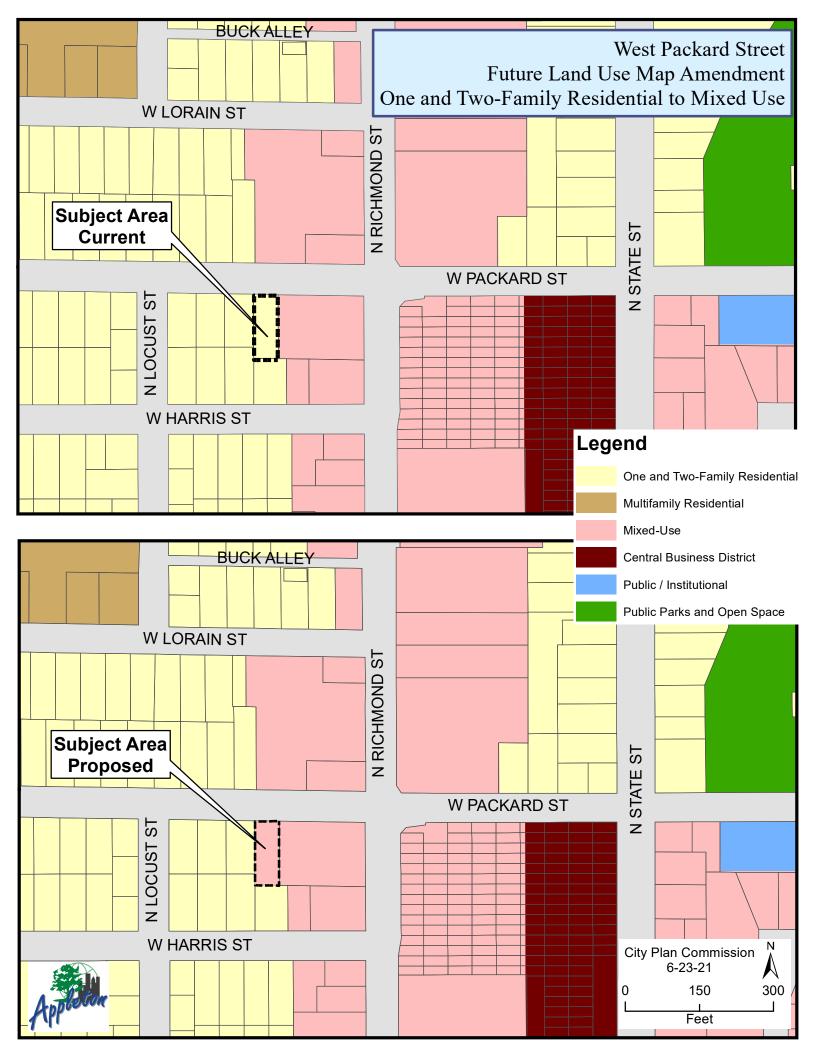
**WHEREAS**, after said public hearing, the Common Council will decide whether to adopt by ordinance the proposed amendments to the Comprehensive Plan; and

**WHEREAS**, the Comprehensive Plan may be used as the basis for, among other things, updating the zoning ordinance, accomplishing extra-territorial zoning and as a guide for approving or disapproving actions affecting growth and development within the jurisdiction of the City of Appleton; and

**WHEREAS**, this Comprehensive Plan may from time to time be amended, extended, or added to in greater detail; and

**NOW, THEREFORE, BE IT RESOLVED**, by the City of Appleton Plan Commission that the recommended Comprehensive Plan amendments are hereby adopted as a part of the City of Appleton Comprehensive Plan 2010-2030 pursuant to §66.1001(4), Wis. Stats. and that the Plan Commission recommends said Comprehensive Plan amendments to the City of Appleton Common Council for adoption by ordinance, after a 30-day public review and comment period and public hearing.

Adopted this	day of	, 2021.
		T 1 A XXI 1C 1 NA
		Jacob A. Woodford, Mayor
ATTEST:		
Kami Lynch, Cit	y Clerk	

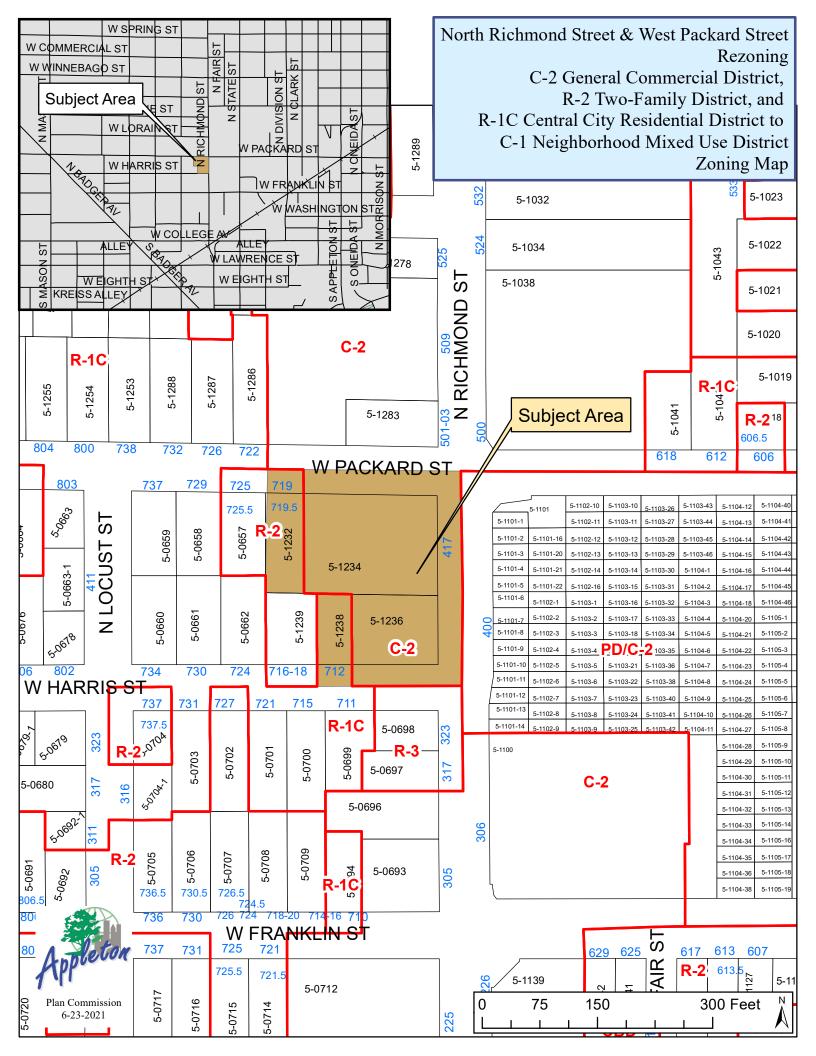


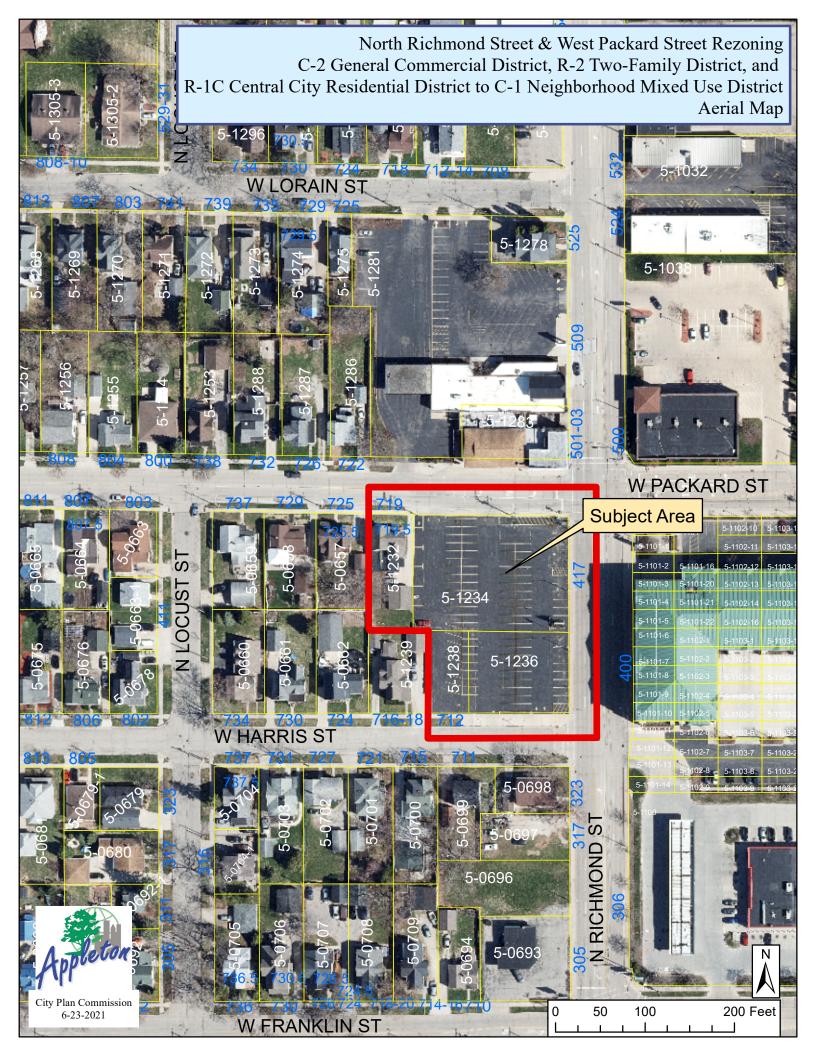
Comprehensive Plan Future Land Use Map Amendment from One and Two-Family Residential designation to Mixed Use designation.

**Legal Description – W. Packard Street** 

Tax Id: 31-5-1232-00

Lot 1, Block 37, Fifth Ward Plat, City of Appleton, Outagamie County, Wisconsin. Including the adjacent one-half (1/2) right-of-way of West Packard Street.





#### **LEGAL DESCRIPTION**

PARCELS: 31-5-1232-00, 31-5-1234-00, 31-5-1236-00, and 31-5-1238-00

Description of lands to be rezoned from C-2 General Commercial District, R-2 Two-Family District, and R-1C Central City Residential District to C-1 Neighborhood Mixed Use District:

All of Lots 1, 2, 3, 4 and 5 and the East 45.5 feet of Lot 6, Block 37, Fifth Ward Plat, City of Appleton, Outagamie County, Wisconsin. Including the adjacent one-half (1/2) right-of-way of West Packard Street, North Richmond Street (aka S.T.H. 47), and West Harris Street.

#### **David Kress**

From: Ana H <haus428@yahoo.com>
Sent: Wednesday, July 14, 2021 9:46 PM

**To:** Mayor; David Kress

**Subject:** Homeowner Support - Regarding Mixed Use on Packard & Richmond St.

Hello,

My name is Ana, and I am writing on behalf of my husband and I, who are homeowners at 729 W Packard St., going on 15 years.

We want to express our full support for the mixed-use development that might be built on the previous VFW parking lot on the corner of Packard and Richmond Street.

It is my understanding that the owner of Richmond Terrace now owns this property as well. We have always known Richmond Terrace to be a well maintained building throughout, and we have no concerns that this potential development will be an asset to this older neighborhood.

We enjoy seeing all of the mixed-use developments going up, but agree that the city needs even more housing options and opportunities for neighborhood-friendly businesses. Please keep expanding this downtown lifestyle throughout our older neighborhoods! This location is such a gem being so close to the College Ave, and it's why we love it so much. We are eager to see it reach its fullest potential.

Thank you,

Ana Hauser

Attention: This message was sent from a source external to the City of Appleton. Please use caution when opening attachments or clicking links.



## **REPORT TO CITY PLAN COMMISSION**

Plan Commission Public Hearing Meeting Date: June 23, 2021

**Common Council Public Hearing Meeting Date:** August 4, 2021 (Public Hearing on Comprehensive Plan Amendment and Rezoning)

**Items:** City of Appleton *Comprehensive Plan 2010-2030* Future Land Use Map Amendment #2-21 and Rezoning #7-21

Case Manager: David Kress, Principal Planner

#### **GENERAL INFORMATION**

Owner/Applicant: Core, LLC c/o David Allen

**Address/Parcel:** Generally located west of North Richmond Street and south of West Packard Street (Tax Id #31-5-1232-00, #31-5-1234-00, #31-5-1236-00, and #31-5-1238-00)

**Petitioner's Request:** The applicant is requesting to amend the City's *Comprehensive Plan 2010-2030* Future Land Use Map from the One and Two-Family Residential designation to the Mixed Use designation for parcel #31-5-1232-00. In conjunction with this request, the applicant is proposing to rezone all four subject parcels from C-2 General Commercial District, R-2 Two-Family District, and R-1C Central City Residential District to C-1 Neighborhood Mixed Use District. The requests are being made to establish a uniform Future Land Use Map designation and zoning classification for the subject property, and in doing so, allow for future redevelopment.

#### **BACKGROUND**

On March 15, 2017, the Common Council approved/adopted the 5-year update to the Comprehensive Plan 2010-2030 and Future Land Use Map. This plan establishes a vision for future land use, physical development, and quality of life in the City and provides a comprehensive set of goals, policies, and initiatives to achieve that vision. The Comprehensive Plan document and the accompanying Future Land Use Map also serve as a guide for future growth and development in the City. Periodically, development proposals or changing circumstances within the City may trigger consideration of an amendment to the Comprehensive Plan 2010-2030. That is the case for this request.

Before being purchased by Core, LLC in 2020, the subject property was owned by the Veterans of Foreign Wars (VFW) Post 2778. Three of the four subject parcels are paved and were previously used as parking for the former VFW restaurant and dance hall.

In conjunction with the Comprehensive Plan amendment and rezoning requests, a Certified Survey Map (CSM) was submitted to combine the four subject parcels into one lot. CSMs are administratively reviewed and approved by City staff. However, per Section 23-40(b) of the Municipal Code, there shall not be more than one zoning district on any parcel of land. Therefore, uniform zoning is needed before the commonly-owned parcels can be combined.

Page 2

#### STAFF ANALYSIS

**Procedural Findings:** When *Comprehensive Plan 2010-2030* Future Land Use Map Amendment and Rezoning applications are required for the same development project, the respective staff reports are consolidated together as one.

**Existing Site Conditions:** Parcels #31-5-1234-00, #31-5-1236-00, and #31-5-1238-00 consist of paved areas that were previously used as parking lots. Parcel #31-5-1232-00 is currently developed with a two-family dwelling (duplex) and detached garage. Combined, the subject land area totals approximately 43,418 square feet. The property has frontage along West Packard Street, North Richmond Street, and West Harris Street. On the City's Arterial/Collector Plan, Packard Street is classified as a collector street, Richmond Street is classified as an arterial street, and Harris Street is classified as a local street.

### Surrounding Zoning Classification, Future Land Use Designation, and Current Land Uses:

North: Zoning – C-2 General Commercial District.

Future Land Use Designation – Mixed Use.

Current Land Use – Various commercial uses, including the former VFW restaurant and dance hall building and Community First Credit Union.

South: Zoning – R-3 Multi-Family District and R-1C Central City Residential District.

Future Land Use Designation – Mixed Use.

Current Land Use – Vacant, undeveloped land and single-family residential.

East: Zoning – PD/C-2 Planned Development General Commercial District #11-01.

Future Land Use Designation – Mixed Use.

Current Land Use – Mixed-use building (Richmond Terrace) with commercial and multi-family residential.

West: Zoning – R-2 Two-Family District and R-1C Central City Residential District.

Future Land Use Designation – One and Two-Family Residential.

Current Land Use – Mix of two-family and single-family residential.

**Proposed Future Land Use Designation:** Amendments to the Comprehensive Plan are sometimes triggered by technical corrections to omissions or errors, specific development proposals, or changing circumstances in the City. In this case, a specific development proposal for the subject land area is necessitating the change to Mixed Use designation. Three of the subject parcels (#31-5-1234-00, #31-5-1236-00, and #31-5-1238-00) are already shown as Mixed Use designation on the Future Land Use Map, so the proposed amendment would represent an expansion of the Mixed Use designation and establish a uniform designation for the development area.

Comprehensive Plan 2010-2030 Goals and Objectives: The Comprehensive Plan 2010-2030 and Future Land Use Map are intended to guide City growth and development in an organized, efficient manner. The Plan addresses a range of topics related to land use, housing and neighborhoods, economic development, transportation, utilities and community facilities, and more. Evaluating the proposed amendment for consistency with relevant goals, objectives, and policies is necessary in determining if

# Comprehensive Plan 2010-2030 Future Land Use Map Amendment #2-21 & Rezoning #7-21 June 23, 2021

Page 3

changes to the Future Land Use Map are appropriate. The proposed amendment appears to be consistent with the following excerpts from the City's *Comprehensive Plan 2010-2030*.

### *Goal 1 – Community Growth*

Appleton will continue to provide opportunities for residential, commercial, and industrial growth, including appropriate redevelopment sites within the downtown and existing neighborhoods, and greenfield development sites at the City's edge.

#### Goal 3 – Housing Quality, Variety, and Affordability

Appleton will provide a variety of rental and ownership housing choices in a range of prices affordable to community residents, and ensure that existing housing is adequately maintained in terms of physical quality and market viability.

### Goal 8 – Economic Development

Appleton will pursue economic development that retains and attracts talented people, brings good jobs to the area, and supports the vitality of its industrial areas, downtown, and neighborhood business districts.

### *OBJECTIVE 5.3 Housing and Neighborhoods:*

Provide a range of housing options that meet the needs and appeal to all segments of the community and allows residents to age in place.

Policy 5.3.2 Identify preferred locations and encourage urban infill and redevelopment to meet the needs of retirees and Generation X and Millennial buyers or renters, such as redevelopment sites on the north side of downtown.

#### OBJECTIVE 10.1 Land Use:

Provide an adequate supply of suitable land meeting the demand for development of various land uses.

Policy 10.1.1 Adopt, and as necessary, amend the Future Land Use Map in the Comprehensive Plan.

#### OBJECTIVE 10.5 Land Use:

Support the continued redevelopment and revitalization of land uses adjacent to Appleton's key transportation corridors and downtown.

#### Chapter 16: Richmond Street Corridor Plan, Redevelopment Opportunities:

In the southern portion of the corridor, a large area has been identified in which redevelopment may occur. This includes approximately three blocks on Richmond Street. Market demand, traffic volume, parcel size, and current under-utilization of the space suggests that these properties are among the most likely to redevelop.

**Proposed Zoning Classification:** The purpose of the C-1 Neighborhood Mixed Use District is to provide for mixed use areas, including a range of commercial and denser residential uses. Development is intended to be pedestrian-oriented, with businesses and services that are part of the fabric of the neighborhood and allow residents to meet daily needs on foot, bicycle, and public transit. Development standards provide added flexibility to encourage redevelopment along commercial corridors, without

# Comprehensive Plan 2010-2030 Future Land Use Map Amendment #2-21 & Rezoning #7-21 June 23, 2021

Page 4

being detrimental to established residential neighborhoods. Per Section 23-112(h) of the Municipal Code, the development standards for the C-1 District are listed below:

- 1) Minimum lot area: 6,000 square feet.
- 2) Maximum lot coverage: 90%.
- 3) Minimum lot width: 40 feet.
- 4) Minimum front yard: None.
- 5) Minimum rear yard: 20 feet.
- 6) Minimum side yard:
  - a. None.
  - b. 10 feet if abutting a residentially zoned district.
- 7) Maximum building height: 60 feet.

**Zoning Ordinance Review Criteria:** A rezoning is often triggered by development proposals or changing circumstances in the City. In this case, the request is being made to establish uniform zoning, allow for combining of lots via CSM, and accommodate future development. If the rezoning request is approved, any future development would need to conform to the C-1 Neighborhood Mixed Use District zoning regulations listed above and other applicable sections of the Zoning Ordinance. Ultimately, Site Plan review and approval would be required, pursuant to Section 23-570 of the Municipal Code, prior to the issuance of a building permit by the Inspections Division.

When rezoning parcels prior to a redevelopment project, the sequence of steps can be somewhat complex. Sometimes steps need to occur after the rezoning in order to achieve conformity. For example, parcel #31-5-1238-00 on its own does not meet the minimum lot area requirement for the C-1 District, but if the four lots are combined via CSM, the new lot would comply with applicable lot area and lot width standards (based on initial CSM review). Also, a duplex and parking lot are not permitted as standalone uses in the C-1 District, but a change of use is anticipated if the rezoning request is approved.

Per Section 23-112(i) of the Municipal Code, the C-1 District shall be utilized in areas identified with a future Mixed Use designation on the Comprehensive Plan Future Land Use Map. Three of the subject parcels are already shown as Mixed Use designation on the Future Land Use Map, and the requested amendment would change parcel #31-5-1232-00 to Mixed Use designation as well.

**Standards for Zoning Map Amendments:** Per Section 23-65(d)(3) of the Municipal Code, all recommendations for Official Zoning Map amendments shall be consistent with the adopted plans, goals, and policies of the City and with the intent of the Zoning Ordinance. Related excerpts are listed below.

- a. Prior to making a recommendation on a proposed rezoning, the Plan Commission shall make a finding to determine if the following conditions exist. No rezoning of land shall be approved prior to finding at least one of the following:
  - 1. The request for a zone change is in conformance with the Comprehensive Plan for the City of Appleton. The Future Land Use Map already identifies parcels #31-5-1234-00, #31-5-1236-00, and #31-5-1238-00 for future mixed uses. If Future Land Use Map Amendment #2-21 is

# Comprehensive Plan 2010-2030 Future Land Use Map Amendment #2-21 & Rezoning #7-21 June 23, 2021

Page 5

approved, to identify this entire area for future mixed uses, the rezoning request will be in conformance with the Comprehensive Plan 2010-2030.

- 2. A study submitted by the applicant that indicates that there has been an increase in the demand for land in the requested zoning district, and as a result, the supply of land within the City mapped as such on the Official Zoning Map is inadequate to meet the demands for such development.
- 3. Proposed amendments cannot be accommodated by sites already zoned in the City due to lack of transportation, utilities or other development constraints, or the market to be served by the proposed use cannot be effectively served by the location of the existing zoning district(s).
- 4. There is an error in the code text or zoning map as enacted.
- b. In addition to the findings required to be made by subsection (a), findings shall be made by the Plan Commission on each of the following matters based on the evidence presented:
  - 1. The adequacy of public facilities such as transportation, utilities and other required public services to serve the proposed site. *The subject area is served by existing infrastructure, and the transportation network should be able to accommodate the proposed rezoning.*
  - 2. The effect of the proposed rezoning on surrounding uses. Commercial zoning already exists on two of the subject parcels. A mix of commercial and/or multi-family residential uses are already located north and east of the subject site, including the Richmond Terrace building directly across the street. C-1 District development standards, such as setbacks, and perimeter parking lot landscape buffers would be reviewed in accordance with Zoning Ordinance requirements at the time of Site Plan review. Therefore, the proposed rezoning request is unlikely to create adverse impacts in the surrounding neighborhood.

**Review Criteria:** Based upon the above analysis, it would appear the criteria established by Section 23-65(d)(3) Zoning Amendments has been satisfied, provided Comprehensive Plan Future Land Use Map Amendment #2-21 is approved.

**Technical Review Group (TRG) Report:** These items appeared on the June 1, 2021 TRG agenda. No negative comments were received from participating departments.

#### RECOMMENDATION

Based upon the above analysis, staff recommends the proposed City of Appleton *Comprehensive Plan 2010-2030* Future Land Use Map Amendment #2-21 for specified property (Tax Id #31-5-1232-00) from One and Two-Family Residential designation to Mixed Use designation and resolution, **BE APPROVED**; and

Staff recommends, based upon the standards for zoning map amendments as required by Section 23-65(d)(3) of the Zoning Ordinance, that Rezoning Application #7-21 to rezone the subject parcels located west of North Richmond Street and south of West Packard Street (Tax Id #31-5-1232-00, #31-5-1234-00,

Comprehensive Plan 2010-2030 Future Land Use Map Amendment #2-21 & Rezoning #7-21 June 23, 2021 Page 6

#31-5-1236-00, and #31-5-1238-00) from C-2 General Commercial District, R-2 Two-Family District, and R-1C Central City Residential District to C-1 Neighborhood Mixed Use District, including to the centerline of the adjacent West Packard Street, North Richmond Street (aka S.T.H. 47), and West Harris Street right-of-way, as shown on the attached map, **BE APPROVED**.

**NOTE:** If approved, Rezoning #7-21 will be reported out at the same Common Council meeting as the proposed Comprehensive Plan Amendment #2-21 to accurately reflect the change in future land use from One and Two-Family Residential designation to Mixed Use designation.

# RESOLUTION CITY OF APPLETON

# ADOPTION OF THE RECOMMENDED AMENDMENT TO THE COMPREHENSIVE PLAN AS PREPARED BY THE CITY OF APPLETON PLAN COMMISSION

**WHEREAS**, the Common Council of the City of Appleton pursuant to Section 62.23 of the Wisconsin Statutes, has established a City Plan Commission; and

**WHEREAS**, on March 3, 2010, the Common Council adopted the City of Appleton Comprehensive Plan to promote public health, safety and welfare of the City by effectively guiding long-range growth and development within the city and its statutory extraterritorial planning jurisdiction; and

**WHEREAS**, Chapter 12: Implementation, Comprehensive Plan Update Procedures, of the Comprehensive Plan was created in the City of Appleton Code of Ordinances to provide procedures and criteria for amending and updating the City of Appleton Comprehensive Plan; and

**WHEREAS**, members of the public were invited to make comments at a meeting held on June 23, 2021, by the City Plan Commission, wherein the following Comprehensive Plan amendment (Amendment #2-21) herein adopted were reviewed and commented upon by members of the public; and

**WHEREAS**, the City of Appleton Plan Commission has reviewed the recommended amendment to the Comprehensive Plan Future Land Use Map at a meeting held on June 23, 2021; and

**WHEREAS**, the City of Appleton Plan Commission reviewed the following Comprehensive Plan Amendments, found these amendments to meet the criteria outlined in Chapter 12: Implementation, Comprehensive Plan Update Procedures, warranting inclusion in this resolution:

1. Having been filed with the City Clerk by the City of Appleton Community and Economic Development Department requesting a Comprehensive Plan Future Land Use Map Amendment to change future land use designations for specified property (Tax Id #31-5-1232-00) on the Future Land Use Map from One and Two-Family Residential Use to Mixed Use.

**WHEREAS**, members of the public, adjacent and nearby local governmental units will be given a 30-day review and comment period prior to the public hearing, which will be conducted by the Common Council for the Comprehensive Plan proposed amendment; and


**WHEREAS**, after said public hearing, the Common Council will decide whether to adopt by ordinance the proposed amendments to the Comprehensive Plan; and

**WHEREAS**, the Comprehensive Plan may be used as the basis for, among other things, updating the zoning ordinance, accomplishing extra-territorial zoning and as a guide for approving or disapproving actions affecting growth and development within the jurisdiction of the City of Appleton; and

**WHEREAS**, this Comprehensive Plan may from time to time be amended, extended, or added to in greater detail; and

**NOW, THEREFORE, BE IT RESOLVED**, by the City of Appleton Plan Commission that the recommended Comprehensive Plan amendments are hereby adopted as a part of the City of Appleton Comprehensive Plan 2010-2030 pursuant to §66.1001(4), Wis. Stats. and that the Plan Commission recommends said Comprehensive Plan amendments to the City of Appleton Common Council for adoption by ordinance, after a 30-day public review and comment period and public hearing.

Adopted this	day of	, 2021.
		T 1 A XXI 1C 1 NA
		Jacob A. Woodford, Mayor
ATTEST:		
Kami Lynch, Cit	y Clerk	





Comprehensive Plan Future Land Use Map Amendment from One and Two-Family Residential designation to Mixed Use designation.

**Legal Description – W. Packard Street** 

Tax Id: 31-5-1232-00

Lot 1, Block 37, Fifth Ward Plat, City of Appleton, Outagamie County, Wisconsin. Including the adjacent one-half (1/2) right-of-way of West Packard Street.





#### **LEGAL DESCRIPTION**

PARCELS: 31-5-1232-00, 31-5-1234-00, 31-5-1236-00, and 31-5-1238-00

Description of lands to be rezoned from C-2 General Commercial District, R-2 Two-Family District, and R-1C Central City Residential District to C-1 Neighborhood Mixed Use District:

All of Lots 1, 2, 3, 4 and 5 and the East 45.5 feet of Lot 6, Block 37, Fifth Ward Plat, City of Appleton, Outagamie County, Wisconsin. Including the adjacent one-half (1/2) right-of-way of West Packard Street, North Richmond Street (aka S.T.H. 47), and West Harris Street.

#### **David Kress**

From: Ana H <haus428@yahoo.com>
Sent: Wednesday, July 14, 2021 9:46 PM

**To:** Mayor; David Kress

**Subject:** Homeowner Support - Regarding Mixed Use on Packard & Richmond St.

Hello,

My name is Ana, and I am writing on behalf of my husband and I, who are homeowners at 729 W Packard St., going on 15 years.

We want to express our full support for the mixed-use development that might be built on the previous VFW parking lot on the corner of Packard and Richmond Street.

It is my understanding that the owner of Richmond Terrace now owns this property as well. We have always known Richmond Terrace to be a well maintained building throughout, and we have no concerns that this potential development will be an asset to this older neighborhood.

We enjoy seeing all of the mixed-use developments going up, but agree that the city needs even more housing options and opportunities for neighborhood-friendly businesses. Please keep expanding this downtown lifestyle throughout our older neighborhoods! This location is such a gem being so close to the College Ave, and it's why we love it so much. We are eager to see it reach its fullest potential.

Thank you,

Ana Hauser

Attention: This message was sent from a source external to the City of Appleton. Please use caution when opening attachments or clicking links.



TO: Finance Committee

**FROM:** Mayor Jacob A. Woodford

Tony Saucerman, Finance Director

**DATE:** July 12, 2021

**RE:** General Fund Balance Policy

The City has a general fund balance that states:

At least 75% of general fund balance in excess of the reserve policy (currently three months operating expenditures) be used for the reduction of long-term liabilities. Utilization of the remaining funds are subject to recommendation from the Finance Committee to be used for additional reduction of long-term liabilities or general fund expenditures with final Council approval.

Each year upon the conclusion of the annual audit, the general fund balance is reviewed to determine if such excess funds are available. The audit report, presented to the Finance Committee on June 21, 2021 noted an unadjusted general fund balance of \$7,011,075 in excess of the City's reserve policy at December 31, 2020.

#### <u>December 31, 2020</u>

General Fund Balance in excess of reserve policy per audit	\$ 7,011,075
Less: Unrealized investment gains included in fund balance:	
For the year ended 12/31/20	\$(1,078,901)
For the year ended 12/31/19	\$ (814,017)
Adjusted fund balance applicable to reserve policy	<u>\$ 5,118,157</u>

#### Reasons for the Excess

It is unusual to have this large of an excess at year end. There were a few major factors that contributed to the excess. First, three of the City's TIF Districts are paying back advances (loans) that the general fund made in prior years. As the advances are paid back, this adds available cash to the general fund balance. The result of these TIF advance repayments in 2020 was a \$1,660,000 increase in the unassigned general fund balance.

Second, federal CARES funding for COVID-19 relief expenses also played a significant role in generating the surplus. Approximately \$1.3 million of these grant funds were able to be used pay to for public health and public safety personnel costs which replaced the budgeted general fund spending.

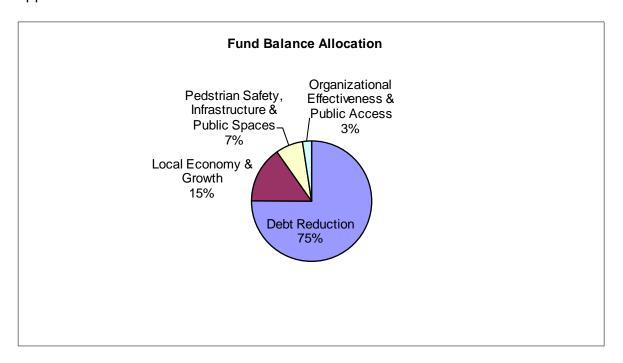
Third, overall health care claims costs and expenses were down in 2020 which generated approximately \$850,000 in savings to the general fund.

Finally, on the revenue side, the City received approximately \$850,000 of grant funds from FEMA and the State of Wisconsin in 2020 as reimbursement for storm damage cleanup costs from storms in prior years. This revenue was not included in the 2020 Budget since the approved amount and timing for receiving these funds were unknown, and extremely difficult to predict, at the time of budget preparation.

### Application of the Policy

Applying the policy to the adjusted excess fund balance results in approximately \$3,840,000 (75%) being designated to be used to reduce long-term liabilities and \$1,275,000 (25%) subject to the recommendation of the Finance Committee.

Per discussion with staff, we are respectfully requesting the Finance Committee's approval to allocate the excess fund balance as follows:



Debt Reduction	\$3,840,000
Local Economy & Growth	
Brand Study	\$ 50,000
Brand Study Implementation	\$ 450,000
Industrial Park Land Acquisition	\$ 250,000
Total Local Economy & Growth	\$ 750,000
Pedestrian Safety, Infrastructure Maintenance & Public Spaces	
Enhanced Crosswalks	\$ 100,000
Green Dot Sidewalk Program	\$ 75,000
Parks – Jones Park Shade & Acoustical Improvements	\$ 200,000
Total Pedestrian Safety, Infrastructure Maint. & Public Spaces	\$ 375,000

Organizational Effectiveness & Public Access	
Council Chambers AV Upgrades	\$ 65,000
Council Chambers Hearing Loop	\$ 10,000
Economic Development Study	\$ 25,000
Data Analyst Fellow	\$ 50,000
Total Organizational Effectiveness & Public Access	\$ 150,000
Total General Fund Allocation	\$5,115,000

Director Saucerman will work with the City's financial advisor to determine the most cost-effective use of the remaining \$3,840,000 slated for debt reduction (either call any eligible existing debt or reduce the 2022 borrowing package).

If you have any questions on these requests, feel free to reach out to either Mayor Woodford or Director Saucerman. Thank you for your consideration.



#### **OFFICE OF THE MAYOR**

Jacob A. Woodford 100 North Appleton Street Appleton, Wisconsin 54911 Phone: (920) 832-6400

Email: Mayor@Appleton.org

**TO:** Common Council

FROM: Mayor Jacob A. Woodford

**DATE:** July 15, 2021

**RE:** Response to Resolution 9-R-21 Transportation Utility Study

Resolution 9-R-21 regarding commissioning a Transportation Utility Study was introduced by Alders Firkus and Doran at the July 7 meeting of the Appleton Common Council. The Chair of that meeting, Council President Reed, referred the item to the Mayor's Office for review. This memo responds to that referral and offers recommendations to the Council to accomplish the underlying objective of the Resolution.

While the Resolution's focus is on the allocation of resources for a study, one might argue that the intent of the document is actually to direct the administration to commission a Transportation Utility Study. As written and plainly read, the Resolution specifies a process for the identification of resources, however, it does not actually authorize or direct the commissioning of a study. Furthermore, as advised by the Legal Services Department, the development of the Executive Budget is a responsibility reserved for the Mayor and not subject to the direction of the Council. Essentially, this renders the current Resolution's direction as advisory in nature.

The Council might also consider the matter of timing with the approach specified in the Resolution. Should the Council decide to wait for the 2022 Budget and Service Plan to authorize a Transportation Utility Study and appropriate the funds, the study will not commence until fairly well into 2022.

As it turns out, there is an opportunity to fund this Study using excess reserve funds available for allocation per City policy. Recommendations for allocating the excess fund balance were submitted to the Finance Committee at their July 12 meeting. One possibility would be for those recommendations to be amended by the Council to include funding for a Transportation Utility Study. Otherwise, a budget appropriation will necessitate offsetting operational cuts elsewhere to accommodate.

Questions have been raised regarding the potential cost of conducting a Transportation Utility Study. Staff has reviewed similar projects in our area and believes \$50,000-75,000 would be an appropriate estimate for the cost of these professional services.

This Resolution remains a legislative matter for the Council to sort out, so the following recommendations are offered respectfully and without expectation:

1. Amend Item 21-0946 from Finance Committee regarding the excess reserve fund balance allocation, reducing the allocation for enhanced crosswalks by \$50,000, the allocation for Parks by \$25,000, and creating a new line under Pedestrian Safety, Infrastructure Maintenance, & Public Spaces for Transportation Utility Study in the amount of \$75,000.

#### 2. Amend Resolution 9-R-21 as follows:

Therefore, be it resolved that the City of Appleton commission a study with a qualified firm to determine the feasibility of creating a transportation utility for the city of Appleton that would assess a fee primarily to be used to assist in funding street maintenance projects, but may also be used as a source of funds for other transportation services, not including operational expenses such as snow removal or street sweeping;

Taken together, these actions would enable the administration to address the intent of the Resolution.



PARKS, RECREATION & FACILITIES MANAGEMENT

Dean R. Gazza, Director

1819 East Witzke Boulevard Appleton, Wisconsin 54911-8401 (920) 832-5572 FAX (920) 993-3103 Email - dean.gazza@appleton.org

TO: Finance Committee

FROM: Dean R. Gazza

DATE: 7/12/2021

RE: Action: Award the "2021 Water Treatment Facility Fire Alarm Project" to Faith

Technologies, Inc. in the amount of \$51,227.88 with a contingency of \$10,000 for

a project total not to exceed \$61,227.88

The 2021 Capital Improvement Plan includes \$100,000 to install a new fire protection system at the Water Treatment Facility. Of that amount, \$19,320 has been utilized for professional services, leaving a balance of \$80,680 for construction. The existing system is at the end of its useful life. The project includes replacing the existing fire protection system with a new system that meets the current city standards.

The bids were received as follows:

Faith Technologies, Inc.\$51,227.88Van Ert Electric, Inc.\$55,361.00VOE Power and Systems, LLC.\$58,770.00

Our consulting engineer has written the City of Appleton a formal letter of recommendation to award the contract to Faith Technologies, Inc. The Parks, Recreation, and Facilities Management Department has also reviewed the bids and is in agreement with the engineer's recommendation. Therefore, we recommend awarding the contract to Faith Technologies, Inc. in the amount of \$51,227.88 plus a contingency of \$10,000 only to be utilized as needed.

Please contact me at 832-5572 or at dean.gazza@appleton.org with any questions.

#### #9-R-21

### Transportation Utility Study Resolution

Authors/Cosponsors: Brad Firkus, District 3 and Chad Doran, District 15

Submitted on: July 7, 2021 Referred To: Mayor's Office

Whereas our transportation system is a utility essential for meeting the needs of residents of our community; and

Whereas the wheel tax has declined in share of how much of our road reconstruction projects it is able to fund, leaving us to either consider eventually increasing the wheel tax, finding an alternative to the wheel tax, or to live with the decreasing impact of the wheel tax on our road reconstruction project; and

Whereas alternative methods to the wheel tax of providing funding for our transportation system exists and are worth exploring; and

Whereas among these alternatives, the establishment of a transportation utility acknowledges explicitly that our transportation system is in fact a public utility and expands upon the idea behind the wheel tax which sought to find a more equitable sharing of funding to care for our transportation system than the funding mechanism that preceded it; and

Whereas by levying a quarterly fee on properties within the city of Appleton based on the type of property and the number of trips generated by that type of property, per statistics compiled by most recent edition of the Institute of Transportation Engineers's Trip Generation Manual rather than basing fee amounts on the number of registered vehicles are kept at a particular property, we can accomplish a more equitably funded transportation system;

Therefore, be it resolved that the City of Appleton include in the 2022 executive budget funds for the Department of Public Works to work with a consulting firm to determine the feasibility of creating a transportation utility for the city of Appleton that would assess a fee primarily to be used to assist in funding street maintenance projects, but may also be used as source of funds for other transportation services, not including operational expenses such as snow removal or street sweeping;

Be it further resolved, the wheel tax shall be eliminated should a transportation utility be established for the city of Appleton.

#### For further references:

Funding Streets Through Transportation Utility Fees - League of Wisconsin Municipalities: <a href="https://www.lwm-info.org/DocumentCenter/View/4060/Funding-Streets-through-Transportation-Utility-Fees--final-61620">https://www.lwm-info.org/DocumentCenter/View/4060/Funding-Streets-through-Transportation-Utility-Fees--final-61620</a>

Trip Generation, 10th Edition - Institute of Transportation Engineers:

 $\underline{https://www.ite.org/technical-resources/topics/trip-and-parking-generation/trip-generation-10th-edition-formats/}$ 



#### **OFFICE OF THE MAYOR**

Jacob A. Woodford 100 North Appleton Street Appleton, Wisconsin 54911 Phone: (920) 832-6400

Email: Mayor@Appleton.org

**TO:** Common Council

FROM: Mayor Jacob A. Woodford

**DATE:** July 15, 2021

**RE:** Response to Resolution 9-R-21 Transportation Utility Study

Resolution 9-R-21 regarding commissioning a Transportation Utility Study was introduced by Alders Firkus and Doran at the July 7 meeting of the Appleton Common Council. The Chair of that meeting, Council President Reed, referred the item to the Mayor's Office for review. This memo responds to that referral and offers recommendations to the Council to accomplish the underlying objective of the Resolution.

While the Resolution's focus is on the allocation of resources for a study, one might argue that the intent of the document is actually to direct the administration to commission a Transportation Utility Study. As written and plainly read, the Resolution specifies a process for the identification of resources, however, it does not actually authorize or direct the commissioning of a study. Furthermore, as advised by the Legal Services Department, the development of the Executive Budget is a responsibility reserved for the Mayor and not subject to the direction of the Council. Essentially, this renders the current Resolution's direction as advisory in nature.

The Council might also consider the matter of timing with the approach specified in the Resolution. Should the Council decide to wait for the 2022 Budget and Service Plan to authorize a Transportation Utility Study and appropriate the funds, the study will not commence until fairly well into 2022.

As it turns out, there is an opportunity to fund this Study using excess reserve funds available for allocation per City policy. Recommendations for allocating the excess fund balance were submitted to the Finance Committee at their July 12 meeting. One possibility would be for those recommendations to be amended by the Council to include funding for a Transportation Utility Study. Otherwise, a budget appropriation will necessitate offsetting operational cuts elsewhere to accommodate.

Questions have been raised regarding the potential cost of conducting a Transportation Utility Study. Staff has reviewed similar projects in our area and believes \$50,000-75,000 would be an appropriate estimate for the cost of these professional services.

This Resolution remains a legislative matter for the Council to sort out, so the following recommendations are offered respectfully and without expectation:

1. Amend Item 21-0946 from Finance Committee regarding the excess reserve fund balance allocation, reducing the allocation for enhanced crosswalks by \$50,000, the allocation for Parks by \$25,000, and creating a new line under Pedestrian Safety, Infrastructure Maintenance, & Public Spaces for Transportation Utility Study in the amount of \$75,000.

#### 2. Amend Resolution 9-R-21 as follows:

Therefore, be it resolved that the City of Appleton commission a study with a qualified firm to determine the feasibility of creating a transportation utility for the city of Appleton that would assess a fee primarily to be used to assist in funding street maintenance projects, but may also be used as a source of funds for other transportation services, not including operational expenses such as snow removal or street sweeping;

Taken together, these actions would enable the administration to address the intent of the Resolution.



PARKS, RECREATION & FACILITIES MANAGEMENT

Dean R. Gazza, Director

1819 East Witzke Boulevard Appleton, Wisconsin 54911-8401 (920) 832-5572 FAX (920) 993-3103 Email - dean.gazza@appleton.org

TO: Finance Committee

FROM: Dean R. Gazza

DATE: 7/26/2021

RE: Action Item: Request to accept a grant from Mary Beth Nienhaus in the amount of

\$500,000 for the construction a pickleball complex at Telulah Park.

Mary Beth Nienhaus has generously offered to donate the funding to build a pickleball complex at Telulah Park. Ms. Nienhaus is a resident of Appleton and a long term advocate for physical education. During 2021, the Capital Improvement Plan included funding to design this pickleball complex, but no monies were allocated for the actual construction. Mary Beth has offered to pay up to \$500,000 towards the construction over a 5-year period. Construction of the pickleball complex would occur in 2022.

The pickleball complex would officially be named the "Mary Beth Neinhaus Pickleball Complex" for the life of the existing courts. The naming rights would terminate at such a time the courts would need replacement or twenty (20) years, whichever comes first.

Pickleball is one of the fastest growing sports in our area and also is the most requested amenities over the last five years. Appleton currently has no official pickleball courts and this will be a great addition to our parks and programming.

It was our department's hope that we would able to build this complex in 2023, but with numerous priorities for funding it looked likely that this would be deferred. This donation allows our original plans to be completed and requires no tax payer funding.

The Parks, Recreation and Facilities Management Department requests your support to approve this grant. Our department would be honored to name this pickleball complex after Mary Beth Neinhaus for her support of the community.

Please contact me at 832-5572 or at dean.gazza@appleton.org with any questions.



# PARKS, RECREATION & FACILITIES MANAGEMENT

### Dean R. Gazza, Director

1819 East Witzke Boulevard Appleton, Wisconsin 54911-8401 (920) 832-5572 FAX (920) 993-3103 Email - dean.gazza@appleton.org

TO: Finance Committee

FROM: Dean R. Gazza, Director of Parks, Recreation and Facilities Management

DATE: 7/26/2021

RE: Action: Request approval of Change Order #1 for Contract 42-21 for the 2021 Parks

Hardscapes Project – AMP Parking Lot #3 Reconstruction Project for installing Engineered Base Stabilizer (EBS) and drain tile in the amount of \$60,947.45 resulting in an increase of the contingency from \$50,000 to \$60,947.45 and an

increase to the overall contract amount of \$10,947.45.

This change order is to add Engineered Base Stabilizer (EBS) and drain tile to the subbase of the AMP Parking Lot #3 reconstruction project. During the design for parking lot reconstruction, several soil borings were completed, and the parking lot design was based off of these soil borings. However, the soil borings only provide a very small representation of the overall surface area of the project. During the subgrade excavation, several large areas were uncovered that contained very poor saturated soils with visual confirmation of subsurface water flow. The areas with the poor soils were over excavated and EBS was installed. Drain tile was then installed to direct the subsurface flow of water into the biofilter.

Please feel free to contact me at 832-5572 with any questions, or by email at dean.gazza@appleton.org.

NAME OF CEMETERY:  LOCATION OF CEMETERY:		CEMETERY:	Riverside Cemetery	
		OF CEMETERY:	714 N. Owaissa Street, Appleton, WI 54911	
CON	ГАСТ	PERSON:	(Street/Road Address and Town, Village or City) LeAnne Plumb	
(If questions regarding this submittal)			(Name) (Phone)	
1.			a lot purchase in your cemetery?  erpetual care agreement)  YES	ON
2.		1,0		
۷.	nowi	nany of the veteran grav	ves <b>DO NOT</b> include a perpetual care agreement?	
3.	If perp	petual care is not include	ed, is care cost charged to all grave lot owners? YES	40
	1.	*Cost per grave upkee (Eligible costs divided	ep per grave lot \$\\\\\\\\\\\\\\\\\\\\\\\\\\\\\\\\\\\\	
	2.	Number of soldier's g (Including spouses & women	graves not covered under perpetual care X 603 603 603 603 603 603 603 603 603 603	
	3.	Requested reimbursab	ble expense for care of soldier's graves a's auxiliary)  \$_6030.00	
	4.	Did you provide an up	o-dated listing of the veteran's names?  Yes X  No	Marine Marine
and ss receiv	keep an 157.11( ing prop It is fu	d care of each grave is \$(7)(b), and is no more the care.  Therefore the care is the care	Cemetery Association, hereby certify \$\frac{10.00}{\text{s}}\$, that the assessment is in compliance with ss 157.11(7) than the charge made for the care of other graves, and that such graves able care of said graves has not been provided by perpetual care, pri as not been collected as part of the funeral expenses, or otherwise.	()(a), s are
7 – 2	21-202	21 Ch.	ris Hartwig	
	Date		Cemetery Association President	
		Ch	arles Siekman	
		×	Cemetery Association Secretary	
		Ma	rk Savides	
		<u>-</u>	Cemetery Association Treasurer	
At a	ragular	masting of the Toyre	William City of	1
At a	regular	meeting of the Town	the above charges were approved for payment.	d on
		Municipal Clerk	Date	
			Date:	
Send (	Check to	o:		
		<u> </u>		

<sup>\*</sup>Cost includes maintenance of grave and tombstone; i.e. grass cutting, weed trimming, leveling of tombstone.

## VETERANS JULY 2020-JUNE 2021

- 1. Valerie M. Lewis Block M (GAR): Lot 81: Grave #183 July 18, 2020
- 2. Michael J. Bourassa Block M (GAR): Lot 65: Grave #148 July 24, 2020
- 3. Robert P. Watry Block 3: Lot 23: Grave #1 August 6, 2020
- 4. Dennis Blom Block H: Lot 39: Grave #10 August 17, 2020
- 5. Bruce La Count Block 12: Lot 69: Grave #3-A August 19, 2020
- 6. Stephen J. Heil Block U: Lot 2: Grave #11-A August 23, 2020
- 7. Michael J. Bennett Block M (GAR): Lot 81: Grave #185-A August 27, 2020
- 8. Sharon K. Skeens Block 31: Lot 32: Grave #1 September 2, 2020
- 9. Eldon "Bud" N. Prentice, Jr. Maus South: Elev 202: Level 8-G September 9, 2020
- 10. Dan C. Sparks Block M (GAR); Lot 47: Grave #104 September 11, 2020
- 11. David A. Sell Block P: Lot 38: Grave #10 September 15, 2020
- 12. David W. Plank Block 15: Lot 20: Grave #10 October 8, 2020
- 13. Ronald G. Kuusisto, Sr. Maus North: Elev 101: Level 1-A October 16, 2020
- 14. Michael C. Dahms Block 27: Lot 32: Grave #3-A November 5, 2020
- 15. Charles H. "Chuck" Carr Block 33: Lot 30: Grave #9-A November 20, 2020
- 16. William A. Hebbring Block O: Lot 82: Grave #8-A November 25, 2020
- 17. Clyde K. Chapman, Jr. Block M(GAR): Lot 49: Grave #158 January 30, 2021
- 18. Robert L. Boughton Block 3: Lot 17: Grave #4 February 15, 2021
- 19. Marvin C. Wrege Block M: Lot 67: Grave #7 February 26,2021
- 20. Kenneth D. Taylor Block M (GAR): Lot 70: Grave #87 May 7, 2021
- 21. Gerald "Jerry" B. Schafelke Block 28: Lot 3: Grave #2-B May 21, 2021
- 22. Edward C. Boyden Block 22: Lot 52: Grave #11-A June 8, 2021
- 23. Thomas L. Walker Block 4: Lot 20: Grave #10-B June 25, 2021

Last Name	First Name	Death Date	Entered	Discharge Date
Priest	James E.	12/28/1861	09/13/1861	12/28/1861
**Knapp	Lonrig B.	01/01/1862	08/20/1861	
Spencer	William E.	09/26/1862	10/01/1862	
Jewett	John D.	11/21/1862	08/26/1862	11/21/1862
Palmer	Samuel	10/08/1863	09/07/1861	10/08/1863
Sykes	Lewis H	05/14/1864		
McKendree	William	08/06/1864	08/06/1864	
**Puffer	John I.	12/12/1864		
Sproat	William	08/20/1867	06/28/1861	03/15/1864
Reckard	J. Marion	10/01/1868	01/06/1863	10/06/1863
Baer	John J. Rev	12/07/1872		
White	Lyman L.	03/17/1873	06/28/1861	07/15/1864
Oppel	John W.	09/20/1873		
Pomeroy	Henry, Lt. Col.	02/29/1876	11/01/1861	02/11/1864
Ryan	Samuel Sr.	04/12/1876		
Russell	Charles	04/09/1877		
Whitman	John George	09/28/1877	04/22/1861	04/14/1863
Dwy	Wilson	02/16/1878		
Turner	Henry Capt.	01/01/1879		03/19/1865
Leimer	Charles	01/27/1879		06/08/1865
Conkey	Theodore	03/17/1880		10/27/1865
Dane	Peter E.	08/09/1880	08/11/1862	06/30/1865
Wallace	Mrs. Robert	12/29/1880		
Gilson	Samuel H.	04/17/1881		07/05/1862
Borchers	Fred J.F.	07/28/1881	01/24/1862	02/17/1865
Johnston	William Col.	09/02/1881		
Benoit	Louis N	11/09/1881		09/16/1864
Wettengel	Fredrick William	04/24/1882	• •	08/21/1861
Eggleston	George D.	06/06/1882		06/09/1865
Appleton	John		11/27/1863	
Soper	Amasa	02/12/1883	• •	09/30/1862
Mason	William A.	02/21/1885	• •	09/29/1865
Steenis	Peter	03/25/1885	06/28/1861	01/23/1864
Claspill	John H. Sr.	06/24/1885		
Blood	E.J.	09/27/1885		12/10/1863
Millheiser	Frank J.	07/13/1886		06/10/1865
Schmelling	Theo.	11/20/1887		12/30/1864
McGrath	Morris D.	12/27/1887	12/30/1861	02/22/1864
Babcock	D. C.	02/04/1888	/ /	
Jones	Henry M.	03/18/1888		10/07/1865
Lansing	Abraham	08/23/1888		05/17/1865
Grupe	Ferdinand	03/25/1889		06/14/1865
Fairbanks	Sylvester	10/26/1889		07/08/1865
Robinson	Andrew N.	01/01/1890		06/26/1862
Kenyon –	Wallace B.	09/25/1890		04/02/1863
Town	Ephram P.	10/20/1890	08/25/1864	06/20/1865

<b>a.</b>	- 6 1-	/ /		
Sheldon	Sanford S.	03/04/1891	04/10/1862	04/10/1865
Trettien	Fredrich	03/19/1891		
Loope	Wm. R. A. Dr.	04/30/1891	10/18/1861	10/19/1864
Myers	George H.	08/01/1891	02/18/1865	08/14/1865
Russell	Abraham	10/14/1891		
**Fuller	Charles A.	12/20/1891		
Tischer	Fredrick	07/08/1893	02/22/1865	08/01/1865
Stiener	John B.	12/06/1893	03/20/1865	07/11/1865
Green	William	01/01/1894	09/03/1861	11/03/1864
Dallas	Laughlin D.	01/01/1894		08/28/1865
**Crouch	Jesse	01/01/1894		06/12/1862
Smith	William H. Corp.	02/04/1894	, ,	. ,
Robinson	Edmond	02/23/1894	08/13/1862	03/15/1864
Acher	Aaron J.	09/08/1894		06/26/1865
Ballard	Jesse	11/09/1894		06/23/1865
Wolfram	Christian	12/01/1894		06/19/1865
Saxton	W. J.	12/20/1894		02/26/1865
Davis	Evan	12/28/1894		07/12/1865
Hayden Dr.	Franklin L.			• •
•		01/01/1895		09/04/1865
Bullock	Lovell	03/26/1895		01/01/1863
Waldo	L.H.	04/06/1895		06/30/1865
Merrill	Wm. Wallace	08/17/1895		09/27/1865
Ming	Samual P.	01/10/1896		07/25/1863
Kirchner	George	03/03/1896		06/27/1865
Reese	Jessie D.	07/16/1896	12/29/1863	
Strong	Henry F.	09/20/1896		04/08/1865
Busse	John	02/25/1897	03/23/1865	07/28/1865
Rohrig	William	07/05/1897	03/03/1862	04/06/1863
VanHeuklon	George	09/24/1897	10/10/1861	10/09/1865
**Kesting	Charles	01/01/1898	02/24/1865	10/31/1865
Crouch	Jesse	02/14/1898		
Gurnee	W.T.	07/20/1898	08/25/1862	08/29/1865
Baer	Charles O.	08/18/1898	04/28/1898	
Franklin	Edward R.	08/22/1898	02/27/1864	06/06/1865
Rethlesberger	John	09/21/1898	10/14/1864	07/14/1864
Ames	Wm. D. Rev.	11/07/1898	06/16/1864	09/24/1864
Gallagher	Frank	11/14/1898	11/21/1863	
Pasch	Robert	01/01/1899		11/10/1898
Verity	William	01/27/1899		06/20/1865
Merrill	Willard (Pvt)	03/25/1899		11/09/1898
Stansbury	Emory	04/02/1899		09/01/1864
Scholz	Gottlieb	05/25/1899		07/18/1865
Weller	William	07/10/1899		07/18/1865
Stroebe	Reinhold	08/06/1899		08/22/1865
Neff	Johann Christen	08/10/1899		01/01/1863
Lahee Capt.	Horace R.	08/14/1899		05/24/1863
Schultz	Ferdinand	08/20/1899	02/22/1865	06/12/1866

K la	la a a a b	00/00/4000	04/44/4063	04/24/4005
Kuehn	Joseph	09/09/1899		• •
Noble	George	11/11/1899	08/11/1862	06/25/1865
Monroe Merrill	James Wilber F.	12/24/1899	02/02/1965	10/02/1005
_	James B.		02/03/1865	
Carey		• •	11/19/1863	10/2//1805
Walters	Walter J.	6/4/1900		
Enos	Truman Fred E.G.	7/28/1900	04/20/1000	11/00/1000
Wagg			04/28/1898	
Logan	Anthony	• •	01/09/1862	
Krueger	Carl F.		10/01/1864	
Brainard	A. K.		08/15/1864	· ·
Cooley	T. F.		01/04/1864	
Kimball	Nelson W.		10/21/1864	
White	Edwin R.		02/12/1864	
Baker	John S.		08/13/1862	06/08/1865
Humphrey	John	9/19/1901	04/20/4000	11/00/1000
Stegamann	William L.		04/28/1898	
Burmeister	Fredrick C.		12/28/1864	
Weimar	Edmund G. Ed	• •	10/14/1861	• •
Reese	Thomas		08/21/1862	
Gehring	Gottlieb	• •	09/03/1864	• •
Aspinall	Alfred		01/03/1862	
Hyde	Capt. Welcome		02/28/1862	• •
Wheeler	Samuel S.		09/17/1861	
Arnold	Fredrich		10/01/1864	
Packard	Strong C.		08/27/1864	
Cavert	Charles	• •	02/20/1864	05/27/1865
Lawe	Ransom Fredrich	2/17/1904	01/21/1965	00/04/1965
Purath		• •	01/31/1865	
Hanson	Jens		11/27/1863	
Brockman	Fred		03/09/1865	
Lemke	Fred		12/18/1861	· ·
Eick	Earl C.			11/09/1898
Cate	Alden G.		12/28/1861	08/09/1865
Johnston	George C.	6/23/1906		00/22/4005
Clark	Norman B.		12/24/1864	
Reeve	James T. (Theo)			06/08/1865
Randall	Rier H.		07/11/1861	09/2//1861
Patten	Lyman Beecher	1/18/1907		07/40/4065
Lohrenz	Wm.	• •	10/01/1864	• •
Ryan	Sam L. Jr.		02/18/1862	
Galpin	Harold		08/15/1862	
Matschke	Fred			07/03/1865
Bedell	John W		01/08/1862	
Kenyon	William		03/23/1865	
Brady	Henry			07/03/1865
Edwards	Nathaniel M.	//20/1908	04/17/1861	06/05/1865

Cole	Charles M.	12/9/1908
Scott	Ira C.	6/11/1909 10/10/1864 07/19/1865
Pearson	Silas	9/7/1909 08/04/1862 01/01/1863
Shepherd	Sewell	9/26/1909 08/31/1864 06/26/1865
Ochsner	Friedrich	12/15/1909 03/04/1865 08/29/1865
Patton	Worthington	12/22/1909 06/28/1861 07/15/1864
Lee	Rufus V.	1/1/1910 10/21/1861 07/23/1862
Weimar	Fredrick K.	1/11/1910 12/31/1861 12/04/1863
Hopkins	Charles W	2/14/1910 08/08/1864 07/17/1865
Stillman	David B.	3/17/1910 08/30/1864 06/20/1865
Artis	Horace	6/11/1910
Sauberlich	Henry	7/25/1910 09/28/1864 07/19/1865
Wing	Ebenezer	8/20/1910 08/27/1864 06/02/1865
Nueman	Fredrich J.	9/23/1910 08/14/1862 06/13/1865
Matthes	John	10/13/1910 12/20/1864 08/26/1865
Decker	Elmer Ford	1/1/1911
Stevens	Charles A.	1/1/1911 04/13/1865 04/22/1865
Randall	Levi	2/7/1911 07/16/1861 09/27/1861
Godfrey	James W.	5/31/1911
Paddock	Oscar	7/13/1911 09/02/1864 06/23/1865
Blackwood	Josiah E	8/16/1911 01/23/1863 10/01/1865
Kanouse	Ralph E	8/29/1911 04/28/1898 11/09/1898
Sherriff	Robert	1/1/1912 08/28/1864 06/20/1865
Schmidt	John F.	3/23/1912 09/20/1864 07/02/1865
Herrman	Nicholas	6/14/1912 10/13/1864
Fransway	Charles	7/24/1912 02/17/1865 02/19/1866
Joyce	Thomas	1/1/1913 03/01/1865 05/26/1865
Bullock	Alonzo	1/14/1913 08/08/1862 06/23/1865
Hoefer	Fred William	2/28/1913 01/18/1864 10/27/1865
Elmore	Joseph Miles	6/20/1913
Hall	Albert A	8/6/1913 05/17/1861 08/21/1861
Holmes	Wesley	10/18/1913 10/23/1861 06/14/1865
Wiegand	William	1/21/1914 03/27/1864 07/26/1865
Waedel	Fredrich	2/25/1914 08/14/1862 01/10/1865
Bullock	Loring B.	3/25/1914 11/23/1863 05/19/1865
Brownell	Tellinghast	4/20/1914 07/30/1862 05/30/1865
Sloane	Henry C.	1/14/1915 03/18/1865 02/19/1866
Bomier	Godrey Vet.	4/6/1915 05/27/1864 09/23/1864
Jones	William H.	8/24/1915 03/08/1864 07/18/1865
Stewart	Issac N.	12/6/1915 09/23/1864 06/26/1865
Cleggett	William	5/20/1916
Hilfert	Charles H	6/21/1916 05/29/1862 01/31/1863
Holmes	Ira J. S.	7/22/1916 07/31/1862 01/18/1863
Morgan	Nathan Evan Co.	10/10/1916 04/28/1898 11/15/1898
Bushey	George P.	1/1/1917 11/12/1863 07/20/1865
Miller	George F.	1/15/1917 1/15/1917
Ryan	David J.	1/30/1917 08/05/1862 03/21/1863

Olmstead	Lamar	3/5/1917	09/07/1861	03/21/1865
Dite	Ferdinand	4/17/1917	01/18/1864	07/10/1866
Warner	Charles H.	4/22/1917	08/15/1862	06/08/1865
Stowe	Dennis Gilbert	6/23/1917	08/31/1864	07/06/1865
Maas	Ernest	8/5/1917	03/18/1864	07/01/1865
Sheldon	George S.	8/14/1917	08/12/1862	01/25/1863
Dreyer	Joe	11/25/1917		
Dunn	Thomas C.	1/1/1918		
Snider	Egbert L.	1/1/1918		
Dort	Oscar L	1/9/1918		
Diener	Henry	1/24/1918	09/28/1864	06/30/1865
Bogan	Cylus	2/28/1918	1/18/1918	
Zuehlke	Julius	3/4/1918	09/23/1864	01/03/1864
Breitung	Albert A.	3/26/1918	10/27/1863	05/11/1865
**Brown	Martin	5/19/1918	01/05/1862	08/28/1865
Brown	William M.	7/15/1918		
Schaffelke	William G.	7/15/1918	6/22/1916	7/15/1918
Pierre	Harvey V.	7/15/1918	4/11/1917	7/15/1918
Norenberg	Carl	7/15/1918	8/6/1917	7/15/1918
Hageman	William	7/17/1918	4/6/1918	7/17/1918
Johnston	Everett Oney	7/29/1918		7/29/1918
Heiss	William	7/30/1918	5/19/1915	7/30/1918
Spaude	Louis	9/3/1918		
Feavel	Harvey	10/2/1918	5/25/1918	10/2/1918
Jahnke	Herman A	10/11/1918	12/15/1914	10/11/1918
Neunfeldt	Raymond	10/13/1918	9/4/1918	10/13/1918
Witthuhn	Elmer	10/17/1918	9/3/1918	
Gillespie	William J.	10/22/1918	2/7/1918	10/22/1918
Ogilvie	Andrew	11/8/1918	7/22/1918	11/8/1918
Korte	Arnold H.	11/8/1918		
Wolff	Edwin	11/27/1918	5/25/1918	11/27/1918
Kluess	Raymond	12/1/1918	7/24/1918	
Mather	Willard G.	12/6/1918	10/2/1918	12/6/1918
Rippel	William	4/13/1919	11/10/1862	01/29/1865
Ricker	Andrew	4/19/1919	12/01/1864	10/09/1865
Mitchell	Thomas H.	4/29/1919	05/02/1864	09/23/1864
Nelson	Archie	6/5/1919	5/17/1918	
Friedrick	August C.	9/15/1919	02/27/1865	06/12/1866
Fox	H.D.	2/7/1920	05/18/1861	09/22/1862
Anderson	Cyrus	2/8/1920	5/25/1918	6/3/1919
Thompson	Merrel W.	3/28/1920	9/18/1917	8/4/1919
Buchanan	William	5/14/1920		
Reynolds	Charles C.	8/9/1920	01/05/1864	01/21/1866
Boye	Charles	9/24/1920	08/21/1862	11/28/1864
Marston	J.H. Sr.	10/6/1920		
Popp	Elmer C.	10/8/1920		
Pomeroy	Ralph	1/4/1921	04/28/1898	11/09/1898

Hurd	Henry Harrison	2/3/1921 02/24/1864 06/02/1865
Bilter	Benjamin	3/19/1921 4/10/1917 5/18/1919
Storm	William	5/30/1921 4/25/1918 3/11/1919
Juhnke	John	9/2/1921
VanWyk	Paul	10/30/1921 4/15/1915 5/26/1919
Ingold	Arthur J. Jr.	1/9/1922 10/7/1918 12/21/1918
Zimmerman	John D.	1/10/1922 10/03/1864 07/18/1865
Sanborn	Loran L.	1/29/1922 05/19/1864 09/16/1864
Banker	John A	2/3/1922 08/29/1864 06/27/1865
Will	Herbert	4/27/1922 4/25/1918 3/11/1919
Thompson	Wilber	11/1/1922
Heckert	Herman Sr	1/4/1923 10/04/1864 08/09/1865
Рорр	Conrad	2/16/1923 08/15/1862
Wing	James	3/7/1923 02/27/1864 06/02/1865
Brandner	Joseph	5/11/1923 03/06/1865 08/29/1865
Briggs	Lewis A.	5/23/1923 12/16/1861 07/14/1865
Lake	John R.	7/12/1923 08/13/1862 06/12/1865
Stammer	Clarence	10/10/1923 7/22/1918 2/20/1919
King	James Edward	12/11/1923 01/01/1861
Chamberlian	John H.	1/1/1924 08/24/1864 06/20/1865
Buckland	Comfort Starr	1/10/1924
Miller	George	2/6/1924 11/19/1862 09/08/1863
Kipp	Malcolm	5/13/1924
Riesenweber	Charles	5/18/1924 03/03/1864 08/29/1865
Gass	Fredrich	7/13/1924 11/25/1863 10/23/1865
Fellion	John B.	8/1/1924 08/14/1862 12/16/1862
Tubbs	Byron B.	8/4/1924 09/07/1864 05/26/1865
Stammer	William	8/15/1924 08/14/1862 07/05/1865
Kretschmann	Alfred E.	8/24/1924 12/15/1917 6/27/1919
Wolf	Frank	10/20/1924 10/21/1861 07/16/1865
Gehring	John L.	10/24/1924 08/21/1862 06/12/1865
Anderson	John H. A.	3/10/1925 6/5/1917 8/19/1925
Phillips	Charles Theo.	3/30/1925 6/22/1916 5/16/1919
Lillge	Edwin J.	4/5/1925 9/18/1917 2/27/1920
Kirsch	Nicholaus	4/24/1925 09/17/1861 12/03/1864
Brueggeman	Max	5/5/1925 12/14/1917 8/7/1920
Bentley	Charles	5/20/1925 08/12/1862 06/12/1865
Brown	Benj. F.	6/13/1925 10/23/1864 06/12/1865
Wegner	Reinhardt A.	7/1/1925 4/3/1917 4/25/1919
Storm	Ernest	3/8/1926 7/8/1918 1/17/1919
Barnhart	Samuel H.	3/21/1926 08/16/1864 07/03/1865
Hoffman	Louis	4/7/1926 8/13/1918 12/10/1918
Brettschneider	Elmer J	4/16/1926 4/13/1917 4/3/1919
Ginnow	Walter L.	4/28/1926 4/25/1918 5/20/1919
Brainard	Carlos M.	5/7/1926
Wegner	Albert	5/12/1926 2/8/1918 7/28/1919
Mitchell	Robert S. Dr.	5/17/1926

Radtke	Arthur		9/30/1918	12/20/1918
Koehnke	Henry F. Jr.	8/14/1926		
Simpson	Albert C.		09/03/1864	
Freeman	Hiram Guerney	12/3/1926	09/12/1861	05/10/1865
Rule	Russell	12/24/1926	5/25/1918	9/6/1919
Fox	William T.	1/3/1927		
Rehmer	Charles F.	3/24/1927	7/15/1917	5/16/1919
Gothe	Donald L.	5/17/1927	1/1/1950	1/1/1952
Potter	Ralph Oram	5/17/1927	11/22/1917	7/24/1919
Gutowski	Alexander	12/5/1927	7/3/1917	8/14/1919
Kanouse Dr.	Abijah Wood	5/31/1928	08/24/1864	07/01/1865
Wilson	William	12/17/1928	03/04/1861	08/03/1865
Meidam	Dennis Sr.	12/21/1928	10/07/1864	07/16/1865
Hanchett	James	1/26/1929	07/30/1863	07/03/1865
Kosbab	Richard	2/2/1929	10/24/1918	11/2/1918
Heinemann	Capt. Fred	6/10/1929	09/06/1861	12/04/1864
Goodland	Clark	7/22/1929		
Pohlman	Peter Henry		5/25/1918	
Wilson	George F.		1/15/1918	
Wenzlaff	Richard G.		8/10/1942	
Hedberg	Oscar W	12/22/1929		
Bailey	Frances	1/30/1930		-, ,
Schaefer	Charles F.	3/11/1930		3/4/1903
Spencer	Frank E.	4/7/1930		
Doerfler	Mathias		06/15/1898	• •
Renner	George A.	8/27/1930		
Davis	Thomas Pearson		06/17/1899	
Bethe	Everett Wilson		04/28/1898	
Priest	William Henry		08/07/1862	
Davis	Allen E.	•	03/01/1865	• •
Hancock	Johnson		01/28/1864	
Klitzke	William Carl		4/25/1918	
Goodrich	Bertrand F	• •	04/26/1898	• •
Wilson	Lewis		11/24/1863	
Langstadt	Godfried		01/25/1862	
Verstegen	Michael H.		9/18/1917	
Fulcer	George H.		9/3/1918	• •
Schucknecht	Walter H.		7/18/1918	
Haworth	Edgar (Edworth)	6/30/1931	-	3/20/1313
Schatzman	Frank B.		5/25/1918	5/22/1919
Reetz	Louis F.		7/26/1918	
**Kemp	Charles B.		7/20/1918	
Steinart	William F.		04/21/1862	· ·
				03/10/1003
Galpin	Algernon S.		09/16/1861	7/7/1010
Leman	Angelo L. Frank L.		12/9/1913 08/12/1898	• •
Cole				
Kearn	John	6/8/1933		6/8/1933

Waltman	Frank L.	7/12/1933	5/25/1918	7/18/1919
Fernandez	Albert S.	10/31/1933	3, 23, 1310	7,10,1313
Kasten	Herman B.	11/1/1933	5/15/1918	9/30/1921
Schroeder	Orville H enry		07/14/1818	5/14/1919
Keats	Fenton G.	12/2/1933		
Korte	Fred Wm.	6/2/1934		
Moll	Otto C.	10/27/1934		
Johnson	William K. Dr.	12/2/1934	5/6/1916	12/20/1920
Nichols	Clarence A.	2/16/1935		11/11/1918
Baer	John M. Capt.	1/25/1936		
Schwandt	Gustave C.	6/7/1936	04/28/1898	11/10/1898
Morse	Ernest B.	8/1/1936	6/10/1918	6/27/1919
Krueger	John W.	2/5/1937		
Hoffman	Frank J.	6/22/1937	03/01/1897	
Burkett	Robt. Geo.	7/11/1937	5/22/1918	9/30/1921
Meidam	Stephen	7/15/1937		
Nohr	Louis F.	8/25/1937	10/19/1918	12/18/1918
Gillett	Irving E.	11/29/1937	06/30/1898	02/28/1899
Kibbie	Fred William	4/7/1938	5/15/1918	1/15/1919
Van Heuklon	James	8/11/1938	10/12/1861	07/21/1862
Mory	Arthur E.	9/5/1938	2/12/1917	5/5/1919
Adjet	William	11/1/1938	6/2/1917	9/9/1919
Brown	Charles F.	11/11/1938	05/02/1863	05/29/1865
Pauls	Roy	12/14/1938		
Marston	Joseph Hilton	• •	12/14/1942	2/16/1946
Thompson	William E.	3/1/1939		
Buske	William		12/16/1896	
Gerdin	Oscar		10/15/1917	
Braeger	Walter		4/26/1918	• •
Pleckman	Frank	8/27/1939		• •
Parker	George J.	8/22/1940		
Lillge	Henry	10/18/1940		• •
Pomeroy Capt.	Hugh		04/28/1898	
Gosha	Charles	• •	12/28/1863	08/23/1865
Becker	Deane S.	2/17/1941		
Wilpolt	Louis	5/1/1941		- 4 4
Mead	Leonard William	11/3/1941		• •
Kranzusch	Arthur C.	1/24/1942		•
Radtke	Ferdinand	• •	04/08/1898	· ·
Bauer	Anson J.	4/30/1942	-	
Kruse	George T.	5/6/1942		
Mory	Harry E.	6/21/1942		
Ganzen	Paul	• •	04/28/1898	• •
Horn	Rueben R.	1/1/1943	-	• •
Krause	Leo H.	1/1/1943	5/25/1918	8/5/1919
Brewer	James W.	1/21/1943	F /4 2 /4 24 7	10/24/4040
Boyer	C. K.	2/11/1943	5/13/1917	10/31/1919

Risse	Adolph	2/26/1943	7/22/1918	2/20/1919
Hedberg	David N	7/3/1943	6/4/1917	
Ellis	Allen B.	8/17/1943		
Damrow	Eugene E.	10/15/1943		
Younger	Frank B.	10/16/1943		
Gillespie	Ivon Alexander	10/21/1943		
Hansen	John I.	1/26/1944		
Auerswald	Edgar H	2/12/1944	772271310	2,0,1313
Wenzlaff	Richard W.	2/24/1944	8/10/1942	2/24/1944
Zilske	Frank	3/6/1944		2/24/1544
Limpert	John A.	3/21/1944		1/27/1956
Kessler	Robert B.	4/20/1944		· ·
Hammer	James C.	5/15/1944		
Reetz	Walter J.	5/31/1944		
Slattery	Kenneth T. Lt.	6/18/1944		• •
Klause	Oscar	7/21/1944		• •
Clark	Charles Lewis	• •	04/28/1898	· ·
Fredricks	Marvin L.	10/27/1944		
Schwerbel	Ralph C. Lt.	10/27/1944		
Peotter	Franklin H.	5/13/1945		12/25/1944
				0/4/1010
Carpenter	Howard F.	8/14/1945		
Hauert	Alvin	9/29/1945		· ·
Zilkse	Charles H.	12/13/1945		
Rusch	Emery R.	2/20/1946		
Hoffman	Emil C		04/28/1898 8/15/1917	
Schneider	Andrew S.	6/9/1946	2/15/101/	
		• •		
O'Donnell	William J.	6/30/1946	06/24/1898	11/05/1898
O'Donnell Wiese	William J. George	6/30/1946 9/12/1946	06/24/1898 5/25/1918	11/05/1898 2/9/1919
O'Donnell Wiese Fiebelkorn	William J. George William G.	6/30/1946 9/12/1946 10/29/1946	06/24/1898 5/25/1918 10/15/1940	11/05/1898 2/9/1919 7/15/1945
O'Donnell Wiese Fiebelkorn Hanson	William J. George William G. George	6/30/1946 9/12/1946 10/29/1946 11/23/1946	06/24/1898 5/25/1918 10/15/1940 7/22/1918	11/05/1898 2/9/1919 7/15/1945 2/7/1919
O'Donnell Wiese Fiebelkorn Hanson Reffke	William J. George William G. George Forrest G.	6/30/1946 9/12/1946 10/29/1946 11/23/1946 12/8/1946	06/24/1898 5/25/1918 10/15/1940 7/22/1918 7/27/1944	11/05/1898 2/9/1919 7/15/1945 2/7/1919 6/23/1946
O'Donnell Wiese Fiebelkorn Hanson Reffke Nickasch	William J. George William G. George Forrest G. Ruben	6/30/1946 9/12/1946 10/29/1946 11/23/1946 12/8/1946 12/31/1946	06/24/1898 5/25/1918 10/15/1940 7/22/1918 7/27/1944 5/30/1918	11/05/1898 2/9/1919 7/15/1945 2/7/1919 6/23/1946 9/30/1921
O'Donnell Wiese Fiebelkorn Hanson Reffke Nickasch Wojahn	William J. George William G. George Forrest G. Ruben Henry	6/30/1946 9/12/1946 10/29/1946 11/23/1946 12/8/1946 12/31/1946 3/1/1947	06/24/1898 5/25/1918 10/15/1940 7/22/1918 7/27/1944 5/30/1918 7/8/1918	11/05/1898 2/9/1919 7/15/1945 2/7/1919 6/23/1946 9/30/1921 3/13/1919
O'Donnell Wiese Fiebelkorn Hanson Reffke Nickasch Wojahn Bauer	William J. George William G. George Forrest G. Ruben Henry Fred	6/30/1946 9/12/1946 10/29/1946 11/23/1946 12/8/1946 12/31/1946 3/1/1947 4/12/1947	06/24/1898 5/25/1918 10/15/1940 7/22/1918 7/27/1944 5/30/1918 7/8/1918 9/5/1917	11/05/1898 2/9/1919 7/15/1945 2/7/1919 6/23/1946 9/30/1921 3/13/1919 3/21/1919
O'Donnell Wiese Fiebelkorn Hanson Reffke Nickasch Wojahn Bauer Brain	William J. George William G. George Forrest G. Ruben Henry Fred Thomas	6/30/1946 9/12/1946 10/29/1946 11/23/1946 12/8/1946 12/31/1946 3/1/1947 4/12/1947 5/27/1947	06/24/1898 5/25/1918 10/15/1940 7/22/1918 7/27/1944 5/30/1918 7/8/1918 9/5/1917 3/30/1942	11/05/1898 2/9/1919 7/15/1945 2/7/1919 6/23/1946 9/30/1921 3/13/1919 3/21/1919 3/31/1944
O'Donnell Wiese Fiebelkorn Hanson Reffke Nickasch Wojahn Bauer Brain Rehfeldt	William J. George William G. George Forrest G. Ruben Henry Fred Thomas Rudolph	6/30/1946 9/12/1946 10/29/1946 11/23/1946 12/8/1946 12/31/1947 4/12/1947 5/27/1947 12/3/1947	06/24/1898 5/25/1918 10/15/1940 7/22/1918 7/27/1944 5/30/1918 7/8/1918 9/5/1917 3/30/1942 4/25/1918	11/05/1898 2/9/1919 7/15/1945 2/7/1919 6/23/1946 9/30/1921 3/13/1919 3/21/1919 3/31/1944 6/1/1919
O'Donnell Wiese Fiebelkorn Hanson Reffke Nickasch Wojahn Bauer Brain Rehfeldt Helm	William J. George William G. George Forrest G. Ruben Henry Fred Thomas Rudolph Oscar W.	6/30/1946 9/12/1946 10/29/1946 11/23/1946 12/8/1946 12/31/1946 3/1/1947 4/12/1947 5/27/1947 12/3/1947 12/18/1947	06/24/1898 5/25/1918 10/15/1940 7/22/1918 7/27/1944 5/30/1918 7/8/1917 3/30/1942 4/25/1918 6/15/1918	11/05/1898 2/9/1919 7/15/1945 2/7/1919 6/23/1946 9/30/1921 3/13/1919 3/21/1919 3/31/1944 6/1/1919 6/14/1919
O'Donnell Wiese Fiebelkorn Hanson Reffke Nickasch Wojahn Bauer Brain Rehfeldt	William J. George William G. George Forrest G. Ruben Henry Fred Thomas Rudolph Oscar W. Floyd A	6/30/1946 9/12/1946 10/29/1946 11/23/1946 12/8/1946 12/31/1947 4/12/1947 5/27/1947 12/3/1947 12/18/1947 2/6/1948	06/24/1898 5/25/1918 10/15/1940 7/22/1918 7/27/1944 5/30/1918 7/8/1918 9/5/1917 3/30/1942 4/25/1918 6/15/1918 3/27/1944	11/05/1898 2/9/1919 7/15/1945 2/7/1919 6/23/1946 9/30/1921 3/13/1919 3/21/1919 3/31/1944 6/1/1919 6/14/1919 1/8/1947
O'Donnell Wiese Fiebelkorn Hanson Reffke Nickasch Wojahn Bauer Brain Rehfeldt Helm Hill Kuehmsted	William J. George William G. George Forrest G. Ruben Henry Fred Thomas Rudolph Oscar W. Floyd A Arthur O.	6/30/1946 9/12/1946 10/29/1946 11/23/1946 12/8/1946 12/31/1946 3/1/1947 4/12/1947 5/27/1947 12/3/1947 12/18/1947 2/6/1948 2/8/1948	06/24/1898 5/25/1918 10/15/1940 7/22/1918 7/27/1944 5/30/1918 7/8/1917 3/30/1942 4/25/1918 6/15/1918 3/27/1944 8/29/1918	11/05/1898 2/9/1919 7/15/1945 2/7/1919 6/23/1946 9/30/1921 3/13/1919 3/21/1919 3/31/1944 6/1/1919 6/14/1919 1/8/1947 12/11/1918
O'Donnell Wiese Fiebelkorn Hanson Reffke Nickasch Wojahn Bauer Brain Rehfeldt Helm Hill	William J. George William G. George Forrest G. Ruben Henry Fred Thomas Rudolph Oscar W. Floyd A	6/30/1946 9/12/1946 10/29/1946 11/23/1946 12/8/1946 12/31/1946 3/1/1947 4/12/1947 5/27/1947 12/3/1947 12/18/1947 2/6/1948 2/8/1948	06/24/1898 5/25/1918 10/15/1940 7/22/1918 7/27/1944 5/30/1918 7/8/1918 9/5/1917 3/30/1942 4/25/1918 6/15/1918 3/27/1944	11/05/1898 2/9/1919 7/15/1945 2/7/1919 6/23/1946 9/30/1921 3/13/1919 3/21/1919 3/31/1944 6/1/1919 6/14/1919 1/8/1947 12/11/1918 10/30/1919
O'Donnell Wiese Fiebelkorn Hanson Reffke Nickasch Wojahn Bauer Brain Rehfeldt Helm Hill Kuehmsted	William J. George William G. George Forrest G. Ruben Henry Fred Thomas Rudolph Oscar W. Floyd A Arthur O.	6/30/1946 9/12/1946 10/29/1946 11/23/1946 12/8/1946 12/31/1946 3/1/1947 4/12/1947 5/27/1947 12/3/1947 12/18/1947 2/6/1948 2/8/1948	06/24/1898 5/25/1918 10/15/1940 7/22/1918 7/27/1944 5/30/1918 7/8/1917 3/30/1942 4/25/1918 6/15/1918 3/27/1944 8/29/1918	11/05/1898 2/9/1919 7/15/1945 2/7/1919 6/23/1946 9/30/1921 3/13/1919 3/21/1919 3/31/1944 6/1/1919 6/14/1919 1/8/1947 12/11/1918 10/30/1919 4/11/1919
O'Donnell Wiese Fiebelkorn Hanson Reffke Nickasch Wojahn Bauer Brain Rehfeldt Helm Hill Kuehmsted Chamberlain	William J. George William G. George Forrest G. Ruben Henry Fred Thomas Rudolph Oscar W. Floyd A Arthur O. Charles W.	6/30/1946 9/12/1946 10/29/1946 11/23/1946 12/8/1946 12/31/1946 3/1/1947 4/12/1947 5/27/1947 12/3/1947 12/18/1947 2/6/1948 2/8/1948 4/4/1948 8/18/1948 11/8/1948	06/24/1898 5/25/1918 10/15/1940 7/22/1918 7/27/1944 5/30/1918 7/8/1917 3/30/1942 4/25/1918 6/15/1918 3/27/1944 8/29/1918 12/13/1913 7/5/1918 12/15/1917	11/05/1898 2/9/1919 7/15/1945 2/7/1919 6/23/1946 9/30/1921 3/13/1919 3/21/1919 3/31/1944 6/1/1919 6/14/1919 1/8/1947 12/11/1918 10/30/1919 4/11/1919 1/27/1919
O'Donnell Wiese Fiebelkorn Hanson Reffke Nickasch Wojahn Bauer Brain Rehfeldt Helm Hill Kuehmsted Chamberlain Mory	William J. George William G. George Forrest G. Ruben Henry Fred Thomas Rudolph Oscar W. Floyd A Arthur O. Charles W. George H.	6/30/1946 9/12/1946 10/29/1946 11/23/1946 12/8/1946 12/31/1946 3/1/1947 4/12/1947 5/27/1947 12/3/1947 12/18/1947 2/6/1948 2/8/1948 4/4/1948 8/18/1948	06/24/1898 5/25/1918 10/15/1940 7/22/1918 7/27/1944 5/30/1918 7/8/1917 3/30/1942 4/25/1918 6/15/1918 3/27/1944 8/29/1918 12/13/1913 7/5/1918 12/15/1917	11/05/1898 2/9/1919 7/15/1945 2/7/1919 6/23/1946 9/30/1921 3/13/1919 3/21/1919 3/31/1944 6/1/1919 6/14/1919 1/8/1947 12/11/1918 10/30/1919 4/11/1919 1/27/1919
O'Donnell Wiese Fiebelkorn Hanson Reffke Nickasch Wojahn Bauer Brain Rehfeldt Helm Hill Kuehmsted Chamberlain Mory Olfson	William J. George William G. George Forrest G. Ruben Henry Fred Thomas Rudolph Oscar W. Floyd A Arthur O. Charles W. George H. Walter Irvine	6/30/1946 9/12/1946 10/29/1946 11/23/1946 12/8/1946 12/31/1946 3/1/1947 4/12/1947 5/27/1947 12/3/1947 12/18/1947 2/6/1948 2/8/1948 4/4/1948 8/18/1948 11/8/1948	06/24/1898 5/25/1918 10/15/1940 7/22/1918 7/27/1944 5/30/1918 7/8/1918 9/5/1917 3/30/1942 4/25/1918 6/15/1918 3/27/1944 8/29/1918 12/13/1913 7/5/1918 12/15/1917 11/7/1945	11/05/1898 2/9/1919 7/15/1945 2/7/1919 6/23/1946 9/30/1921 3/13/1919 3/21/1919 3/31/1944 6/1/1919 6/14/1919 1/8/1947 12/11/1918 10/30/1919 4/11/1919 1/27/1919 8/15/1946
O'Donnell Wiese Fiebelkorn Hanson Reffke Nickasch Wojahn Bauer Brain Rehfeldt Helm Hill Kuehmsted Chamberlain Mory Olfson Kuester	William J. George William G. George Forrest G. Ruben Henry Fred Thomas Rudolph Oscar W. Floyd A Arthur O. Charles W. George H. Walter Irvine Donald R.	6/30/1946 9/12/1946 10/29/1946 11/23/1946 12/8/1946 12/31/1946 3/1/1947 4/12/1947 5/27/1947 12/3/1947 12/18/1947 2/6/1948 2/8/1948 4/4/1948 8/18/1948 11/8/1948 11/10/1948	06/24/1898 5/25/1918 10/15/1940 7/22/1918 7/27/1944 5/30/1918 7/8/1917 3/30/1942 4/25/1918 6/15/1918 3/27/1944 8/29/1918 12/13/1913 7/5/1918 12/15/1917 11/7/1945 8/2/1917	11/05/1898 2/9/1919 7/15/1945 2/7/1919 6/23/1946 9/30/1921 3/13/1919 3/21/1919 3/31/1944 6/1/1919 6/14/1919 1/8/1947 12/11/1918 10/30/1919 4/11/1919 1/27/1919 8/15/1946 7/16/1920
O'Donnell Wiese Fiebelkorn Hanson Reffke Nickasch Wojahn Bauer Brain Rehfeldt Helm Hill Kuehmsted Chamberlain Mory Olfson Kuester Thalke	William J. George William G. George Forrest G. Ruben Henry Fred Thomas Rudolph Oscar W. Floyd A Arthur O. Charles W. George H. Walter Irvine Donald R. Charles	6/30/1946 9/12/1946 10/29/1946 11/23/1946 12/8/1946 12/31/1946 3/1/1947 4/12/1947 5/27/1947 12/3/1947 12/18/1947 2/6/1948 2/8/1948 4/4/1948 8/18/1948 11/8/1948 11/10/1948 11/20/1948	06/24/1898 5/25/1918 10/15/1940 7/22/1918 7/27/1944 5/30/1918 7/8/1917 3/30/1942 4/25/1918 6/15/1918 3/27/1944 8/29/1918 12/13/1913 7/5/1918 12/15/1917 11/7/1945 8/2/1917 3/30/1918	11/05/1898 2/9/1919 7/15/1945 2/7/1919 6/23/1946 9/30/1921 3/13/1919 3/21/1919 3/31/1944 6/1/1919 6/14/1919 1/8/1947 12/11/1918 10/30/1919 4/11/1919 1/27/1919 8/15/1946 7/16/1920 6/27/1919
O'Donnell Wiese Fiebelkorn Hanson Reffke Nickasch Wojahn Bauer Brain Rehfeldt Helm Hill Kuehmsted Chamberlain Mory Olfson Kuester Thalke Bessie	William J. George William G. George Forrest G. Ruben Henry Fred Thomas Rudolph Oscar W. Floyd A Arthur O. Charles W. George H. Walter Irvine Donald R. Charles Millard J.	6/30/1946 9/12/1946 10/29/1946 11/23/1946 12/8/1946 12/31/1946 3/1/1947 4/12/1947 5/27/1947 12/3/1947 12/18/1947 2/6/1948 2/8/1948 4/4/1948 8/18/1948 11/8/1948 11/10/1948 11/20/1948 12/11/1948	06/24/1898 5/25/1918 10/15/1940 7/22/1918 7/27/1944 5/30/1918 7/8/1917 3/30/1942 4/25/1918 6/15/1918 3/27/1944 8/29/1918 12/13/1913 7/5/1918 12/15/1917 11/7/1945 8/2/1917 3/30/1918 5/25/1918	11/05/1898 2/9/1919 7/15/1945 2/7/1919 6/23/1946 9/30/1921 3/13/1919 3/21/1919 3/31/1944 6/1/1919 6/14/1919 1/8/1947 12/11/1918 10/30/1919 4/11/1919 1/27/1919 8/15/1946 7/16/1920 6/27/1919 6/1/1919

Graef	Aldor Edward	4/28/1949
Hebbring	William A.	11/19/1949
Zerbel	Aaron	6/23/1950 04/28/1898 11/11/1898
Goodrich	George Robert	6/30/1950
Storch	Carl August	8/16/1950 2/14/1908
Murphy	Daniel	9/7/1950
Heise	Kenneth K	10/27/1950 4/28/1950
Holzer	Leslie F.	11/1/1950 9/7/1917 6/6/1919
Wolf	Edward C.	11/5/1950 5/16/1918 1/10/1919
Hausher	Meta A.	12/29/1950
Ritger	Arthur	1/14/1951 10/29/1918 12/5/1918
Hecht	Albert O	5/18/1951 04/28/1898 11/09/1898
Schneider	Frank	8/14/1951 5/1/1918 6/21/1919
Uebel	Moritz E.	11/1/1951 04/28/1898 11/14/1898
Brinkman	Walter N.	11/24/1951 11/27/1917 6/10/1919
Selig	Edward F.	11/30/1951 7/18/1918 2/7/1919
Whirry	Harvey W.	12/13/1951 5/25/1918 7/21/1919
Daniels Sr.	Charles D.	3/29/1952 06/06/1898 03/31/1899
Santkyul	Henry H.	9/5/1952 8/14/1918 12/12/1918
, Kopenhefer	Ralph B.	12/2/1952 10/14/1898 03/23/1899
Borchardt	Clarence	12/20/1952 7/30/1943 11/30/1945
Stammer	Sheldon	2/17/1953 9/18/1917 8/6/1919
Miller	Roland Norton	4/15/1953 9/3/1918 2/10/1919
Schneider	Thomas H.	5/17/1953 7/11/1945 1/20/1947
Ganzen	Charles H.	6/28/1953 04/28/1898 11/09/1898
Boettcher	Herbert A.	10/14/1953 2/20/1919
Schulz	Harold F	5/14/1954 9/30/1918 12/20/1918
Meidam	Henry R.	5/25/1954 12/17/1943 10/23/1945
Greunke	Emmery A.	6/22/1954 8/1/1919
Lillge	Roy	7/9/1954 5/1/1918 6/30/1919
Asman	Arthur R	8/13/1954 10/21/1918 2/6/1919
Braeger	George	10/14/1954 5/25/1918 1/21/1919
Kruschke	Walter F.	11/16/1954
Schlegel	Harry A.	12/11/1954 5/24/1918 6/21/1919
Peterson	Andrew F.	1/4/1955 04/28/1898 11/09/1898
Glass	Emil	3/5/1955 3/20/1916 8/15/1917
Heins	John T	3/9/1955 4/24/1918 8/13/1919
Pardee	Charles A. Dr.	4/22/1955
Thomas	Earl	5/1/1955 2/26/1918 5/7/1919
Saunders	Henry V.	5/5/1955 9/17/1917 8/13/1919
Eggleston	Raymond L.	7/18/1955 05/16/1898 11/26/1898
Dessel	Joseph	10/17/1955 5/10/1917 5/30/1919
Longworth	Thomas	11/7/1955 6/3/1918 9/30/1921
Behnke	Henry J	12/19/1955 04/28/1898 05/12/1898
McGinnis	Edward J.	1/1/1956 6/12/1918 9/30/1921
Steinert	George h.	3/9/1956 2/20/1918 6/21/1919
Uckerman	Herman	4/20/1956 4/29/1918 5/14/1919

Landry	Thomas W.	6/12/1956	2/6/1943	11/10/1944
Grunst	Otto	6/18/1956	4/29/1918	7/14/1919
Steffen	Clement H.	11/16/1956	4,23,1310	771471313
Luttman	Arthur H.	12/8/1956	12/5/1942	11/14/1944
Krolow	Fred	12/29/1956	5/25/1918	2/24/1919
Brennecke	Henry	1/9/1957	8/14/1918	6/17/1919
Kuether	Frank	2/18/1957	7/23/1918	5/9/1919
Poppe	Frederick W.	2/28/1957	7/22/1918	12/10/1918
Knuth	Fred	3/3/1957	7/22/1918	12/11/1918
Reuss	Clarence W	4/11/1957	11/1/1939	1/30/1942
Pingel	Ernest	4/14/1957	5/25/1918	7/19/1919
Schroeder	George	5/20/1957	7/18/1918	5/16/1919
Limpert	George J.	7/16/1957	8/30/1918	12/24/1918
Voge	John F.	8/2/1957	7/15/1917	6/6/1919
Graef	Lothar G	9/22/1957	6/16/1916	5/22/1919
Horn	Arthur H	11/6/1957	7/22/1918	2/6/1919
Hancock	Edward W	12/14/1957	5/10/1915	8/13/1917
Radick	Michael	12/15/1957	4/23/1918	1/8/1919
Pasch	Reinhold	12/25/1957	5/25/1918	5/30/1919
Gatz	Emil F.	2/19/1958	9/18/1917	5/26/1919
Rawlinson	George R.	3/1/1958	9/3/1918	1/24/1919
Gordon	David O	3/19/1958	6/27/1942	1/6/1945
Schulz	Samuel	3/28/1958		8/30/1919
Koletzke	Max, Sr.	4/28/1958	4/3/1918	12/19/1918
Bonger	Robert (Bert)	4/29/1958	4/2/1918	4/24/1918
Downey	Howard A. Dr.	6/8/1958	1/5/1918	12/14/1918
Haugen	Karl M	8/13/1958	11/19/1917	7/17/1918
Hamilton	Col. H. L.	9/30/1958	3/1/1941	4/30/1956
Saiberlich	Henry A.	10/25/1958	7/24/1943	3/22/1946
Regenfuss	Robert M.	12/22/1958	3/20/1917	5/18/1919
Thompson	Charles M.	•	11/12/1917	3/8/1919
Buxton	Warren O.	5/17/1959		1/1/1944
Gebheim	Alfred A.	6/9/1959		1/17/1945
Hrudka	Ladimier Dr.	6/11/1959		7/31/1918
Humphries Sr.	James W	· · ·	10/30/1943	11/12/1945
Semler	Richard	8/30/1959	9/28/1917	4/23/1919
Boon	Richard Henry	10/24/1959	6/28/1944	11/3/1945
Schafelke	Henry A.	11/6/1959	5/15/1918	1/20/1919
Hameister	Herman E	12/19/1959	4/20/1918	12/27/1918
Schultz	Albert F.	· · ·	06/15/1898	
Puffer	Waldo J.	2/9/1960	1/26/1943	1/7/1946
Parkinson	George	5/11/1960	4/15/1917	3/27/1919
Voigt	Martin W.	7/29/1960	8/14/1918	1/11/1919
Koehnke	Walter H.	9/8/1960	5/24/1918	5/24/1919
Leppla	Harold M Dr.		10/21/1918	12/18/1918
Mielke	Albert	9/28/1960	9/18/1918	9/26/1918
Kruse	Henry Karl	10/22/1960	2/27/1918	3/14/1918
	,	. ,		. ,

Bragg	Wallace J.	1/17/1961	2/28/1942	9/23/1945
Chandler	James C.	4/3/1961	9/24/1942	
	Herbert	• •	12/12/1917	
Hackworthy				6/18/1919
Swiertz	Walter V. Jr	6/2/1961	11/9/1948	
Cleveland	Jay	6/12/1961		
Allan	Dr. Newlin W	6/30/1961	4/7/1917	
Honick	Peter J	7/19/1961	7/18/1918	
Bolton	Ernest L. Dr.	10/17/1961	6/4/1918	
McPheeters	William E. Dr.	1/14/1962		8/5/1919
Essler	Edward W.	1/19/1962	6/25/1943	10/26/1945
Glass	Henry J.	3/30/1962	6/28/1918	1/31/1919
Jones	Newland P.	4/1/1962	6/2/1941	4/11/1946
Schroeder	Milton G.	4/27/1962	1/6/1943	12/27/1945
Hoffman	Willis C	8/3/1962	11/11/1918	11/11/1918
Hoh	Orrin W	8/8/1962	9/16/1942	4/16/1943
McGregor	Roy C.	10/27/1962		
Johnson	Bentley M.	11/19/1962	5/14/1918	9/30/1921
Newell	Braton O.	11/19/1962	08/12/1862	11/19/1862
Peterson	Allen O.	11/19/1962		
Walters	Erie H.	11/25/1962	5/27/1918	7/21/1919
Wenzlaff	Walter C.	12/4/1962	10/22/1918	12/17/1918
Pearson	Charles M.	2/23/1963	10/1/1917	
Schultz	Theodore B.	2/26/1963		
Ellmaker	William G.	3/15/1963	4/21/1917	4/17/1919
Wolff	Helmuth O.	3/27/1963	4/25/1918	9/15/1919
Mayer	Otto J.	6/2/1963	5/3/1918	
Braeger	Clarence A.	6/30/1963	9/18/1917	
Mitchell	William Dean	7/1/1963	4/21/1917	
Zilske	William A	7/10/1963		
Sager	Robert K.	7/26/1963	2/7/1940	9/13/1945
Orbison	Thomas E. Sr.	10/4/1963	2,7,1310	6/13/1919
Sitterson	Cephas B. Jr.	10/19/1963		3/5/1941
Ross	William August		04/28/1898	
Sykes	Richard	• •	04/28/1898	• •
Mueller	Donald W.	11/16/1963	9/10/1941	• •
Wilke				
	Paul C.	11/18/1963		
Wilcox	Russell L.	11/22/1963		
Brockman	Arthur J.	3/2/1964		
Potter	Thomas J. Sr.	3/13/1964	1/24/1949	
Buchanan	James P.	6/11/1964		
Wood	Emmett C.	8/25/1964		
VanHandel	Cornelius J.	9/12/1964	7/14/1945	• •
Hopfensperger	Clarence	9/21/1964		
Youtz	Merrill A. Dr.	9/21/1964		
Glander	Otto C . Sr.	10/27/1964		
Corbett	Kenneth H.	• •	10/14/1918	• •
Sager	William F.	11/29/1964	1/10/1918	7/16/1919

Moore	Ralph D.	12/4/1964	5/29/1917	5/13/1919
Nee	Donald J. Vet.	12/7/1964	4/25/1942	9/22/1945
Sachs	William H.	12/23/1964	7/27/1918	2/7/1919
Schulz	Joseph H.	2/28/1965	5/25/1918	4/3/1919
Stark	John J.	4/8/1965	1/2/1943	10/31/1945
Bosser	Richard	7/2/1965	7/8/1918	2/3/1919
Lahn	Harold C.	7/15/1965	8/6/1960	2/5/1961
Kessler	Floyd R.	7/27/1965	7/15/1917	5/16/1919
Bloomer	John F.	10/25/1965	1/8/1918	4/9/1919
Gaulke	Edward A.	10/28/1965		
Pickering	Clyde Ben""	10/28/1965	5/4/1918	1/11/1919
Kunstman	Frank C.	11/29/1965	2/13/1918	6/21/1919
Bosser	Alfred C.	12/29/1965	8/17/1917	8/12/1919
Whirry	Earl C.	2/8/1966	2/18/1918	5/27/1919
Herzog	Charles V	2/28/1966	9/11/1942	2/14/1946
Hartwig	Albert C	3/14/1966	7/3/1918	12/23/1918
Henk	Ray Sr	3/21/1966	5/9/1917	5/24/1919
Prust	Henry	5/28/1966	5/25/1918	6/17/1919
Herrmann	Rudolph C	7/6/1966	4/3/1917	5/13/1919
Rohm	Elmer R.	8/13/1966	5/10/1915	12/4/1919
		•		
Fellows	Walter W.	10/3/1966	6/11/1917	4/14/1919
Court	John R.	10/22/1966	7/3/1917	5/18/1919
Learned	Lawrence C.	10/27/1966	6/6/4044	40/4/4045
Motiska	Michael	11/20/1966	6/6/1941	12/1/1945
Peske	Fred C.	1/24/1967	5/28/1918	8/27/1919
Stilp	Albert J.	1/29/1967	7/29/1942	11/30/1945
VanHandel	Raymond	2/18/1967	10/27/1942	12/6/1945
Benjamin	Louis V	4/15/1967	7/3/1917	5/10/1919
Engel	Earl E.	6/3/1967	3/1/1916	5/21/1919
Estergaard	Hjalmarnmn	7/23/1967		
Weiss	John H.	8/6/1967	6/19/1916	5/16/1919
Johnston	Alden M.	10/21/1967	8/13/1917	5/10/1919
La Pine	Lewis James	1/22/1968	5/1/1918	6/30/1919
Smith	Lloyd W.	3/22/1968	7/30/1917	8/31/1920
Gartmann	Ervin William	4/1/1968	5/16/1967	3/27/1968
Brauer	Harold W.	4/26/1968	10/18/1940	2/25/1944
McCoy	Donald	4/29/1968	7/8/1942	2/6/1945
Swamp	George N.	7/7/1968	9/26/1942	8/1/1945
Schinke	Robert J.	7/9/1968	4/13/1945	7/25/1946
Buske	Max C.	7/15/1968	5/1/1918	6/23/1919
Spencer	Lyle	8/21/1968	1/14/1943	12/11/1945
Felzer	Theodore W.	8/26/1968	7/18/1918	1/23/1919
Schneider	Elmer Alvin	9/7/1968	2/19/1915	2/5/1918
Atwood	Carroll D	9/25/1968	4/7/1946	1/30/1948
Streck	Otto A.	10/30/1968		, ,
Fraser	Earle J.	12/2/1968	4/2/1917	4/19/1919
Норре	Otto H	12/12/1968	7/8/1918	9/16/1919
	30011	12, 12, 1300	., 0, 1310	5, 10, 1313

Zuehlke	Wm. H.	2/1/1969	04/28/1898	10/18/1898
Glander	Carl A	2/5/1969	7/8/1918	5/17/1919
Bauman	Stanley	3/16/1969		
Sager	Eugene R.	4/30/1969	12/14/1942	9/20/1945
Winslow	Kenelm	5/29/1969	8/30/1918	12/10/1918
Klahorst	Henry H.	5/31/1969	6/14/1918	1/13/1919
Frese	John W	7/23/1969	5/25/1918	2/19/1919
Pierre	John A.	10/10/1969	7/23/1917	1/17/1919
Turkow	Martin	10/15/1969	8/1/1918	12/16/1918
Risse	Rudolph A.	10/21/1969	9/4/1918	3/13/1919
Schroeder	Carl J.	12/9/1969	2/5/1918	1/30/1919
Grapengieser	Earl H.	12/27/1969	6/24/1942	2/13/1943
Boldt	Oscar J.	2/8/1970	7/22/1918	12/13/1918
Guenther	Charles O	2/23/1970	10/2/1917	4/14/1919
Peotter	Walter G.	4/1/1970	5/1/1918	7/3/1919
Lillge	Gordon O.	4/18/1970	2/22/1944	5/8/1946
Liesch	Anton	5/7/1970	5/1/1918	1/3/1919
VanBuskirk	William L.	5/30/1970	12/9/1942	6/18/1946
Bomier	Raymond W.	8/5/1970	8/26/1942	3/20/1943
Jabas	Richard L	10/17/1970	6/20/1946	4/23/1948
Nicholson	Harry	10/20/1970	1/25/1943	6/15/1943
Hess	Reuben	1/8/1971		
Tierney	Gerald E.	2/1/1971	2/15/1955	9/10/1958
Baratell	Willian	2/7/1971	7/22/1918	2/6/1919
Immel	Victor H	2/10/1971	6/17/1941	10/4/1941
Verwey	George	2/15/1971	7/3/1917	5/16/1919
Lastofka	Louis J.	3/4/1971	1/5/1951	12/7/1954
Roth	Ralph G.	3/31/1971	6/11/1942	
Schultz	Walter J.	4/12/1971		
Feavel	Leland	4/30/1971	4/23/1943	3/30/1945
Dietrich	John C.	5/12/1971	12/14/1898	12/14/1899
McGinty	James T.	5/12/1971	4/25/1942	9/7/1945
Playman	Harold L. Dr.	6/15/1971	9/25/1918	12/1/1918
Peterson	Raymond A.	6/17/1971	7/27/1918	2/10/1919
Hoeppner	Fred Jr	7/17/1971	5/25/1918	7/22/1919
Gottschalk	Lida Mae	7/31/1971	4/27/1967	11/11/1970
Purdy	Roy H.	8/9/1971	6/14/1918	1/24/1919
Pond	Charles Sr.	8/29/1971	5/6/1957	2/24/1959
Schmitz	John E.	10/19/1971	5/25/1918	
Reinke	Harry F.	10/23/1971		
Hoerning	Bernard	11/3/1971	7/22/1918	12/13/1918
Voigt	Raymond B	12/14/1971	3/29/1918	
Richter Jr.	Gustave		10/17/1942	• •
Hussner	Helm C	2/22/1972		
Swamer	Bernard	3/14/1972	6/13/1942	
Engler	Carl H.	3/21/1972		
Williams	Kenneth O.	3/31/1972	1/6/1944	8/30/1945
				. ,

Kahler	Charles F.		11/25/1942	3/29/1943
Sauer	Tim A.	6/13/1972	5/2/1918	6/26/1919
Johnson	George E.	6/16/1972	7/25/1918	12/20/1918
Gruenstern	Reinhold, A	7/8/1972	4/11/1941	9/6/1945
Hertzfeldt	Clarence L	7/16/1972	5/29/1943	3/3/1947
Gurnee	David C	7/20/1972	6/13/1945	12/1/1945
Scheil	Clarence	7/28/1972	10/2/1917	2/22/1919
Meyer	Otto F.	9/17/1972	7/22/1918	12/24/1918
Peotter	George E.	9/20/1972	1/30/1918	6/21/1919
Niedzwiecke	Lawrence	10/6/1972	7/24/1940	6/1/1943
Albrecht	Sylvester	10/7/1972	10/10/1942	11/26/1945
Breitzman	Marvin E.	11/23/1972	10/28/1942	6/28/1945
Griem	Jon	11/23/1972		
Grundeman	Erwin	1/1/1973		
Miller	John P.	1/3/1973	5/29/1944	10/12/1945
Reinke	Clifford	1/14/1973	11/20/1942	11/18/1945
Neidhold	Carl D. Dr.	1/15/1973	7/30/1944	8/8/1949
Burmeister	Arthur	3/18/1973	773071344	0/0/1545
Reinke	Roy	5/14/1973	2/17/1942	1/1/1945
Endter	Richard P.	6/3/1973	9/19/1961	9/5/1964
Miles	Samuel W.	6/4/1973	7/15/1942	1/1/1946
		• •		
Wilbur	Wayne W.	7/3/1973	6/24/1916	6/10/1919
Stark	Ernest	11/22/1973	7/26/1918	12/11/1918
Ricker	Arthur P.	12/8/1973	7/22/1918	9/4/1918
Sherman	Irvin C.	12/16/1973	5/31/1917	7/15/1919
Bradford Sr.	Alfred S.	12/29/1973	9/18/1967	9/5/1969
Werner	Rudolph N.	1/30/1974	5/25/1918	5/28/1919
Panfield	Victor	3/22/1974	7/14/1917	5/24/1919
Bucklew	John J	4/1/1974	3/19/1943	11/9/1945
Waldron	Jonathon	4/6/1974	9/15/1942	10/12/1945
Immel	Herbert H		10/10/1942	3/16/1943
Merollo	Daniel J. Jr.	5/27/1974	5/4/1943	11/12/1945
Ramminger	Herbert	6/12/1974	6/21/1942	10/20/1945
Thies	John	7/1/1974	2/22/1944	4/18/1946
Melchert	Donald	7/23/1974	2/2/1943	1/22/1946
Bishop	Arthur J.	8/21/1974	7/22/1918	2/20/1919
Hardacker	Floyd A	9/12/1974	6/15/1918	12/13/1919
Polzin	George W. Dr.	9/27/1974	10/4/1918	12/18/1918
Ehlert	Dennis A.	10/5/1974	10/12/1970	4/19/1972
Bates	Robert G.	11/4/1974	5/3/1948	5/2/1952
Saecker	Austin H.	11/26/1974	5/15/1918	9/30/1921
Steenis	Wilbur H.	12/7/1974	1/23/1945	2/18/1946
Zumach	Irvin W.	1/7/1975	7/1/1918	12/12/1918
Hartsworm	Gerald	1/13/1975	6/13/1941	10/19/1945
Noffke	Sherman C.	4/2/1975	2/22/1944	5/3/1966
Tippet	Earl J	4/20/1975	, , == : .	-1-1
Auterburn	Herbert	6/18/1975	6/11/1943	11/26/1945
		0, 10, 1373	0, 11, 10 10	11,20,13 13

Voeltz	Wayland	8/19/1975		
Hoffmann	Rudolph H	8/30/1975	5/14/1917	10/10/1919
Stoeger	Charles F.	9/11/1975	12/7/1942	10/10/1945
Giuliani	Joseph I.	9/14/1975	12/1/1542	10/10/1545
Herrmann	Robert K	9/21/1975	1/22/1942	6/12/1945
Calnin	Michael H.	11/7/1975	10/30/1951	10/13/1953
Miller	Clarence F.	2/1/1976		1/17/1946
Coulthard	Homer William	2/28/1976	11/8/1942	11/25/1945
Dame	George C.	3/9/1976	7/16/1918	2/18/1919
Bucholtz	Garnet L.	3/17/1976	8/27/1941	11/23/1945
Sairs	George T. Sr.	7/24/1976	3/28/1942	12/11/1945
Johnson	Sigvard L.	8/19/1976	7/24/1942	8/29/1945
Abbott	Leslie C	9/10/1976	5/11/1955	5/10/1957
Smith	Leslie C.	9/11/1976	6/14/1918	6/12/1919
VanHandel	Edward H.	10/25/1976	1/1/1942	12/8/1945
Rule	Clinton B.	1/11/1977	5/25/1918	9/6/1919
Willer	Gene D.	1/11/19//	1/7/1953	1/6/1956
Gloff	John	3/18/1977		3/9/1943
Spaulding			11/24/1942	3/9/1943
	George H.	3/22/1977	4/7/1017	F /10 /1010
Olson	Robert G	6/10/1977	4/7/1917	5/18/1919
Boettcher	Herbert J.	6/17/1977	9/4/1918	2/6/1919
Franke	Douglas G.	7/6/1977	1/22/1970	9/27/2006
Rehlender	Herman F.	8/22/1977	7/22/1918	12/16/1918
Grobe	James M	9/2/1977	1/5/1953	12/25/1954
Frank	Theodore	9/18/1977	6/15/1918	6/23/1919
Scheil	Oscar G. G.	10/18/1977		7/15/1919
Sternagel	Otto P.	10/20/1977	9/18/1917	7/2/1919
Elsner Sr.	Willis W.	10/28/1977		
Brewer	Frank Marshall	10/30/1977	2/18/1942	4/20/1946
Roocks	Erwin F.	11/2/1977		
Dreier	Clarence L.	11/8/1977		12/14/1946
Grobe	Lewis E	1/10/1978	4/29/1918	6/3/1919
Behling	Charles H	1/27/1978	5/27/1942	3/27/1943
Ballard	Harry R	3/7/1978	6/30/1916	7/10/1916
Laabs	Harry	3/10/1978	2/18/1918	4/24/1919
Goldbeck	Charles	3/19/1978	4/1/1918	6/13/1919
LeGault	Douglas A.	4/8/1978	10/15/1940	9/8/1945
Gleisner	Henry G.	4/8/1978	10/26/1942	1/10/1945
Roll	George A.	4/29/1978	4/30/1917	5/19/1919
Arnell	Joseph P	7/20/1978	2/27/1942	1/30/1946
De Young	Francis W.	8/19/1978	3/25/1941	10/5/1945
Filen	Howard L.	8/28/1978	4/13/1945	12/13/1945
Page	William G.	10/26/1978	10/15/1940	1/13/1946
Rosebush	John McNaughton	11/5/1978	4/1/1942	1/6/1946
Jewell	Thomas E.	11/13/1978	8/23/1976	9/13/1976
Landis	Ralph V. Dr.	12/26/1978	6/8/1942	11/13/1945
Sabee	Agnes	1/8/1979	5/25/1944	4/6/1945

Dittmer	Cedric K Dr.	1/11/1979	10/16/1918	12/14/1918
VanderLois	Russell F.	2/27/1979	2/17/1944	4/6/1947
Hoeppner	Paul	3/9/1979	5/25/1918	5/30/1919
Strobl	Howard	3/18/1979	2/25/1953	2/15/1955
Krasinski	Roman Z.	4/6/1979	3/5/1941	11/21/1944
Chadek	Edward	4/20/1979	1/18/1944	5/23/1946
Parish	Harold F.	5/13/1979		
Bauman	Fenton E	6/2/1979	1/28/1942	9/13/1945
LeMieux	Henri J.	7/14/1979		
Gruentzel	Bette R	7/14/1979	4/5/1943	5/25/1943
Pederson	Peter C.	7/31/1979	5/7/1918	7/5/1919
Jurgensen	Leonard R.	8/4/1979	6/27/1944	6/1/1946
Reick	Clarence A.	8/7/1979	4/9/1941	1/7/1942
VanLoo	Clarence	8/29/1979		
Rochon	Lawrence M.	9/6/1979	3/3/1943	10/31/1945
Philipsen	Wayne	9/24/1979	2/1/1950	11/24/1953
Peterson	Talbot	10/4/1979	8/30/1943	5/8/1946
Notaras	John G.	11/5/1979	5/2/1945	7/6/1946
Dietrich	Herbert G.	1/8/1980		
Sabee	James	1/16/1980	5/7/1940	5/1/1946
Andrews	James J.	1/25/1980	2/24/1943	9/10/1943
Smith	Dean Allen	3/4/1980		3/4/1946
Kellner	Roger	3/14/1980	9/18/1969	3/19/1972
Jorstad Sr.	Douglas Lee	3/27/1980	6/11/1968	6/4/1970
Baetz	Sheldon P.	4/6/1980	11/20/1917	3/13/1919
Orbison	Frank H.	4/7/1980	7/31/1942	5/3/1947
Lappen	Cliffird C.	5/19/1980	12/28/1942	11/17/1945
Burley	Lawrence A.	5/20/1980	6/13/1944	1/30/1946
Schabo	Elmer C.	6/15/1980	8/26/1918	1/7/1919
Gensler	Melvin H.	6/21/1980	4/25/1942	11/11/1945
Wutt	Delmar A.	6/26/1980		
Watkins	Robert	6/27/1980	9/20/1917	6/7/1919
Lahn	Gerald	7/4/1980	1/4/1943	12/24/1945
Nass	Harry W.	8/19/1980	8/28/1942	5/26/1945
Halfmann	Phil B	8/21/1980	3/29/1918	6/9/1919
Orbison	Mary	9/10/1980	10/13/1918	1/16/1920
Wheeler	Richard A.	9/28/1980	6/19/1916	5/16/1919
Pollo	John Jr.	10/23/1980	7/19/1916	6/27/1919
Johnson	Yngve A.	11/8/1980	10/18/1940	1/22/1946
Abendroth	Frederich C	11/11/1980	5/31/1918	12/30/1918
Reinke	Harold E.	12/14/1980	8/10/1942	1/21/1946
VanLinn	David J.	12/27/1980	1/23/1976	1/22/1979
Schroeder	Carl A.	1/14/1981	8/26/1942	2/12/1945
Hinnenthal	Hugo H	1/25/1981	9/7/1917	2/19/1919
Wolt	Darold	2/12/1981	6/4/1944	7/5/1946
Merollo	Daniel J. Sr.	4/1/1981	5/8/1918	9/30/1920
Kasten	Ervin E	5/4/1981	12/28/1943	3/2/1944

Chern	Michael	5/5/1981	7/3/1943	3/23/1946
Doerfler	Harold G.	5/31/1981	1/4/1943	5/21/1943
Sager	Arthur E.	8/22/1981	8/13/1918	1/24/1919
Herzberg	Albert	10/2/1981	3/29/1918	5/30/1919
Nass	Edward Wm. Jr.	10/4/1981	10/19/1965	10/19/1967
Beschta	Norman A	10/14/1981	9/26/1947	3/20/1968
Lamers	Richard H.	10/16/1981	10/1/1942	11/22/1945
Bloom	Donald A	11/11/1981	1/25/1945	2/22/1946
Muench	Raymond J.	11/24/1981		11/16/1920
Hartwig	, Earl W	1/12/1982	7/13/1917	5/17/1919
Collins	Joseph C.	4/11/1982	7/3/1964	8/30/1966
Giles	Albert Edward	6/7/1982	3/28/1944	11/7/1944
Wilken	DuWayne E.	6/15/1982	5/31/1944	6/5/1946
Porlier	Warner A.	6/16/1982	4/4/1944	12/22/1945
Muttart	Raymond Joseph	7/20/1982	8/13/1918	3/14/1919
Mayer	Larry Norman	8/9/1982	10/15/1961	8/10/1962
Ahlschwede	Joseph L	8/9/1982	8/28/1942	12/30/1944
Johnson	Thorston Oscar	9/23/1982	4/11/1924	4/27/1928
Gostas	Spyro	10/7/1982	10/9/1942	12/21/1942
Jahnke	Wm. Edward	10/19/1982	2/24/1942	9/7/1945
Hartmanstorfer	Frank	11/25/1982	10/27/1942	12/20/1945
Reffke	Erwin Carl	12/14/1982	11/25/1942	8/27/1943
Rusch	Alvin E.	12/26/1982	11/26/1943	12/16/1945
Lemke	Edward C.	1/5/1983	7/23/1918	7/9/1919
Plamann	Melvin E.	1/9/1983	3/26/1942	11/5/1945
Root	Elmer Wallace	2/17/1983	9/30/1918	12/20/1918
Shimek	Benjamin Chas.	3/7/1983	6/28/1918	6/23/1919
Bartmann	John Fred.	4/15/1983	6/24/1917	7/2/1919
Buroughs	Robert	4/15/1983	7/25/1939	8/23/1945
Darling	Joseph Willis	6/5/1983	2/17/1958	7/15/1958
•	Dennis W		8/22/1954	
Herrling		6/25/1983	7/8/1943	8/21/1956
Bowlby Robbins	Howard Wellington	7/24/1983	• •	2/4/1946
	Dale Walder	8/5/1983	8/16/1967	6/3/1969
Klundt	Henry	9/12/1983	3/29/1918	1/25/1919
Daniels	Daniel Melvin Sr	9/13/1983	1/23/1948	1/22/1952
Underhill	Robert A.	9/24/1983	C /4 F /4 O 4 O	12/12/1010
Kaphingst	Louis J.	10/18/1983	6/15/1918	12/12/1918
Hausher	Gordon E	10/24/1983	12/2/1942	1/10/1946
Gregory	Loranzo T	12/17/1983	6/13/1941	6/30/1961
McConagha	William A.	12/21/1983	5/13/1918	8/13/1919
Barth	Clifford W.	12/23/1983	4/26/1943	4/13/1946
McDonald	William James	12/25/1983		
Rondou	Clifford J.	1/6/1984	2/15/1943	10/4/1945
LaBerge	Roger G.	1/11/1984		10/22/1945
Aspen	Leonard Clifford	3/28/1984	2/15/1943	12/15/1945
Meidam	Adrian W.	3/30/1984		
Stillman	Richard Lester	5/9/1984	9/14/1951	10/31/1951

Elias	Ewald	6/4/1984	9/4/1918	1/8/1919
Rechner	John	6/28/1984	12/3/1943	12/30/1945
Bailey	Sylvester M.	10/6/1984	8/4/1943	8/16/1946
Selingo	Robert J.	10/7/1984	3/3/1943	12/22/1945
Berholtz	John A	10/13/1984	2/15/1944	2/27/1946
Spychalla	Frank Charles	11/1/1984	4/21/1917	5/15/1919
Stillman	Ellicott	1/12/1985	5/29/1918	12/24/1918
De Janes	Robert Floyd	2/20/1985	6/4/1942	1/6/1946
Mitchell	John H.	4/15/1985	7/25/1918	7/18/1919
Tock	Raymond Otto	4/19/1985	12/18/1943	10/30/1945
Niemuth	Samuel P.	5/24/1985	9/12/1942	2/6/1945
Ducklow	William	6/23/1985		
Miller	David Ervin Capt.	7/1/1985	7/15/1979	7/1/1985
Lambie	Del	8/1/1985	4/2/1918	3/29/1919
Streufert	Gerhardt F.	8/8/1985	8/31/1944	7/9/1946
Brooks	Frederick E Jr.	9/9/1985	6/10/1943	3/13/1946
Hartzheim	Emery Walter	10/14/1985	4/25/1942	2/6/1946
Worcester	John Bigelow	12/4/1985	12/14/1942	10/23/1945
Rusch	Gordon A. Sr.	12/9/1985		
Bellis	Merlin Sr	2/15/1986	12/16/1941	9/22/1945
Crowe	Clarence	3/1/1986	3/18/1941	6/28/1945
Норре	Eugene O.	3/14/1986	3/7/1946	8/1/1947
Wolfe	Leigh S.	4/7/1986	2/1/1918	12/17/1918
Ballard	Jesse Earl	7/2/1986	7/3/1917	5/18/1919
Gregory	Harvey G	7/17/1986	10/27/1941	9/20/1945
Comella	Frank P.	8/18/1986	1/14/1946	3/22/1947
Maahs	Charles John	8/27/1986	6/8/1918	9/3/1919
Stabe	Allen	9/12/1986	4/8/1942	11/10/1945
Noffke	Harold L.	9/21/1986	10/10/1945	6/23/1947
Kranzusch	James Henry	9/24/1986	11/12/1944	12/21/1946
Ziemer	William F.	10/31/1986	9/4/1918	1/6/1919
Kruse	Henry R.	11/1/1986	7/27/1944	7/29/1946
Williams	David L.	12/2/1986	7/25/1985	12/2/1986
Prindle	Kenneth G.	12/4/1986	7/15/1941	6/28/1943
Reams	Olin M.	12/15/1986		
Schoepke	Gerald	1/8/1987	1/20/1958	12/21/1959
Budrick	Robert Paul	3/12/1987	12/31/1974	12/7/1981
Tobin	Ernest James	3/17/1987	8/11/1942	12/29/1945
Bartelt	Donald	3/22/1987		
Leman	Craig	3/31/1987	12/9/1913	7/7/1919
Watters	Dale	5/9/1987	2/27/1946	4/19/1947
Dercks	John L.	5/11/1987	3/3/1943	11/13/1945
VanPatten	Cornelius J.	5/12/1987		
Johnson	Melvin	7/8/1987	12/19/1944	10/29/1946
McHugh	Francis J.	7/26/1987	9/10/1945	4/29/1947
Burgess	Jack Ray Sr.	8/7/1987	10/25/1960	10/23/1964
Stolzman	James R.	9/15/1987	2/10/1959	2/7/1964

C	nl	40/5/4007	4 /20 /4054	4 /20 /405 4
Gasper	Raymond	10/5/1987	1/30/1951	1/29/1954
Schnetzer	Robert G.	10/16/1987	7/9/1952	4/25/1954
DeZemler	Charles	10/27/1987	4/25/1942	11/20/1945
Pingel	Alfred W.	11/2/1987	7/3/1917	3/27/1919
McGuire	Leland	11/17/1987	6/25/1943	8/28/1945
Schulze	John W.	12/23/1987	2/18/1942	12/8/1945
Miller	Harold W	12/26/1987	8/5/1917	6/17/1919
Merkle	Chester A.	12/26/1987	8/13/1918	1/28/1919
Kranzusch	Melvin	1/3/1988	3/27/1942	11/19/1945
Weber	Russell G.	1/28/1988	8/10/1953	8/9/1956
Brandt	Chester F.	2/1/1988	10/29/1942	11/5/1945
Timmel	Alfred R.	2/11/1988	1/23/1946	9/20/1947
Sorenson	LeRoy J.	2/15/1988	4/11/1951	4/1/1953
Armstrong	Robert C	2/22/1988	12/29/1942	11/5/1944
Bodner	Clarence	4/16/1988	7/22/1918	9/6/1919
Badtke	Harvey	6/1/1988	8/27/1942	10/20/1945
Reetz	William Albert	6/7/1988	4/25/1917	6/1/1919
Holtz	Lyle	6/16/1988	2/15/1944	5/29/1946
Saiberlich	Raymond A.	6/21/1988	10/15/1918	12/12/1918
Smith	Edward A.	7/3/1988	7/28/1944	11/7/1945
Jorgenson	Harvey	8/17/1988	9/15/1942	10/7/1946
Thiel	Robert L	9/5/1988	6/10/1943	10/31/1962
Glass	Roy	9/18/1988	1/11/1952	10/10/1953
Bauer	Louis W.	10/13/1988	2/4/1943	10/28/1945
Wiegand	Robert John	10/19/1988	8/10/1942	11/7/1945
Grearson	Filmore	11/9/1988	8/13/1943	9/23/1945
Herber	Francis N.	11/27/1988	5/22/1945	7/18/1946
Mandel	Raymond A.	12/31/1988	7/9/1942	11/23/1945
Washechek	Geo. J.	1/11/1989	3/12/1944	10/23/1945
Kuban	Walter	1/18/1989	8/19/1942	12/28/1943
Zschaechner	Robt. H.	2/8/1989	1/5/1943	12/8/1945
Elm	Lemuel Nelson	2/25/1989	6/13/1945	7/28/1949
Hanselman	Norman Wm	3/2/1989		2/9/1946
Strover	Glendale James	3/16/1989	1/18/1945	1/21/1945
Peterson	Russell	3/20/1989	6/30/1943	3/29/1946
Harris	Richard	6/10/1989	5/26/1942	10/20/1945
Danielsen	Ralph	7/6/1989	2/23/1944	11/10/1945
	Melvin	7/0/1989	3/10/1941	3/26/1946
Buesing Neller		• •		
	Robert J.	8/9/1989	8/13/1943	11/29/1945
Fiscella	Ben J.	8/17/1989	9/26/1942	10/27/1945
Balch	Robert	10/13/1989	7/24/4072	7/20/4076
Smith	Douglas D.	10/23/1989	7/31/1972	7/30/1976
Probst	Jason	12/12/1989	7/11/1984	2/17/1988
Knuth	Elmer C.	2/26/1990	3/20/1942	10/19/1945
Baer	Albert W. Sr.	• •	10/15/1940	6/11/1945
Malott	Gregory	3/31/1990	9/13/1973	9/8/1976
Neville	Almond	4/4/1990	5/17/1949	1/5/1953

Anholzer	George	4/15/1990	8/13/1918	1/7/1919
Knutson	Douglas Dean	6/19/1990	2/24/1943	2/26/1946
Relien	Gilbert J.	6/25/1990	5/28/1944	4/22/1946
Goehler	Robert L.	7/2/1990	1/31/1946	6/8/1948
Swiekatowski	John A.	8/7/1990	7/7/1955	12/15/1967
Cleveland	Theodore	8/11/1990	7/5/1946	11/6/1947
Faas	Bob Adrian	9/22/1990	2/10/1953	2/5/1957
Thiel	Robert Bruce	11/10/1990	9/26/1966	9/18/1969
Butch	Amel	12/3/1990	6/13/1944	1/30/1946
Gabathuler	Roland L.	12/20/1990		
Stake	Sylvester V.	1/14/1991	9/24/1940	7/1/1945
Hammond	James Gordong	3/7/1991		
Peterman	Steve	5/11/1991	7/19/1979	7/17/1984
Pettegrew	Percy D.	6/22/1991	10/1/1918	12/12/1918
VanHandel	Anthony J.	6/24/1991	10/26/1948	10/20/1949
Wienandt	Kenneth	7/11/1991	1/11/1943	12/20/1945
Koch	Frank C.	7/19/1991	9/18/1917	8/12/1919
Eastman	Jan	9/14/1991	3/12/1969	1/19/1973
Engel	Albert F.	10/23/1991	7/20/1943	10/15/1945
Christen	Marjorie	12/4/1991	2/23/1944	1/5/1946
Brackey	Leslie C.	12/7/1991	7/3/1942	2/17/1946
•	Geno	12/25/1991		
Volpe		• •	7/24/1952	7/17/1954
Wilmsen	Fredrich B.	12/26/1991	10/2/1011	2/24/4046
Miller	Willis	2/4/1992	10/2/1944	2/21/1946
VanderZanden	Scott D.	2/26/1992	8/7/1986	5/23/1989
Peot	Arthur	3/3/1992	6/5/1942	1/20/1946
Goldbeck	Beck H.	3/4/1992	11/18/1942	7/12/1945
Oenes	Erwin Julian	3/7/1992		
Ernst	Alvina D.	5/15/1992		
Bessett	Roger J	5/26/1992	11/4/1942	11/4/1948
Rogers	Holbrook, (Bud)	6/9/1992	1/7/1942	9/7/1945
VanWyk	Frank	8/16/1992		
Beula	Richard J	8/30/1992	5/24/1944	6/4/1946
Schwingle	Eugene	9/10/1992	9/29/1953	9/13/1956
O'Bright	George R.	9/14/1992	1/20/1951	1/19/1953
Klopstein	Orville C.	9/17/1992	9/25/1941	10/26/1941
Johnson	Arlin E.	10/17/1992	1/9/1956	1/8/1958
Sweetalla	Delvin J.	11/21/1992	9/7/1951	6/17/1953
Magnus	James C.	11/23/1992	11/14/1951	11/13/1954
Becker	Robert M Sr	11/27/1992	4/14/1952	4/13/1954
Beilke	Kenneth H R	12/2/1992	3/30/1944	5/11/1946
Busch	Benjamin	12/16/1992	2/20/1960	6/27/1960
Johnston	Fremont Faville	12/27/1992	9/30/1918	12/20/1918
Bonger	Roy E.	1/11/1993	7/2/1943	3/13/1946
Greenman	Edwin G	2/4/1993	5/15/1943	2/15/1946
Bauer	Billy A.	4/1/1993	-,,	_,,0
Budrick	John K.	4/17/1993		
_ 3.3		., _,, _		

Braeger	George W.	4/23/1993	2/26/1946	6/25/1949
Burby	Donald L.	5/6/1993	_, _ 0, _ 0 . 0	0, 20, 20 10
Jahnke	Floyd	5/15/1993		
Burmeister	Roy	5/16/1993		
Krause	Rudolph	5/26/1993		
De Leest	Robert F.	6/27/1993		
Dutcher	John W.	• •	10/14/1943	9/27/1945
Cavert	Kenneth G.	9/6/1993	-, ,	-, ,
Mahloch	Ronald J.	9/9/1993	4/19/1976	9/26/1991
Patterson	Wilson S.	10/4/1993	, -, -	-, -,
Larsen	Niels C.	10/20/1993	3/21/1941	11/8/1945
Wells	Day E	11/15/1993	3/18/1949	4/6/1951
Lashway	Henry C.	11/22/1993	9/1/1942	1/5/1946
Woosnam	Jane		12/16/1943	1/3/1945
Ellenbecker	Raymond A.	12/9/1993	2/13/1951	2/12/1954
Mielke	Joseph	2/9/1994		11/30/1956
Noffke	Ralph F	3/18/1994	2/2/1943	1/10/1946
Bauernfeind	Dale O	4/15/1994		11/1/1963
Behm	Francis A		12/20/1943	11/3/1945
Whitman	Cecil E.	5/8/1994	5/11/1945	8/22/1946
Rohan	Ben J.	5/23/1994	•	, ,
Yaeger	Harold G.C.		12/28/1944	7/6/1947
Wiedemann	Daniel	6/15/1994	6/8/1961	5/25/1965
Reichelt	George C.	6/16/1994	- ·	1/2/1946
Asmus	John R		12/30/1942	12/11/1945
Lamers	Dennis D.	7/24/1994		1/23/1972
Owen	James B.	8/2/1994		10/31/1958
Bruehl	William C.	8/19/1994		8/23/1945
Burhans	Donald E.	8/20/1994	12/28/1942	1/9/1946
Fenner	Donald B.	9/18/1994	5/22/1944	4/6/1946
Heinritz	Jay R	12/7/1994	11/4/1948	5/28/1952
Salentine	Carl		10/16/1942	3/17/1954
Willer	Harvey E.	12/19/1994	2/23/1949	2/21/1950
Priebe	Thomas G.	12/28/1994	10/6/1952	10/2/1956
Smith	Corwin L.	1/21/1995	7/27/1949	11/25/1952
Skarweski	Gaylord A.	2/12/1995	7/2/1942	10/27/1946
Gast	Daniel F.	2/14/1995	3/24/1971	4/23/1974
Blaese	Roger C	2/20/1995	4/16/1952	4/15/1955
Grishaber	Carleton G	3/5/1995	2/18/1942	11/25/1946
Tobin	James Lee	3/8/1995	6/5/1969	7/29/1973
Carnes	Robert M.	4/10/1995		
Krueger	Harold P.	4/13/1995	11/16/1951	11/1/1955
Weber	Norbert Arthur	4/23/1995	7/29/1953	7/11/1955
Bremer	Charles B.	5/16/1995	3/29/1951	3/20/1953
Jury	Emerson E. Rev.	6/10/1995		
Campbell	Howard	7/7/1995	2/5/1943	7/31/1945
Grobe	Laurence D	7/8/1995	9/28/1944	7/27/1946
				•

Reese	David E.	7/13/1995		
Sindahl	Armond C.	7/13/1995	12/28/1943	6/8/1944
Bradley	Greg	7/16/1995	11/30/1993	7/16/1995
Groth	Gerald K	9/11/1995	6/24/1955	6/23/1957
Christen	Wilbert F.	9/15/1995	5/27/1942	3/4/1946
Steward	James G.	9/18/1995	-, , -	-, ,
Gonnering	Sylvester L	9/26/1995	10/15/1961	8/10/1962
Sigler	Samuel Y.	11/3/1995	9/20/1959	3/13/1960
Berggren	Russell E.	11/12/1995	4/15/1941	10/28/1945
Holbrook	Ronald L	11/18/1995	7/3/1961	7/1/1964
Damon	Richard O.	12/17/1995	1/7/1943	1/6/1956
Zwack	James Bertae	12/23/1995		
Emrich	Roger C.	12/28/1995	10/25/1943	10/29/1945
Streck	Viola M.	1/27/1996	11/7/1943	11/2/1945
Roth	Walter E.	1/30/1996	8/12/1941	9/23/1944
Wurm	Emil C.	2/26/1996	4/25/1942	8/21/1945
Gooding	Charles L	4/17/1996	11/9/1942	11/7/1945
Wheeler	Clifford A.	4/21/1996	9/13/1949	11/30/1952
Yach	Jerome S.	5/22/1996	4/18/1941	4/24/1943
Jorstad	Vernon L.	6/24/1996	3/16/1945	12/8/1945
Schmidt	Franklin	6/28/1996		
Schiller	LaVern E.	7/15/1996	2/25/1953	9/8/1959
Wiegand	John W.	7/20/1996	3/3/1943	1/7/1946
Hammond	Benjamin D	7/23/1996	11/24/1982	7/22/1996
Reifsnyder	S. Boyd	8/4/1996		
Kranzusch	Theodore A	8/22/1996	6/13/1945	10/22/1945
Falk	Stanley W.	9/2/1996	1/19/1940	9/24/1945
Doerfler	Reno S.	9/11/1996	9/30/1918	12/20/1918
De Noble	Lloyd A.	9/16/1996	2/10/1943	2/23/1946
Doerfler	Joseph H.	10/21/1996	1/5/1943	11/2/1945
Keller	Raymond Fred	11/3/1996		
Cronmiller	Bruce	11/11/1996	12/11/1942	12/3/1945
Sonnleitner	Joseph John	11/20/1996	1/5/1943	12/4/1945
Portmann	Joseph	12/30/1996	1/27/1941	12/22/1945
Heeter	Charles	1/2/1997	6/29/1942	11/7/1945
Phillips	Carl Roy	1/22/1997	10/4/1951	10/2/1953
Smyrneos	Charles	2/2/1997	10/10/1942	12/16/1945
Alstad	Alvin C.	3/7/1997	8/4/1944	2/20/1946
Radtke	Norman A.	3/17/1997	2/4/1942	12/31/1945
Meyer	Raymond	4/23/1997	3/5/1947	5/20/1947
VanRooy	Thomas	5/14/1997	3/11/1959	2/24/1961
Radtke	Richard T.	5/30/1997	9/14/1953	9/13/1955
Lappen	Daniel E.	6/15/1997	2/23/1982	7/25/1982
Never	Lee G.	7/4/1997	9/27/1956	10/2/1958
Reinke	Herman G.	7/4/1997		
Never	Karen J.	7/4/1997		, .
Morgan	William J.	7/13/1997	10/8/1940	11/12/1946

Timemaine	The man a	7/20/1007	0/0/1074	0/5/1077
Timmins	Thomas J.	7/30/1997	8/8/1974	8/5/1977
Godschalx	Raymond J.	8/4/1997	1/27/1942	10/17/1945
Johnson	Jack	8/4/1997	9/15/1942	9/8/1945
Sengstock	Victor M.	8/8/1997	4/19/1943	12/7/1944
Zimmerman	Karel K.	8/30/1997	9/9/1942	6/19/1944
Sagert	Charles Wm.	9/12/1997	10/26/1961	5/1/1964
Sherry	Carl A.	9/24/1997	2/27/1918	2/4/1919
Neiderhauser	Les	10/4/1997	6/29/1951	3/28/1953
Lichterman	Gerald A.	10/9/1997	11/25/1983	2/24/1988
Nabbefeld	Arthur John	10/21/1997	5/2/1946	3/8/1948
Belling	Richard E.	11/6/1997	2/25/1942	1/27/1945
Pierce	Allan A.	11/29/1997	1/10/1962	12/13/1963
Bowlby	Claude	12/24/1997	9/30/1943	11/8/1945
Meidam	Miles R.	12/28/1997	3/30/1943	6/10/1943
Rogers	Richard E.	12/29/1997	1/6/1951	1/6/1954
Reuss	James E.	2/6/1998	12/9/1942	2/14/1946
Rothe	Eugene G.	2/18/1998	9/8/1943	3/19/1946
Smith	Fredrick	2/23/1998	8/10/1948	8/15/1952
Fries	John M.	• •	10/31/1962	10/28/1966
Greselin	Geno	3/3/1998	7/13/1942	5/25/1945
Kuntsman	Richard	3/12/1998	7/13/1342	3/23/1343
Macklin	Wilmot F.	3/12/1998		
Werth	Robert L.	3/18/1998		
			10/15/1040	7/12/1045
Kampo	Alex F.		10/15/1940	7/13/1945
Downer	Arthur B.	4/7/1998		
Tawter	Joseph T.	4/11/1998	6/10/1010	6/04/4045
Craig	Clinton Arthur	4/28/1998	6/13/1940	6/21/1945
Kranz	Douglas A.	5/24/1998	3/24/1943	12/1/1945
Fink	Robert H.	5/27/1998	2/18/1957	1/29/1960
Frederick	Wilbert J.	5/30/1998	12/28/1942	12/20/1945
DeShaney	Walter M.	6/3/1998	3/14/1945	10/30/1946
Gibson	Wm. (Bill)	• •	10/29/1959	9/30/1960
Balestrieri	Jerome	6/17/1998	12/5/1942	2/12/1946
Conard	Ralph J.	6/30/1998	8/6/1941	10/8/1945
Jesser	Eugene A.	7/17/1998		
Elseth	Jeanette E.	8/8/1998	4/20/1944	2/20/1946
Giebisch	Herbert	8/12/1998	1/19/1942	10/12/1945
Radtke	Paul A.	9/10/1998	11/15/1943	4/29/1946
Fahrenkrug	Carl F.	9/15/1998		
Stein	John D.	9/29/1998		
Tesch	Lester E.	9/30/1998		
Johnson	Donald D.	10/1/1998	1/26/1956	11/22/1957
Everson Sr.	Harold W.	1/13/1999	, -,	, ,
Quigg Jr.	Edward C.	1/14/1999	3/8/1943	10/18/1945
Barnard	Allan L.	1/15/1999	8/4/1955	8/1/1958
Calahan	John F.	1/17/1999		5/3/1946
Kerrigan	Earl J.	1/21/1999	1/19/1942	12/4/1945
Kelligali	∟aiij.	1/21/1999	1/13/1342	14/4/1343

Kuck	Carlton E Sr.	2/3/1999	11/7/1942	1/24/1946
Schinderle	Arthur J.	2/11/1999	10/8/1942	11/24/1945
Grogan	Jerome J.	3/9/1999	9/25/1951	6/4/1953
De Bruin	Harold F.	3/20/1999	7/6/1945	8/17/1945
Noffke	Roy O.	3/21/1999	9/9/1942	9/30/1945
Brehmer	Leroy E.	4/1/1999	1/19/1943	12/30/1945
Nitzbond	Eugene J.	4/4/1999	11/15/1943	3/28/1946
Tidwell	Charles E.	4/9/1999	2/22/1945	11/30/1946
Chern	Diomed M.	5/1/1999	7/3/1943	2/23/1946
Buchanan	Merlin G.	5/3/1999		
Peterson	Ralph	6/21/1999	8/21/1940	
Molling	Joseph J.	6/27/1999	3/14/1941	· · ·
Gottschalk	Donald L	7/19/1999		
Bellrichard	Andrew A.	7/25/1999	3/8/1957	
Brokaw	Norman E. Jr.	7/26/1999	2, 2, 200	1, = 2, = 2 = 2
Bamke	Neil P.	8/6/1999	12/21/1945	11/2/1947
De Shaney	June E.	8/8/1999	9/26/1942	
Timm	Earl J.	8/19/1999		
Reynolds	Laurence W.	9/3/1999		
Smith	Paul	9/6/1999		
Gilbertson	Gordon	9/13/1999		
	Mahlon W.			
Laabs		10/11/1999		· ·
Hendricks	Robt. J	10/13/1999		
Miotke	George C.	11/14/1999		
Prink	Verne E.	11/29/1999		
LaRocco	John T.	12/11/1999	4/1/1943	
Laemmrich	Robet P.	12/19/1999		
Horn	Glenn Joseph	12/26/1999	1/11/1951	
Muenster	Lester E.	12/30/1999	9/26/1942	• •
Kutler	Fred W.		08/01/1862	
Bergner	Robert B.	1/8/2000	9/24/1969	5/2/1971
Ryan	Francis D.	1/10/2000		
Yost	Donald E.	1/12/2000		
Missling	Ralph J.	1/16/2000	2/24/1943	12/1/1945
Standiford	Justin H.	2/1/2000	10/2/1946	4/1/1948
Hehne	Mildred L.	2/27/2000	11/9/1918	11/5/1920
Judge	Basil T. Sr.	3/4/2000	9/30/1946	7/21/1949
Schmitz	Richard R.	3/10/2000	7/1/1944	6/30/1947
Giuliana	Joseph Chas.	3/27/2000	9/11/1947	9/10/1951
Arenz	Donald E.	3/29/2000	11/25/1941	3/5/1943
Kuehnl	John	4/23/2000	6/17/1969	12/22/1971
Wilson	James A.	4/27/2000		
Benishek	Carl F.	5/13/2000	7/31/1964	9/29/1965
Kretzschmar	Hanns O.	5/15/2000	2/15/1955	
Christensen	Carlyen H.	6/3/2000		
Huth	Elton C.	7/3/2000	2/25/1953	
LaBorde	Eugene F.	7/18/2000	5/21/1942	
	<b>J</b>	, -,	-, -, · <b>-</b>	, ==, == .0

Murray	Kenneth L.	7/19/2000	1/29/1940	11/2/1945
Radtke	Clarence C. W.	8/4/2000	1/29/1945	10/24/1946
Much	Richard J.	8/20/2000	10/18/1972	10/12/1974
Krynock	Robert C. Sr.	8/22/2000	7/29/1948	10/15/1948
Laabs	Marguerite	8/26/2000	11/22/1944	9/27/1945
Haase	Roy Reynold	8/28/2000	7/29/1941	5/20/1945
Dilley	Darrell G.	10/1/2000	2/25/1955	12/9/1963
Onkels	Melvin K.	10/30/2000		
Pompa	Harold G.	11/3/2000	1/4/1943	1/8/1946
Murray	Gordon James	11/22/2000	6/21/1971	6/20/1975
Smith	Carl W.	11/27/2000	3/24/1943	5/8/1945
Pierce	Kenneth W.	12/10/2000	9/28/1942	11/23/1946
Bradley	Everett J.	1/3/2001	10/16/1942	12/9/1945
Gass	Orville	1/10/2001	5/27/1949	11/10/1952
Schuck	Pearl	1/12/2001	6/29/1945	7/10/1946
Cutshall	Hudson W.	1/12/2001	1/31/1955	9/17/1958
Jansen	Edward C.	1/13/2001	1/4/1943	3/4/1946
Hartel	John F.	2/19/2001	10/2/1940	12/3/1945
Gitter	Richard E.	3/7/2001	9/19/1967	8/15/1971
Beyer	Vernon M.	3/29/2001	12/13/1949	12/12/1953
Green	John T.	4/7/2001	9/9/1942	10/14/1945
Kahler	Harvey I.	4/20/2001	3/3/13 12	10/11/1313
Clark	Dean E.	5/3/2001	9/12/1960	9/11/1962
Gutche	Melvin E.	5/9/2001	3/12/1300	3/11/1302
Sample	Charles	5/15/2001	1/4/1943	11/1/1945
Roberts	John David	5/20/2001	1/4/1343	11/1/1545
Morgan	Bernard R.	5/28/2001	4/3/1945	7/30/1946
Jensen	Arthur R. Bob	6/4/2001	5/15/1947	5/15/1947
Pozolinski	Joseph H.	7/2/2001	3/6/1946	3/25/1947
Stelzer	George	7/2/2001	1/6/1954	12/24/1955
	•	• •	7/18/1952	
Immel	Norman W.	7/24/2001		7/16/1954
Slomski Hulbert	Alvin T.	8/19/2001	9/23/1940	8/18/1945
	Clyde Ira	9/14/2001	9/16/1947	9/9/1949
Williams	Richard G.	11/8/2001	1/13/1949	12/1/1952
Steward	Rodger E.	• •	10/15/1961	8/1/1962
Weisshahn	Clifford F	11/17/2001	5/31/1951	5/24/1955
Wege	Roger	12/7/2001	1/30/1952	1/6/1954
Springer	Kenneth W.	12/17/2001	6/20/1946	4/16/1948
Kugel	James M.	1/13/2002	6/4/1945	8/19/1946
Ecker	Robert F	2/24/2002		
Kleinhans	Theodore J. Rev	2/27/2002		
Bauer	Clifford A.	3/19/2002		
Horn	Henry H. Jr.		11/10/1941	10/21/1945
Wundrow	Wilbert Len	5/6/2002	6/26/1944	7/28/1944
Maves	Robert	• •	11/13/1942	10/9/1945
Barney	Milo Chas.	5/22/2002	5/16/1934	5/1/1939
Morris	John P.	6/3/2002	9/12/1945	2/6/1946

Calka	Canada Mar	C /F /2002	E /20 /40 42	2/2/4046
Calto	George Wm.	6/5/2002	5/29/1943	3/3/1946
Wiegand	Clara M.		12/28/1942	3/31/1946
Meagher	William D.	6/17/2002		- /- /
Buss	George J.	6/22/2002	1/23/1951	5/3/1974
Vaughn	Russell A.	7/11/2002	4/5/1941	4/5/1946
Rupiper	Donald J.	7/13/2002	3/15/1950	10/9/1953
Krueger	John H.	7/15/2002	2/10/1966	1/21/1968
Carlson	Harold P.	7/17/2002	4/3/1942	10/12/1945
Holub	Sylvester G.	7/20/2002	7/20/1942	11/30/1945
Steudel	John D.	8/3/2002	9/9/1942	11/30/1945
Swanson	Robert L.	8/15/2002	11/26/1957	11/16/1961
Karrow	Herbert H.	8/15/2002	2/4/1942	2/28/1945
Ince	Frank	8/23/2002	9/7/1950	9/30/1966
Scott	Bruce Robt.	9/2/2002	8/2/1943	5/15/1946
Kiar	Robert T.	9/23/2002	6/7/1942	9/18/1945
DeLong	Donald V.	9/30/2002	3/26/1951	3/3/1953
Timm	Jane A.	10/16/2002		. ,
Eggert	Francis R.	10/16/2002	6/14/1945	12/11/1945
Grootemont	John M.	11/22/2002	0, = 1, =0 10	,,
Schulze	Willard R.	12/3/2002	5/14/1945	8/15/1945
Treiber	David A.	12/23/2002	7/14/1956	12/20/1956
Noyes	Russell L. Jr.	1/6/2003	771471330	12/20/1330
Mann	Marie M.	1/6/2003		
Tedford	Clinton S.	3/18/2003	10/21/1958	7/21/1961
	Clarence			11/10/1945
Gosz	Willard P.	3/23/2003	11/10/1941	
Ferron		3/26/2003	7/8/1943	2/13/1946
Bergan	Robert L.	4/8/2003	12/7/1951	12/4/1955
Stadler	Marvin W.	4/27/2003		3/6/1962
Konrad	Dean P.	5/7/2003	10/22/1952	6/30/1953
Ingenthron	Richard J.	6/22/2003	10/25/1946	4/1/1948
Talbot	Marvyn A.		1/13/1943	1/24/1946
Dennis	Philip Leo	7/10/2003	2/2/1961	1/26/1965
Peot	Marjorie J.	7/14/2003		12/3/1945
Norman	Lawrence T.	8/6/2003	6/27/1941	6/26/1946
Hoffman	Harry K. Sr.	9/5/2003	8/10/1948	8/12/1952
Gasper	Merton A.	9/22/2003	11/18/1942	3/22/1944
Schultz	Junior H.	10/13/2003	12/12/1942	10/13/1946
Petraske	Glenn	10/26/2003		
Haufschildt	Leroy	12/1/2003	1/11/1943	1/10/1946
Brew	David L.	12/12/2003		
Glaser	Dwain R.	12/16/2003	4/15/1944	11/10/1945
Alexander	Harold J.	1/19/2004		
Bahr	Willian H.	2/8/2004		
Wilfer	Michael J.	2/28/2004	7/1/1969	5/4/1973
Schroeder	Clifford A.	3/4/2004	3/18/1960	3/24/1961
Engelland	Arthur H.	3/26/2004	1/18/1944	2/12/1946
Learman	Anthony E.	3/29/2004	, -,	, , == :0
<del></del>	<del>/ -</del> -	-,,		

Barney	Steven C.	4/13/2004	3/19/1965	1/12/1970
Klarner	Ervin W.	5/27/2004	10/14/1943	11/8/1945
Elmer	Wayne F.	5/30/2004	4/25/1960	5/24/1962
Nelis	James H. Sr.	7/26/2004	1/28/1957	1/27/1959
Wunderlich	Lyle W.	8/1/2004	9/24/1942	3/11/1946
Kimball	Thomas E.	8/3/2004	4/9/1945	4/11/1949
Kamasky	Mary M.	8/3/2004	3/15/1945	1/11/1946
Carlson	Clarence D.	8/24/2004	4/3/1942	10/12/1945
Hand	Norman L.	8/30/2004	9/10/1954	8/30/1956
Woldt	Gilbert W.	9/19/2004		10/13/1945
Janda	Rudolph Rudy	10/23/2004	_0, _0, _0 :_	20, 20, 20 .0
Hogenson	John R.	11/3/2004	7/16/1952	7/15/1956
Jones	Billie	11/25/2004	,, 10, 1332	,, 13, 1330
Driessen	Leo A.	12/9/2004	2/22/1945	12/14/1946
Fischer	Cyril J.	12/24/2004	9/10/1958	8/9/1961
Ruth	William L.	12/25/2004	6/2/1964	5/14/1968
VanLinn	Edward J.	1/25/2005	9/19/1946	2/7/1948
Gurnee	Franklin S.	2/11/2005	3/13/1340	2///1940
Tradewell	Jean	2/11/2005	10/9/1944	2/8/1946
Getsfried		2/21/2005	10/9/1944	
	Leo P.	• •		2/16/1945
Friedwald	George B.	3/5/2005	2/20/1942	9/5/1945
Barth	Kenneth	3/18/2005	2/25/1953	2/24/1955
Spencer	Dorothy	3/24/2005		
Speel	Francis L.	3/26/2005	- /- /	21.1.2.2
Downey	Herbert F.	3/30/2005	3/2/1943	2/4/1946
Keane	Elizabeth	4/26/2005	- 1 1	
Dhein	Neil Edward	5/11/2005	8/31/1942	10/26/1945
Powell	Duane L.	5/31/2005	7/21/1965	7/20/1967
Armstrong	Thomas M.	6/14/2005	8/31/1962	8/30/1965
Schmidli	Emil H. H. Jr.	6/18/2005	6/13/1942	2/5/1946
Losse	Howard H.	6/28/2005	5/28/1941	6/3/1945
Czechowicz	Dennis S.	7/19/2005	4/19/1971	4/18/1973
Lowery	Jaime M.	10/5/2005		
Wilbur	Russell W.	10/15/2005	8/30/1951	8/20/1955
Haferbecker	Howard	11/27/2005	2/15/1949	4/30/1966
Wunderlich	Michael	1/4/2006		
Vinci	Harold	1/25/2006	3/22/1944	7/9/1946
Hameister	William C.	2/25/2006		
Crapeau	Philip G.	3/27/2006	2/10/1943	3/9/1946
Ester	Leland	4/13/2006		
Wegenke	George D.	4/26/2006	5/22/1942	11/12/1945
Borden	Keith F.	5/22/2006		
Miller	Robert E.	5/22/2006		
Doire Jr.	George V.	6/3/2006	10/27/1972	6/8/1976
Schabo	Earl W.	6/24/2006		
Bertrand	Steven R.	7/14/2006	9/30/1971	8/8/1978
Dresang	David L.	8/7/2006		
•				

Pommerenke	Walter J	8/21/2006		
Kiser	Kenneth	9/9/2006		
Dutton	Arthur H.	9/21/2006	2/7/1943	11/1/1948
Brophy	James R.	10/22/2006		
Glass	John J.	12/9/2006	12/3/1952	12/2/1954
Krause	Arthur R.	12/12/2006		
Waugus	Clyde W.	12/13/2006	10/15/1940	3/23/1946
Newling	Maurice	12/22/2006	11/23/1942	2/7/1946
Heiges	Howard M.	1/2/2007		
McSorley	Jeffrey J.	1/22/2007	5/13/1969	5/1/1971
Maynard	William	2/5/2007		
Ray	David A.	2/15/2007	7/8/1952	1/14/1955
Lyman	Gerald H.	2/27/2007	2/2/1950	2/2/1953
Crowe	Pat M.	3/12/2007	10/26/1965	10/31/1985
Sheridan	Neil P.	5/3/2007	3/24/1951	3/25/1952
Brandt	David L.	5/7/2007	1/18/1952	1/17/1956
Chapman	Charles D.	5/7/2007	9/3/1942	11/3/1945
Ritchie	Garrett B.	5/8/2007	12/12/1941	9/27/1945
Zibolsky	Bernhart C.	5/11/2007	9/29/1944	7/13/1946
Paul	William L.	5/13/2007		
Wiersema	Jim A.	5/20/2007		
Azzi	Frank	6/10/2007		
Klahorst Jr.	Edward A.	6/12/2007		
Johnson	Robert E.	6/17/2007		
Neimuth	Karl P.	7/25/2007	7/10/1958	7/9/1962
Losselyong	Donald F.	8/19/2007		
Hollenback	Jerome N.	8/24/2007	9/4/1946	12/9/1947
McGuire Jr.	Howard R.	9/25/2007		
Mitchler Sr.	Gerald Geo.	11/4/2007	10/23/1969	6/30/1972
Swamp	Gordon L.	11/23/2007		
Annen Sr.	Harold W.	12/5/2007		
Rehbein	George R.	1/5/2008	6/5/1959	6/7/1960
Herrmann	Donald M. Sr.	1/17/2008		
Vanden Berg	Elmer J.	1/27/2008		
Barlow	Raymond C.	2/2/2008	9/14/1961	3/30/1962
Gundlach	Audrey R.	2/22/2008	5/24/1944	4/7/1950
Schroeder	Carlton J.	2/29/2008		
Peotter	Gilbert E.	3/17/2008	7/28/1944	8/21/1946
Koletzke	Dean R.	3/18/2008		
Wichman	Kenneth E.	5/2/2008	7/15/1960	7/13/1962
Cook Jr.	Lawrence S.	5/22/2008	6/23/1952	6/22/1955
Knauf	Charles F. Dr.	6/3/2008		
Wakeland	George	6/3/2008	8/27/1962	8/26/1964
Spychalla	Leonard J.	6/7/2008	1/5/1944	5/18/1946
Maloney	Francis D.	6/25/2008	1/9/1951	12/27/1954
Carnes	F. Clark	6/25/2008	5/1/1943	1/19/1945
Hough	Shannon L.	7/5/2008	6/14/1994	6/24/2005

Zuhlke	Raymond J.	8/17/2008		
Fischer	Donald C.	9/12/2008		
Melzer	Willilam G.	10/13/2008		
Goman	Helen	10/15/2008	4/26/1943	1/14/1946
Dorschner	Roger F.	11/12/2008	4/6/1955	4/5/1957
Meltz	Lawrence L.	11/17/2008	4,0,1333	4/3/1337
Recker	David R.	12/2/2008	7/12/1965	4/30/1969
Kamasky	Edmund J.	12/10/2008	3/22/1944	7/9/1946
Hrdlick	Richard J.	1/20/2009	3/22/1344	7/3/1340
Stapel	Carl A.	2/5/2009		
Brown	James E.	2/10/2009	3/30/1959	3/29/1962
Vandenhoy Jr.	Richard J.	3/13/2009	3/30/1939	3/23/1302
Weller	John F.	4/3/2009		
Kolosso Sr.	Jerome E.	4/11/2009		
Sannes	Kenneth E.	5/25/2009		
Lillge	Melvin R.	6/2/2009		
Larsen	LaVerne R.	6/14/2009		
Strehmel	John D.	6/30/2009	0/25/1054	8/24/1956
Chavlovich			8/25/1954	8/24/1950
	Stephen	7/16/2009		
Lange	Eugene F.	8/19/2009	C /1 /10F2	C /1 /10FF
Field	Walter F.	9/2/2009	6/1/1953	6/1/1955
Speilmann	Siegried	9/15/2009		
Vanden Boogaard	Elmer J.	10/2/2009		
Goldgar	Bertrand A.	10/14/2009	4/0/4064	10/17/1000
Stricker	Nicholas H.	10/22/2009	4/9/1964	10/17/1966
Brannan	William	10/27/2009		
Keddell	Kenneth R.	11/1/2009		
Kuebler	John I	11/3/2009		
King	Ronald L.	11/23/2009		
Boettcher	Adelbert L.	12/2/2009		
Craven	Daniel H.	12/7/2009		
Wagner	Ellde I	12/8/2009	4/0/4045	7/45/4045
Frazier	Drew C.	12/19/2009	4/2/1945	7/16/1946
Davis	Clyde R.	1/22/2010	2/7/1964	2/5/1967
Bruss	Llyod	1/29/2010		
Gabert	Stanley R.	2/1/2010		
Clarke	James A.	2/13/2010	- 1- 1	- 4- 4
Lingelbach	Charles J.	2/27/2010	3/8/1942	3/3/1946
Wiegand	Frank H.	2/27/2010		
Hoffman	Kenneth B.	3/8/2010		
Roesken	Juergen H.	3/11/2010		
Wallis	Donald C.	3/21/2010		
Falk	Regina V.	3/25/2010	5/18/1944	2/18/1946
Wilber	Marion B.	4/20/2010		
Timm Jr.	Marvin W.	5/2/2010		
Claypool	Blaine W.	6/20/2010		
Deltour	Richard M.	6/25/2010	8/13/1968	8/12/1970

Ernst	Delbert	6/25/2010		
Goodman	Solomon	6/26/2010		
Porter	James E.	7/3/2010		
Hansen	Wayne F.	7/19/2010		
Bartelt	James A.	8/9/2010		
Holeton	Joseph R.	8/30/2010		
Cotter	James C.	9/11/2010		
DeBruin	Henry P.	10/14/2010		
Ehrhardt	Earl W.	10/22/2010		
Норре	Earl	10/27/2010		
Dyer	John D.	11/25/2010		
Reinke	Richard W.	12/23/2010	1/11/1952	1/12/1954
Zimmerman	Robert	3/26/2011	, ,	
Sheldon	Willard R.	4/14/2011		
Hermanson	Matthew D.	4/28/2011		
Behl	Gerald H.	4/29/2011	6/26/1944	7/5/1946
Hardy	Norbert	5/22/2011		
Schuck	Kenneth J.	6/10/2011		
Tischer	Kenneth W.	7/1/2011		
Langdon	Duane C.	8/2/2011		
Miller	Wilbur	8/4/2011		
DuVall Jr.	Kenneth K.	8/23/2011		
Vail	John	9/26/2011		
Baumler	John L.	10/8/2011	6/27/1946	5/4/1948
Keane	Keith	10/13/2011		
Duvernay	Ronald W.	10/13/2011		
Clanton	John	10/19/2011		
Manske	Clifford R.	10/25/2011		
Britton	Gene E.	11/10/2011		
Zarins	Gunars	11/24/2011	1/1/1954	1/1/1956
Martell	Michael	12/3/2011		5/28/1986
Warren	Dwight D.	12/4/2011		
Coakley	Robert	12/7/2011		
Staedt	Thomas	12/9/2011		
Copper	David	12/21/2011		
Sherry	William C	1/10/2012		
Busch	Edward J.	1/28/2012		
Johnson	Robert W.	2/16/2012		
Decleene	Bernard J.	3/27/2012		
Brown	Gordon A.	4/13/2012		
Mitala	Joseph	5/18/2012		
Goman	Robert	5/19/2012		
Thatcher	Stanley	6/4/2012		
Ruwoldt	John	6/26/2012		
Bruchs	Ira	7/12/2012		
Rusch Jr.	Alvin	8/21/2012		
Belling	John	11/11/2012		

Herzog	Bruce	11/13/2012		
Peterson	Eugene	11/21/2012		
Schaefer	Donald	12/27/2012		
Plainse	Ross	1/17/2013	2/28/1944	4/22/1946
Wolff	Delbert			11/1/1945
			10/23/1942	11/1/1945
Carr	Charles Chuck""	1/30/2013		
Rouman	John	2/16/2013		
Stratton	Dale	2/24/2013		
Hauert	Robert	3/8/2013		
Bishop	Glenn	3/10/2013		
Retzlaff	Gerald	3/20/2013		
Mach	Robert L.	3/30/2013		
Mahloch	Kenneth	4/3/2013		
Meisenhelder	Daniel	4/3/2013		
Bodway	Norbert M.	4/20/2013		
Dalke	Ronald	4/22/2013		
Welsch	Herbert	5/5/2013		
Kielgas	Allan	5/7/2013		
Morris	Marion	5/12/2013		
Wood	Carolyn	5/13/2013		
Torres	Jesus	5/21/2013		
Johnson II	Fredrick	5/26/2013		
Lee	Donald L.	5/28/2013		
Miller	William T.	6/2/2013		
Loveall	Thomas R.	6/7/2013		
Doering	Ronald	6/7/2013	1/22/1969	11/8/1970
	Ronald Richard	6/7/2013 6/12/2013	1/22/1969	11/8/1970
Doering	Richard	6/12/2013	1/22/1969	11/8/1970
Doering Gosz		6/12/2013 6/13/2013	1/22/1969	11/8/1970
Doering Gosz von Allmen	Richard Joseph R.	6/12/2013 6/13/2013 7/8/2013	1/22/1969	11/8/1970
Doering Gosz von Allmen Johnson Sanchez	Richard Joseph R. Kenneth Arturo	6/12/2013 6/13/2013 7/8/2013 7/12/2013	1/22/1969	11/8/1970
Doering Gosz von Allmen Johnson Sanchez Ehlert	Richard Joseph R. Kenneth Arturo Elroy	6/12/2013 6/13/2013 7/8/2013 7/12/2013 7/19/2013	1/22/1969	11/8/1970
Doering Gosz von Allmen Johnson Sanchez Ehlert Prink	Richard Joseph R. Kenneth Arturo Elroy James	6/12/2013 6/13/2013 7/8/2013 7/12/2013 7/19/2013 7/30/2013	1/22/1969	11/8/1970
Doering Gosz von Allmen Johnson Sanchez Ehlert Prink Braeger	Richard Joseph R. Kenneth Arturo Elroy James Marvin	6/12/2013 6/13/2013 7/8/2013 7/12/2013 7/19/2013 7/30/2013 8/13/2013	1/22/1969	11/8/1970
Doering Gosz von Allmen Johnson Sanchez Ehlert Prink Braeger Skeens	Richard Joseph R. Kenneth Arturo Elroy James Marvin Michael	6/12/2013 6/13/2013 7/8/2013 7/12/2013 7/19/2013 7/30/2013 8/13/2013 9/2/2013	1/22/1969	11/8/1970
Doering Gosz von Allmen Johnson Sanchez Ehlert Prink Braeger Skeens Brennecke	Richard Joseph R. Kenneth Arturo Elroy James Marvin Michael Richard	6/12/2013 6/13/2013 7/8/2013 7/12/2013 7/19/2013 7/30/2013 8/13/2013 9/2/2013 9/4/2013	1/22/1969	11/8/1970
Doering Gosz von Allmen Johnson Sanchez Ehlert Prink Braeger Skeens Brennecke Timm Sr.	Richard Joseph R. Kenneth Arturo Elroy James Marvin Michael Richard Marvin	6/12/2013 6/13/2013 7/8/2013 7/12/2013 7/19/2013 7/30/2013 8/13/2013 9/2/2013 9/4/2013 9/4/2013	1/22/1969	11/8/1970
Doering Gosz von Allmen Johnson Sanchez Ehlert Prink Braeger Skeens Brennecke Timm Sr. Hastings	Richard Joseph R. Kenneth Arturo Elroy James Marvin Michael Richard Marvin Fredrick	6/12/2013 6/13/2013 7/8/2013 7/12/2013 7/19/2013 7/30/2013 8/13/2013 9/2/2013 9/4/2013 9/4/2013 10/6/2013	1/22/1969	11/8/1970
Doering Gosz von Allmen Johnson Sanchez Ehlert Prink Braeger Skeens Brennecke Timm Sr. Hastings Schmelzling	Richard Joseph R. Kenneth Arturo Elroy James Marvin Michael Richard Marvin Fredrick Hans	6/12/2013 6/13/2013 7/8/2013 7/12/2013 7/19/2013 7/30/2013 8/13/2013 9/2/2013 9/4/2013 9/4/2013 10/6/2013 10/11/2013	1/22/1969	11/8/1970
Doering Gosz von Allmen Johnson Sanchez Ehlert Prink Braeger Skeens Brennecke Timm Sr. Hastings Schmelzling Lundt	Richard Joseph R. Kenneth Arturo Elroy James Marvin Michael Richard Marvin Fredrick Hans Warner O.	6/12/2013 6/13/2013 7/8/2013 7/12/2013 7/19/2013 7/30/2013 8/13/2013 9/2/2013 9/4/2013 9/4/2013 10/6/2013 10/11/2013	1/22/1969	11/8/1970
Doering Gosz von Allmen Johnson Sanchez Ehlert Prink Braeger Skeens Brennecke Timm Sr. Hastings Schmelzling Lundt Hill	Richard Joseph R. Kenneth Arturo Elroy James Marvin Michael Richard Marvin Fredrick Hans Warner O. Charles	6/12/2013 6/13/2013 7/8/2013 7/12/2013 7/19/2013 7/30/2013 8/13/2013 9/2/2013 9/4/2013 9/4/2013 10/6/2013 10/11/2013 10/14/2013	1/22/1969	11/8/1970
Doering Gosz von Allmen Johnson Sanchez Ehlert Prink Braeger Skeens Brennecke Timm Sr. Hastings Schmelzling Lundt Hill Taubel	Richard Joseph R. Kenneth Arturo Elroy James Marvin Michael Richard Marvin Fredrick Hans Warner O. Charles Raymond	6/12/2013 6/13/2013 7/8/2013 7/12/2013 7/19/2013 7/30/2013 8/13/2013 9/2/2013 9/4/2013 9/4/2013 10/6/2013 10/11/2013 10/14/2013 10/15/2013 10/27/2013	1/22/1969	11/8/1970
Doering Gosz von Allmen Johnson Sanchez Ehlert Prink Braeger Skeens Brennecke Timm Sr. Hastings Schmelzling Lundt Hill Taubel Nielsen	Richard Joseph R. Kenneth Arturo Elroy James Marvin Michael Richard Marvin Fredrick Hans Warner O. Charles Raymond Arthur	6/12/2013 6/13/2013 7/8/2013 7/12/2013 7/19/2013 7/30/2013 8/13/2013 9/2/2013 9/4/2013 10/6/2013 10/11/2013 10/14/2013 10/15/2013 10/27/2013	1/22/1969	11/8/1970
Doering Gosz von Allmen Johnson Sanchez Ehlert Prink Braeger Skeens Brennecke Timm Sr. Hastings Schmelzling Lundt Hill Taubel Nielsen Burton	Richard Joseph R. Kenneth Arturo Elroy James Marvin Michael Richard Marvin Fredrick Hans Warner O. Charles Raymond Arthur Francis	6/12/2013 6/13/2013 7/8/2013 7/12/2013 7/19/2013 7/30/2013 8/13/2013 9/2/2013 9/4/2013 10/6/2013 10/11/2013 10/14/2013 10/15/2013 10/27/2013 10/27/2013 11/26/2013	1/22/1969	11/8/1970
Doering Gosz von Allmen Johnson Sanchez Ehlert Prink Braeger Skeens Brennecke Timm Sr. Hastings Schmelzling Lundt Hill Taubel Nielsen Burton Weiland	Richard Joseph R. Kenneth Arturo Elroy James Marvin Michael Richard Marvin Fredrick Hans Warner O. Charles Raymond Arthur Francis Gary	6/12/2013 6/13/2013 7/8/2013 7/12/2013 7/19/2013 7/30/2013 8/13/2013 9/2/2013 9/4/2013 10/6/2013 10/11/2013 10/14/2013 10/15/2013 10/27/2013 10/27/2013 11/26/2013 12/1/2013	1/22/1969	11/8/1970
Doering Gosz von Allmen Johnson Sanchez Ehlert Prink Braeger Skeens Brennecke Timm Sr. Hastings Schmelzling Lundt Hill Taubel Nielsen Burton Weiland Clark	Richard Joseph R. Kenneth Arturo Elroy James Marvin Michael Richard Marvin Fredrick Hans Warner O. Charles Raymond Arthur Francis Gary John T.	6/12/2013 6/13/2013 7/8/2013 7/12/2013 7/19/2013 7/30/2013 8/13/2013 9/2/2013 9/4/2013 10/6/2013 10/11/2013 10/14/2013 10/15/2013 10/27/2013 10/27/2013 11/26/2013 12/1/2013 12/8/2013	1/22/1969	11/8/1970
Doering Gosz von Allmen Johnson Sanchez Ehlert Prink Braeger Skeens Brennecke Timm Sr. Hastings Schmelzling Lundt Hill Taubel Nielsen Burton Weiland	Richard Joseph R. Kenneth Arturo Elroy James Marvin Michael Richard Marvin Fredrick Hans Warner O. Charles Raymond Arthur Francis Gary	6/12/2013 6/13/2013 7/8/2013 7/12/2013 7/19/2013 7/30/2013 8/13/2013 9/2/2013 9/4/2013 10/6/2013 10/11/2013 10/14/2013 10/15/2013 10/27/2013 10/27/2013 11/26/2013 12/1/2013	1/22/1969	11/8/1970

Harn	Mark	1/18/2014		
Gibbs	Charles	1/23/2014		
Scheig	Henry	2/3/2014		
Kallio	Robert W.	2/14/2014		
Tock	Edward	2/14/2014		
Smith	Philip	3/4/2014		
Harper	Glenn	3/9/2014		
Mueller	Bruce	5/10/2014		
DeFord	Joshua	6/10/2014		
Klemp	Clyde	6/13/2014		
Haas	Louis A.	7/10/2014		
Pooler	Larry	8/3/2014		
Walker	Gordon	8/14/2014		
Voigt	Steven	8/26/2014		
Managan	Thomas	9/8/2014		
Barry	John	9/10/2014		
Alsbury	Charles R.	9/22/2014		
Waters	Emery	11/9/2014		
Miller	George	11/15/2014		
Kowald	Margaret	11/18/2014	8/28/1950	11/1/1972
Porter	David	12/17/2014		
Stark	James J.	12/20/2014		
Filen	James	12/22/2014		
Huven	James	12/27/2014		
Wingert	Eugene	1/1/2015		
Hurst	Harry	1/2/2015		
Janssen	James	1/5/2015		
Tralongo	Salvatore	1/6/2015		
Schubbe	Burnell	1/9/2015		
Mueller	Lloyd	1/14/2015		
Moder	Luke	2/3/2015		
Newhouse	Eugene	3/11/2015		
Jury	Donald	3/14/2015		
Skeens	Lowell	3/16/2015		
Graham	Michael	3/27/2015		
Puffer	Richard	4/28/2015		
Ward	Richard	6/2/2015		
Errington	William	6/6/2015		
Feavel	Robert	6/13/2015		
Scheibe	Harold	6/22/2015		
Kuebler	james	8/14/2015		
Besch	Donald	8/31/2015		
Hoffman	Archabald	9/7/2015		
Wolff	Lyle	9/8/2015		
Kuschel	Omar	9/10/2015		
Doire Sr.	George	10/3/2015		
Landmann	Ted	10/21/2015		

Sawyers	Robert	10/23/2015		
Hawkins	Robert, B	11/11/2015		
Johnson	Stanley	12/9/2015		
Thompson	John Jack""	12/11/2015		
Waugus	Glenne	12/15/2015		
Schutte	Frederick	12/16/2015		
Rice	Otis	12/17/2015	11/13/1942	1/11/1946
Wick	Raymond M.	12/24/2015	• •	
Gennigen	Paul W.	1/14/2016		
Reynebeau	Richard	1/30/2016		
Thao	Yeng Pao	2/25/2016		
Kamine	Reinhart	2/27/2016		
Schmelzer	Eugene R.	3/14/2016		
McCrory	Robert G.	3/21/2016		
Vaughan	James J.	3/24/2016		
Ramsay	William	4/1/2016		
Kamphuis	Jerome	4/13/2016		
Schoen	William	4/14/2016		
McGowan	John F.	7/4/2016		
Kasten	Stephen	7/7/2016		
Ultang	James	7/25/2016		
Strutz	Donald	8/13/2016		
Hulsey	Fred	8/13/2016		
Kuusisto	Ronald, Sr.	8/27/2016		
Hawley	David L.	9/14/2016		
Spencer	Frank Sibley	9/16/2016	9/22/1942	12/15/1945
Radtke	John	10/28/2016		
Miller	James	10/28/2016		
Bittorf	Fred	11/6/2016		
Gabrielson	Floyd	11/30/2016		
Brueggemann	Richard	11/30/2016		
Reetz	Wayne	12/29/2016		
Kottke	Jack E.	12/30/2016		
Porlier	George	1/27/2017		
Jewell	Clifford	3/10/2017		
Kowald	Roger	4/1/2017	3/1/1951	8/1/1952
Griffin	Gary	4/6/2017		
Hayford	Donald	5/15/2017		
Walker	Thomas L.	5/28/2017		
Lindloff	William K.	6/3/2017		
Parker	Ronald A.	6/18/2017		
Parker	John M.	6/26/2017		
Schroeder	Arthur	7/24/2017		
Olson	Alton Arthur	8/28/2017		
Lee	O. Richard	9/2/2017		
Neveau	Alfred G.	9/2/2017		
Kohl	Charles	9/12/2017		

Stephan	John J.	9/14/2017		
Allinger	Don	9/23/2017		
Van Zeeland	Larry	10/16/2017		
Marcinek	Robert	10/25/2017		
Koestner	Robert	11/8/2017	5/29/1943	1/26/1946
Sanger	Herbert J.	11/30/2017		
DeFord	Rodney	12/1/2017		
Groth	Norman C.	12/4/2017	5/28/1965	12/10/1968
Lenz	William C.	12/4/2017		
Lemke	Howard	12/6/2017		
Zimmerman	Arnold D.	12/9/2017		
Nygaard	Erick Dan	12/11/2017		
Hansen	Allen J.	12/21/2017		
Conn	Timmy Alan	2/13/2018		
Lor	Nhia	2/25/2018		
Zuehlke	Maryln	2/28/2018		10/4/1958
Clements	Douglas	3/20/2018		10, 1, 1330
Schultz	Donald	4/4/2018		
Burton	Norman John	4/14/2018		
Cook	Allen	5/8/2018		
Sabater-Tirado	Frank	5/16/2018	3/30/1988	2/14/2001
Tracanna	Peter N.	5/20/2018	3/30/1300	2/14/2001
Walter	Robert	5/29/2018		
Schroeder	Robert D.	6/4/2018		
Latzko	Robert	6/6/2018		
O'Brien	George, Jr.	6/6/2018	5/11/1945	
Jorstad	Jerome L.	6/13/2018	3/11/1343	
Bennett	Michael J.	6/25/2018		
Bierman	Gerald C.			
Buesing	Ralph A.	7/5/2018 7/7/2018		
•	·	• •		
Hesse	Harold	8/8/2018		
Godschalx Ossian	Maria William Franklin Frank""	8/8/2018		
		8/24/2018		
Towner	Thomas J.	8/25/2018		
Metko	Ronald	9/3/2018		
Schwendler	Carl	9/5/2018		
De Bruin	Mark L	9/10/2018		
Remley	Samuel G.	10/4/2018		
Jakl	Dennis A.	12/6/2018		
Felzer	Theodore Ted""	12/25/2018		
Trams	Curtis D.	1/1/2019		
Meltz	Ramona	1/7/2019		
Steiner	Chester	2/18/2019		
Garvey	Dan	2/26/2019		
DeFord Sr.	Marquito L.	3/27/2019		
Keller	Charles E.	4/20/2019		
Wolff	Glen	5/2/2019		

Masshaldon	David M	F /12 /2010		
Mossholder	David M.	5/13/2019		
Lamers	Stephen E.	5/25/2019		
Cerbolles	Rudolfo Rudy""	5/26/2019		
Wood	Grayson	6/3/2019		
Hoppe	Leo M.	6/11/2019		
Guyon	William J.	6/11/2019		
Carroll	Bret C.	7/11/2019		
Derks	Larry R.		11/20/1956	11/15/1958
Perry	Norman R.	8/27/2019		
Endlich	James H.	9/19/2019		
Vanden Boomen	Arnold	12/11/2019		
Buss	Rick Thomas	1/20/2020		
Koleske	James	2/3/2020		
Svetlauskas	James	2/11/2020		
Heil	Stephen J.	3/12/2020		
Lewis	Valerie M.	4/11/2020		
Sell	David A.	4/16/2020		
Boldt	Oscar C.	6/9/2020		
Bourassa	Michael J.	7/16/2020		
Watry	Robert P.	7/31/2020		
LaCount	Bruce	8/10/2020		
Blom	Dennis P.	8/13/2020		
Skeens	Sharon	8/29/2020		
Prentice		9/2/2020		
	Eldon Nathaniel (Jr.)	· ·		
Sparks	Dan	9/4/2020		
Plank	David	9/30/2020		
Dahms	Michael C.	10/22/2020		
Xiong	Neng	12/11/2020		
Chapman	Clyde K. (Jr.)	12/12/2020		
Schafelke	Gerald Jerry" B."	1/19/2021	7/30/1953	7/29/1955
Boughton	Robert	2/7/2021		
Wrege	Marvin	2/22/2021		
Taylor	Kenneth D.	5/2/2021		
Knapp	Luke		08/18/1864	10/26/1865
Patton	Zordaster		07/16/1861	01/20/1862
Adsit	F. E.		10/01/1861	09/01/1863
Robinson	G. L. Prt.			
Fenno	Miles H.		08/15/1862	12/30/1862
Cobs	Rudolph J.			
**Holmes	Burton H.			
Boyden	Edward			
Isenberg	William			
Beach	S. E.			
Richards	James E.		05/20/1863	10/01/1863
Everetts	A. B.		,, 1000	-,,
Brown	J. G.		12/31/1861	01/07/1865
Snell	George		12/31/1001	01/0//1003
SHEII	George			

Conner James G.
Fraser William
Wilson Francis G.
Huckins George

06/28/1861 08/14/1862 05/14/1864 09/16/1864

War	Branch of Service	Location
Civil War	United States Army	1_20_W_1
Civil War	United States Army	G_37_X_12
Civil War	United States Army	T_38_X_6
Civil War	United States Army	M_78_X_30
Civil War	United States Army	K_110_N_10
Civil War	United States Army	D_31_X_9
Civil War	United States Army	F_39_X_2
Civil War	United States Army	K_20_X_8
Civil War	United States Army	D_52_X_3
Civil War	United States Army	T_53_X_1
	United States Army	1_11_X_5
Civil War	United States Army	D_49_X_11
Civil War	United States Army	F_55_X_26
Civil War	United States Army	E_31_X_1
	United States Army	E_17_X_6
Civil War	United States Army	E_36_X_1
Civil War	United States Army	U_38_X_1A
Civil War	United States Army	D_1_X_13
Civil War	United States Army	D_62_X_8
Civil War	United States Army	F_36_X_5
Civil War	United States Army	C_3_X_5
Civil War	United States Army	U_1_X_5
Civil War	United States Army	T_63_X_11
Civil War	United States Army	D_66_X_4
Civil War	United States Army	K_65_X_3
Ci. :I Mara	United States Army	G_2-4-5_X_1
Civil War	United States Army	D_83_X_4
Civil War Civil War	United States Army United States Army	F_56_X_4
Civil War	United States Army	G_47_X_1 19_36_X_2
Civil War	United States Army	F_22_X_4
Civil War	United States Army	1_22_^_4 12_53_X_2
Civil War	United States Army	K_84_X_2
Civil War	United States Army	E_60_X_1
Civil War	United States Army	E 10 X 3
Civil War	United States Army	I_30_X_1
Civil War	United States Army	M_64_X_10
Civil War	United States Army	K_92_X_12
Civil War	United States Army	G_67_X_1
Civil War	United States Army	 D_75_X_7
Civil War	United States Army	 I_33_W_3
Civil War	United States Army	 11_34_N_2
Civil War	United States Army	D_26_X_1
Civil War	United States Army	 F_19_X_5
Civil War	United States Army	17_75_X_1
Civil War	United States Army	K_26_X_3

Civil War	United States Army	11_38_N_2
Civil War	United States Army	K_21_X_1
Civil War	United States Army	1_12_X_5
Civil War	United States Army	T_33_X_2
Civil War	United States Army	I_3_N_1
Civil War	United States Army	U_26_X_6
Civil War	United States Army	T_54_X_1
Civil War	United States Army	M_72_X_17
Civil War	United States Army	G_9_X_4
Civil War	United States Army	D_94_X_2
Civil War	United States Army	K_9_X_21
Civil War	United States Army	D_66_X_7
Civil War	United States Army	12 41 X 4
Civil War	United States Army	N_84_X_2
Civil War	United States Army	T_39 & 40_X_19
Civil War	United States Army	G_53_S_2
Civil War	United States Army	M_48_X_2
Civil War	United States Army	F_11_X_2
Civil War	United States Army	 N_79_X_3
Civil War	United States Army	D_98_X_3
Civil War	United States Army	D_29_X_1
Civil War	United States Army	N_76_W_2
Korean War	United States Army	E_14_S_2
Civil War	United States Army	F_56_X_1
Civil War	United States Army	N_1_X_1
Civil War	United States Army	F_63_E_8
Civil War	United States Army	K_68_S_3
Civil War	United States Army	10_6_W_1
Civil War	United States Army	N_24_X_1
Civil War	United States Army	G_89_X_10
Civil War	United States Army	M_46_X_48
Civil War	United States Army	D_1_X_7
Spanish American War	United States Army	1_11_X_4
Civil War	United States Army	H_36_X_6
Civil War	United States Army	10_49_X_6
Civil War	United States Army	N_40_W_1
Civil War	United States Army	D_76_E_9
Spanish American War	United States Army	R_7_E_1
Civil War	United States Army	K_3_X_1
Spanish American War	United States Army	E_35_X_3
Civil War	United States Army	T_52_X_2
Civil War	United States Army	I_13_W_3
Civil War	United States Army	M_54_X_44
Civil War	United States Army	N_41_E_1
Civil War	United States Army	G_89_X_3
Civil War	United States Army	T_64_X_6
Civil War	United States Army	R_5_W_2

Civil War	United States Army	M_56_X_6
Civil War	United States Army	K_94_S_8
Civil War	United States Army	D_97_X_4
Civil War	United States Army	E_35_X_4
Civil War	United States Army	F_31_X_2
Spanish American War	United States Army	R_4_W_1
Civil War	United States Army	R_14_X_1
Spanish American War	United States Army	R_15_X_1
Civil War	United States Army	T_26_X_5
Civil War	United States Army	M_47_X_53
Civil War	United States Army	H_22_E_3
Civil War	United States Army	N_94_W_2
Civil War	United States Army	M_41_E_1
Civil War	United States Army	T_59_X_3
Civil War	United States Army	12_33_X_4
Civil War	United States Army	M_47_X_56
Spanish American War	United States Army	D_59_X_4
Civil War	United States Army	R_7_W_2
Civil War	United States Army	R_37_X_1
Civil War	United States Army	1_13_X_1
Civil War	United States Army	G_59_X_8
Civil War	United States Army	9_12_X_7
Civil War	United States Army	2_3_X_2
Civil War	United States Army	11_9_S_1
Civil War	United States Army	10_24_X_1
Civil War	United States Army	I_45_X_9
Civil War	United States Army	K_79_X_1
Civil War	United States Army	D_36_E_1
Civil War	United States Army	M_77_N_3
Civil War	United States Army	G_71_X_5
Civil War	United States Army	N_95_X_2
Civil War	United States Army	N_53_N_1
Spanish American War	United States Army	L_40_X_2
Civil War	United States Army	N_70_X_1
Civil War	United States Army	G_2-4-5_X_10
Civil War	United States Army	E_65_X_3
Civil War	United States Army	C_26_X_2
Civil War	United States Army	8_5_X_2
Civil War	United States Army	1_10_X_1
Civil War	United States Army	M_48_X_3
Civil War	United States Army	E_17_X_9
Civil War	United States Army	E_47_X_5
Civil War	United States Army	E_15_X_1
Civil War	United States Army	10_29_W_11
Civil War	United States Army	16_55_X_1
Civil War	United States Army	M_80_X_20
Civil War	United States Army	D_30_X_2

Civil War	United States Army	F_34_X_5
Civil War	United States Army	N_35_W_1
Civil War	United States Army	F_53_X_2
Civil War	United States Army	R_4_W_3A
Civil War	United States Army	K_59_X_2
Civil War	United States Army	D_6_X_6
Civil War	United States Army	H_9_N_2
Civil War	United States Army	14_33_E_1
Civil War	United States Army	19_28_E_2
Civil War	United States Army	10_32_X_2
Civil War	United States Army	14_34_X_1
Civil War	United States Army	N_57_E_2
Civil War	United States Army	14_8_E_1
Civil War	United States Army	K_111_S_1
Civil War	United States Army	14_5_X_2
Civil War	United States Army	E_29_X_2
Civil War	United States Army	E_1_X_8
Civil War	United States Army	C_16_X_10
Civil War	United States Army	D_1_X_5
Civil War	United States Army	M_48_X_1
Civil War	United States Army	O_55_X_1
Spanish American War	United States Army	O_43_S_5
Civil War	United States Army	K_95_X_2
Civil War	United States Army	17_70_W_1
Civil War	United States Army	R_12_X_4
Civil War	United States Army	M_79_X_23
Civil War	United States Army	12_63_X_3
Civil War	United States Army	17_28_N_1
Civil War	United States Army	G_54_X_3
Civil War	United States Army	17_27_S_1
Civil War	United States Army	17_56_S_1
Civil War	United States Army	17_55_S_6
Spanish American War	United States Army	M_29_S_3
Civil War	United States Army	N_65_W_5
Civil War	United States Army	L_28_S_2
Civil War	United States Army	M_80_X_21
Civil War	United States Army	T_15_X_8
Civil War	United States Army	14_63_W_1
Civil War	United States Army	K_67_X_3
Civil War	United States Army	U_36_X_1
Civil War	United States Army	O_2_X_3
Civil War	United States Army	6_9_X_1
Civil War	United States Army	9_12_X_2
Spanish American War	United States Army	14_65_X_1
Civil War	United States Army	G_77_N_2
Civil War	United States Army	0_11_X_11
Civil War	United States Army	E_17_X_3

Civil War	United States Army	1_22_X_1
Civil War	United States Army	N_57_W_1
Civil War	United States Army	17_56_N_3
Civil War	United States Army	O_56_X_1
Civil War	United States Army	18_20_S_1
Civil War	United States Army	14_30_W_2
Civil War	United States Army	14_11_E_2
Civil War	United States Army	F_18_N_3
Civil War	United States Army	L_20_S_1
Civil War	United States Army	14_72_W_2
Civil War	United States Army	O_36_X_6
World War I	United States Army	D_38_X_6
Civil War	United States Army	N_74_X_1
Civil War	United States Army	F_36_X_9
Civil War	United States Army	F_43_S_2
World War I	United States Army	P_3_X_2
World War I	United States Army	14_9_X_5
World War I	United States Army	26_9_S_1
World War I	United States Army	P_3_X_1
World War I	United States Army	26_19_N_1
World War I	United States Army	11_6_S_1
World War I	United States Army	11_4_X_1
Spanish American War	United States Army	15_28_S_2
World War I	United States Army	O_79_X_1
World War I	United States Army	9_33_X_6
World War I	United States Army	18_10_N_4
World War I	United States Army	O_35_X_3
World War I	United States Navy	19_2_W_3
World War I	United States Army	17_87_X_5
World War I	United States Army	17_24_S_3
World War I	United States Army	9_44_X_1
World War I	United States Army	L_33_N_1
Civil War	United States Army	O_75_X_2
Civil War	United States Army	11_31_X_2
Civil War	United States Army	10_58_X_1
Civil War	United States Army	U_6_X_1
World War I	United States Army	10_5_W_4
Civil War	United States Army	O_16_S_2
Civil War	United States Army	10_37_X_1A
World War I	United States Army	15_13_S_3
World War I	United States Army	18_51_X_7
Civil War	United States Army	E_7_X_1
Civil War	United States Army	N_113_X_2
Civil War	United States Army	7_29_S_1
Civil War	United States Army	E_70_X_7
Civil War	United States Army	14_66_X_1
Spanish American War	United States Army	E_31_X_3

Civil War	United States Army	M_72_X_16
World War I	United States Army	O 49 X 7
World War I	United States Army	15_16_X_2
World War I	United States Army	15_29_X_1
World War I	United States Army	R_28_X_10
World War I	United States Army	2_32_X_1
Civil War	United States Army	
Civil War	•	O_32_X_3
	United States Army	6_13_X_4
Civil War	United States Army	29_20_X_1
World War I	United States Army	K_100_X_6
Civil War	United States Army	17_12_X_2
Civil War	United States Army	D_7_X_1
Civil War	United States Army	15_7_X_2
Civil War	United States Army	G_40_S_2
Civil War	United States Army	M_72_X_13
Civil War	United States Army	D_81_X_5
Civil War	United States Army	F_50_X_3
World War I	United States Army	29_18_X_1
Civil War	United States Army	26_9_N_1
Civil War	United States Army	1_12_X_1
Civil War	United States Army	U_10_X_11
Civil War	United States Army	26_3_N_1
World War I	United States Army	11_14_S_3
Civil War	United States Army	O_41_X_3
Civil War	United States Army	 D_64_E_3
Civil War	United States Army	M_64_X_12
Civil War	United States Army	M 64 X 11
Civil War	United States Army	26_40_S_1
World War I	United States Army	10_42_X_1
Civil War	United States Army	1_16_X_1
Civil War	United States Army	G_59_X_3
World War I	United States Navy	E_48_S_5
World War I	·	
World War I	United States Army	P_3_X_3
	United States Army	O_34_X_4
Civil War	United States Army	N_41_W_3
World War I	United States Navy	19_27_W_1
Civil War	United States Army	K_93_X_4
Civil War	United States Army	17_20_X_1
World War I	United States Army	26_12_N_1
World War I	United States Army	15_16_X_3
Civil War	United States Army	M_25_S_3
World War I	United States Army	14_49_E_1
World War I	United States Army	N_25_X_3
World War I	United States Army	23_45_S_1
Civil War	United States Army	16_38_X_11
World War I	United States Army	9_76_X_1
World War I	United States Army	O_88_X_1
	•	- <b>-</b>

World War I	United States Army	11_55_X_8
World War I	United States Army	3_20_X_3
Civil War	United States Army	T_31_X_4
Civil War	United States Army	E_67_X_7
World War I	United States Army	I_3_S_1
Spanish American War	United States Army	11_9_N_3
World War I	United States Army	9_58_X_1
Korean War	United States Army	14_13_X_6
World War I	United States Army	16_24_N_1
World War I	United States Army	23_23_S_1
Civil War	United States Army	O_43_S_1
Civil War	United States Army	N_96_X_3
Civil War	United States Army	D_8_X_2
Civil War	United States Army	K_97_X_2
World War I	United States Army	23_20_S_4
Civil War	United States Army	3_24_X_2
World War I	United States Army	E_56_X_11
World War I	United States Army	L_43_X_5
World War I	United States Army	N_96_X_1
World War II	United States Army	29_52_N_1
World War I	United States Army	25_20_X_1
Civil War	United States Army	17_102_X_2
Spanish American War	United States Army	L_41_X_5
World War I	United States Army	H_6_X_1
Spanish American War	United States Army	34_4_S_1
World War I	United States Navy	16_37_X_3
Spanish American War	United States Army	23_40_S_5
Spanish American War	United States Army	L_65_N_1
Civil War	United States Army	1_20_W_4
Civil War	United States Army	F_11_X_6
Civil War	United States Army	26_24_S_1
World War I	United States Army	23_5_X_9
Spanish American War	United States Army	R_8_X_1
Civil War	United States Army	23_5_X_7
Civil War	United States Army	O_90_X_1
World War I	United States Army	 I_9_E_1
World War I	United States Army	 23_5_X_8
World War I	United States Army	33_42_X_1
Civil War	United States Army	23_17_X_9
World War I	United States Army	10_18_W_5
World War I	United States Army	 25_13_S_1
Spanish American War	United States Army	O_77_S_2
Civil War	United States Army	14_20_E_4
Civil War	United States Army	E_47_X_9
World War I	United States Army	N_72_X_3
Spanish American War	United States Army	U_19_X_6
World War I	United States Army	23_11_X_7
	,	

World War I	United States Army	O_3_X_7
World War I	United States Army	U_32_X_4
World War I	United States Navy	P_63_N_1
World War I	United States Army	15_24_S_3
World War I	United States Navy	18_14_S_3
World War I	United States Army	10_26_W_4
World War I	United States Army	25_38_N_3
World War I	United States Marine Corps	17_66_X_8
World War I	United States Army	14_78_E_3
Civil War	United States Army	1_11_X_1
Spanish American War	United States Army	17_47_X_1
World War I	United States Navy	C_44.5_X_1
Peace Time	United States Marine Corps	O_54_W_3
Spanish American War	United States Navy	P_2_X_7
World War I	United States Navy	22_89_S_3
Civil War	United States Army	D_53_X_2
World War I	United States Army	22_36_X_1
Spanish American War	United States Army	L_47_X_4
World War I	United States Army	16_11_X_7
Civil War	United States Army	9_2_X_1
World War I	United States Army	N_7_X_3
World War I	United States Army	23_43_X_5
Civil War	United States Army	T_20_X_2
World War I	United States Army	9_43_X_3
World War II	United States Army	E_70_X_27
Spanish American War	United States Army	N_70_X_6
Spanish American War	United States Army	M_46_X_47
World War I	United States Army	P_2_X_11
World War I	United States Army	22_55_N_1
World War I	United States Army	P_2_X_12
World War I	United States Army	P_5_X_14
World War I	United States Army	O_34_X_6
Spanish American War	United States Army	E_31_X_4
Civil War	United States Army	M_64_X_9
World War I	United States Army	1_23_X_3
World War I	United States Army	22_61_X_12
World War I	United States Army	16_36_X_1
World War I	United States Army	17_17_X_12
Spanish American War	United States Army	25_22_X_2
Spanish American War	United States Army	17_48_X_7
World War I	United States Army	18_38_S_4
World War I	United States Army	26_3_S_2
Spanish American War	United States Army	11_41_N_5
World War II	United States Navy	H_25_W_3
World War I	United States Army	L_27_X_2
World War II	United States Army	16_2_X_4
World War I	United States Army	5_81_E_1

World War I	United States Army	6_64_N_1
World War I	United States Army	25_20_X_6
World War I	United States Army	10_66_W_6
World War II	United States Army	18_14_N_3
World War II	United States Navy	P_33_N_3
World War II	United States Army	G_44_N_3
World War I	United States Army	23_49_E_5
World War I	United States Army	9_52_X_5
World War II	United States Air Force	29_52_N_3
World War I	United States Army	10_56_X_2
Korean War	United States Air Force	K_75_X_2
World War II	United States Army	27_35_N_3
World War II	United States Army	11_20_W_4
World War I	United States Navy	L_31_X_3
World War II	United States Army	6_61_N_4
World War II	United States Navy	28_9_N_3
Spanish American War	United States Army	N_87_W_4
World War II	United States Army	25_25_S_4
World War II	United States Army	25_1_N_2
World War II	United States Navy	28_34_N_3
World War I	United States Army	17_9_X_1
World War I	United States Army	2_23_X_7
World War I	United States Army	10_56_X_4
World War I	United States Army	15_38_S_6
Spanish American War	United States Army	M_36_S_5
World War I	United States Army	T_44_X_8
Spanish American War	United States Army	M_54_X_43
World War I	United States Army	27_36_X_6
World War II	United States Army	23_35_S_3
World War I	United States Army	G_71_X_12
World War II	United States Army	17_97_X_6
World War I	United States Marine Corps	16_53_S_7
World War I	United States Army	29_68_X_6
World War I	United States Army	14_84_X_9
World War II	United States Air Force	O_73_S_3
World War I	United States Army	P_5_X_15
World War I	United States Army	19_42_S_3
World War II	United States Navy	14_34_X_10
World War I	United States Army	4_7_S_1
World War I	United States Army	1_12_X_8
World War I and World War II	United States Navy	L_16_X_3
World War I	United States Army	28_17_X_1
World War II	United States Navy	28_32_S_3
World War I	United States Army	N_75_W_5
World War I	United States Army	19_45_N_2
World War I	United States Army	11_19_X_3
World War I	United States Army	E_68_X_15

World War I	United States Army	R_34_X_9
VietNam War	United States Army	O_82_X_8
Spanish American War	United States Army	26_4_N_4
World War II	United States Navy	R_8_X_7
World War I	United States Navy	29_61_X_4
World War II	United States Marine Corps	V_41_X_4
Korean War	United States Army	22_74_N_3
World War I	United States Army	14_24_X_1
World War I	United States Army	H_3_X_7
World War II	United States Marine Corps	19_6_N_2
World War I	United States Army	G_92_S_5
Spanish American War	United States Army	I_34_X_11
World War I	United States Army	U_8_X_3
Peace Time	United States Army	33_24_S_1
World War I	United States Army	10_33_X_5
World War I	United States Army	H_17_X_13
World War I		9_3_X_10
Spanish American War	United States Army	23_42_S_4
World War I	United States Army	P_5_X_16
Spanish American War	United States Army	11_30_X_7
World War II	United States Navy	19_36_X_8
World War I	United States Army	29_18_X_4
World War I	United States Army	E_31_X_9
World War II	United States Army	P_58_N_6
Spanish American War	United States Army	11_41_N_7
World War I	United States Navy	M_33_S_5
World War I	United States Army	12_34_X_8
World War II	United States Army	15_12_S_2
World War I	United States Army	33_20_X_4
World War I	United States Army	19_39_N_3
World War I	United States Army	17_37_N_1
World War I	United States Army	14_2_W_6
World War I	United States Army	E_29_X_5
World War I	United States Army	G_90_S_4
Spanish American War	United States Army	6_14_W_4
World War I	United States Army	22_36_X_9
World War I	United States Army	10_65_X_10
World War I	United States Army	T_55_X_3
World War I	United States Army	28_32_S_1
World War I	United States Army	17_4_N_6
Spanish American War	United States Army	G_47_X_6
World War I	United States Army	23_32_X_7
World War I	United States Navy	14_24_X_4
Spanish American War	United States Army	12_67_X_7
World War I	United States Navy	18_46_N_6
World War I	United States Army	14_20_E_8
World War I	United States Army	17_39_S_4

World War I and World War II	United States Navy	P_5_X_17
World War I	United States Army	6_61_N_2
World War II	United States Army	9_75_X_4
World War I and World War II	United States Navy	26_2_X_3
World War I	United States Army	17_31_X_4
World War I	United States Army	 28_25_X_7
World War I	United States Army	28_25_X_1
World War I	United States Army	27_23_X_4
World War I	United States Army	14_6_E_4
World War II	United States Army	R 34 X 11
World War I	United States Army	29_41_X_5
World War I	United States Army	25_28_S_1
World War I	United States Army	K_75_X_5
World War I	United States Army	O_12_X_5
World War I	United States Army	6_49_S_1
World War I	United States Army	18_5_N_4
World War I	United States Army	19 6 SE 3
World War I	United States Army	33_49_N_8
World War I	United States Army	10 12 X 2
World War I	United States Army	10_12_X_2 14_51_X_5
World War I	United States Army	
World War II	•	7_16_X_5
	United States Army	15_33_X_8
World War I	United States Army	O_7_X_7
World War I	United States Army	6_31_X_9
World War I	United States Army	15_22_X_6
World War I	United States Army	27_11_X_12
World War I	United States Army	R_30_W_6
World War II and Korean War	United States Army	R_34_X_3
World War II	United States Navy	O_57_X_4
World War I	United States Army	22_88_NW_6
World War I	United States Army	N_70_X_7
World War II	United States Army	22_48_X_11
World War II	United States Navy	26_41_X_10
World War I	United States Army	14_56_W_3
World War II	United States Navy	D_71_X_9
World War I	United States Army	9_24_X_10
World War II	United States Army	V_37_W_4
World War I	United States Navy	P_5_X_18
World War I	United States Army	15_20_X_3
Spanish American War	United States Army	25_15_S_1
World War II	United States Army	K_20_X_3
World War I	United States Army	P_8_X_19
World War I	United States Army	P_8_X_20
World War I	United States Army	3_20_X_5
World War I	United States Army	N_8_X_9
World War I	United States Army	22_21_X_3
World War I	United States Army	18_38_S_5

World War II	United States Army	15_1_X_4
World War II	United States Army	6_56_X_8
World War I	United States Army	C_41_X_7A
Korean War	United States Air Force	23_2_X_11
World War I	United States Army	M_70_X_35
World War I	United States Army	11_43_N_5
World War I	United States Army	26_12_N_3
World War I	United States Army	6_21_X_1
World War I	United States Army	2_32_X_4
World War II	United States Navy	 22_56_N_4
World War I	United States Army	22_21_X_7
World War II	United States Army	L_62_X_5
World War II	United States Army	25_45_S_3
World War I	United States Army	 L_23_S_6
World War II	United States Army	 6_57_X_2
World War I	United States Army	28_28_S_5
World War I	United States Navy	6_56_X_3
Civil War	,	U_22_X_5
Peace Time	United States Navy	22_46_X_6
World War I	United States Army	22_46_X_12
World War I	United States Army	29_52_S_4
World War I	United States Army	9_24_X_9
World War I	United States Army	P_71_S_6
World War I	United States Army	28_28_S_3
World War I	United States Army	29_32_SE_6
World War I	United States Army	23_31_N_1
World War I	United States Army	G_26_N_1
World War I	United States Army	2_10_X_5
World War I	United States Army	10_56_X_10
World War II	United States Army	L_30_X_5
World War I	United States Army	D_69_X_C
World War II	United States Army	S_61_X_12
Peace Time	United States Army	32_29_X_1
Spanish American War	United States Army	M_46_X_46
World War II	United States Army	12_28_X_4
World War I	United States Army	29_54_N_4
World War II	United States Navy	19_41_X_21
World War I	United States Army	22_47_X_3
Peace Time	United States Army	25_11_X_2
World War II	United States Army	E_7_X_12
World War I	United States Army	17_9_X_6
World War II	United States Army	M_70_X_34
World War II	United States Navy	P_45_X_1
World War I	United States Army	6_30_X_5
World War I	United States Army	M_70_X_37
World War I	United States Army	5_87_E_2
World War I	United States Army	16_44_X_3

VietNam War	United States Army	25_13_S_4
World War II	United States Army	27_30_X_6
World War I	United States Army	22_69_S_5
World War I	United States Army	G_86_X_8
World War II	United States Navy	D_53_X_10
World War I	United States Army	26_10_S_3
Peace Time	United States Army	25_6_N_4
World War I	United States Army	27_35_N_1
World War I	United States Navy	33_56_X_10
World War I	United States Army	8_13_X_8
World War I	United States Army	22_21_X_1
World War I	United States Army	34_2_X_3
World War I	United States Army	S_21_X_4
World War I and World War II	United States Army	23_2_X_8
World War II	United States Army	25_9_X_9
World War I	United States Navy	M_62_X_39
World War I	United States Army	8_3_X_10
World War I	United States Army	M_54_X_45
World War I	United States Army	16_19_N_3
World War I	United States Army	15_8_X_3
World War I	United States Navy	16_17_X_3
World War I	United States Army	12_15_X_6
World War II	United States Army	9_29_X_5
World War II	United States Army	18_34_N_4
World War I	United States Army	34_17_X_5
World War II	United States Army	26_18_X_7
World War II	United States Army	M_78_X_32
World War I	United States Army	29_38_S_3
World War I and World War II	United States Army	17_103_X_4
Peace Time		9_39_X_8
World War I	United States Army	22_78_N_1
World War I	United States Army	N_34_X_3
World War I	United States Army	7_24_E_7
World War I	United States Army	P_53_S_6
Peace Time	United States Army	L_8_X_7
World War II	United States Army	29_9_N_4
World War II	United States Army	6_1_X_5
World War II	United States Army	H_33_N_3
World War II	United States Army	25_29_S_5
World War I	United States Army	26_43_X_7
World War II	United States Army	U_13_X_2
World War I	United States Army	9_9_E_1
World War I	United States Army	P_58_N_5
World War II	United States Army	 17_71_X_10
World War I	United States Army	10_50_X_3
World War I	United States Army	14_10_X_4
World War I	United States Army	11_33_SE_1
	•	<b>-</b>

Spanish American War	United States Army	D_3_X_10
World War I	United States Army	29_2_X_4
World War II	United States Army	26_6_X_4
World War II	United States Army	L_30_X_12
World War I	United States Army	C_29_X_C
World War I	United States Navy	29_23_S_6
World War I	United States Army	23_23_S_3
World War I	United States Army	14_45_X_12
World War I	United States Army	29_13_X_2
World War I	United States Army	7_13_X_1
World War I	United States Navy	 S_41_E_1
World War II	United States Army	M_34_X_9
World War I	United States Army	S_13_E_1
World War I	United States Army	12_15_X_9
World War I	United States Army	14_53_E_6
World War II	United States Navy	23_14_S_4
World War I	United States Army	16_35_S_10
World War II	United States Army	11_53_X_11
World War II	United States Army	L_73_N_5
World War II	United States Navy	R_14_X_6
World War II	United States Army	7_25_W_4
World War I	United States Army	14_83_X_9
Peace Time	United States Navy	M_62_X_41
World War I	United States Army	16_50_X_4
World War II	United States Army	22_81_S_4
World War I	United States Army	14_54_E_3
Korean War	United States Air Force	2_23_X_3
World War II	United States Army	22 34 X 9
World War I	United States Army	H_30_W_6
World War II	United States Navy	O_79_X_12
Spanish American War	United States Army	11_35_X_5
World War II	United States Army	29_63_X_8
World War I	United States Army	C_39_X_4
World War I	United States Army	V_35_W_4
World War I	United States Army	L 54 X 4
VietNam War	United States Army	M_47_X_51
World War I	United States Army	E 8 X 5
Peace Time	United States Army	L_53_N_1
World War I	United States Army	M_54_X_42
World War II	United States Army	16_4_X_3
World War I	United States Army	23_32_X_10
World War I	United States Army	2_35_E_3
World War II	United States Air Force	11_46_X_11
World War I	United States Navy	33_48_X_1
World War II	United States Army	22_53_X_4
World War II	United States Navy	K_7_X_5
World War II	United States Army	14_41_E_3
TTOTIC TECH II	omica states Aimy	<u>-</u>

World War II	United States Army	33_11_E_3
World War I	United States Navy	18_17_X_9
World War I	United States Army	29_65_W_1
World War II	United States Army	N_92_X_12
World War II	United States Navy	17_26_X_5
World War II	United States Army	D_71_X_13
VietNam War	United States Army	27_37_X_10
World War I	United States Army	6_17_X_6
World War I	United States Army	O_68_W_6
World War II	United States Navy	S_65_X_1
World War II	United States Army	L_21_S_2
World War II	United States Army	U_3_X_9
World War I	United States Army	22_20_X_1
	United States Army	K_72_X_4
World War I	United States Navy	25_5_S_3
World War II	United States Army	16_4_X_4
World War II	United States Navy	3_22_X_1
World War I	United States Army	25_6_N_5
World War II	United States Army	16_4_X_5
VietNam War	United States Army	P_60_X_7
World War II	United States Marine Corps	T_57_X_1
World War I	United States Army	27_11_X_10
World War I	United States Army	22_47_X_6
World War I	United States Army	10_58_X_5
Civil War	United States Army	6_43_N_1
VietNam War	United States Army	U_7_X_7
World War I	United States Army	17_69_X_8
World War I	United States Army	11_3_X_4
World War II	United States Army	27_21_X_1
World War II	United States Army	O_89_X_13
World War II	United States Army	17_43_S_4
World War II	United States Army	L_76_X_2
World War II	United States Army	4_39_X_1
World War II	United States Navy	N_71_X_6
World War II	United States Army	T_56_X_6
World War I	United States Army	O_76_S_6
World War I	United States Army	17_58_S_6
World War I	United States Army	4_40_S_5
VietNam War	United States Army	S_66_X_2
Peace Time	United States Navy	G_66_X_10
World War I	United States Navy	1_34-37_X_C
World War II	United States Army	16_39_N_1
World War I	United States Army	L_52_S_11
World War II	United States Army	17_1_X_8
World War II and Korean War	United States Navy	18_4_N_3
World War I	United States Army	2_26_X_5
World War II	United States Navy	V_31_X_1

Korean War	United States Air Force	18_11_X_9
World War I	United States Army	M_26_X_6
World War II	United States Army	32_29_X_5
World War II	United States Army	19_2_E_4
World War II	United States Army	O_45_X_8
World War II	United States Army	11_41_N_6
World War II	United States Navy	 29_13_X_12
World War II	United States Army	 26_42_X_7
World War I	United States Navy	33_43_S_4
World War II	United States Army	19 5 W 5
World War II	United States Army	V_34_X_7
World War II	United States Navy	22_86_S_3
Peace Time	omica states navy	O_72_X_7
World War I	United States Navy	O_89_X_6
World War II	United States Army	M_78_X_31
World War I	United States Army	I_3_S_4
Korean War	·	
	United States Marine Corps	7_23_X_11
World War II	United States Army	19_28_E_6
World War I	United States Army	17_105_N_3
World War I	United States Army	22_86_N_1
World War I	United States Army	27_18_X_6
VietNam War	United States Army	19_36_X_4
World War I	United States Army	8_7_X_9
Korean War	United States Army	V_33_X_6
World War I	United States Army	25_33_X_10
World War I	United States Army	G_17_N_9
World War II	United States Army	18_4_S_4
World War I	United States Navy	29_60_X_3
World War II	United States Army	16_2_X_8
World War II	United States Army	26_42_X_4
World War II	United States Army	19_40_S_16
World War I	United States Army	27_10_X_1
World War II	United States Army	10_52_X_10
	United States Army	T_39 & 40_X_14
World War I	United States Army	15_31_X_3
World War I	United States Army	K_86_X_2
World War II	United States Army	S_19_X_2
World War II	United States Army	11_21_X_10
World War I	United States Army	23_32_X_3
World War II	United States Army	M_46_X_49
World War II	United States Navy	P_8_X_21
World War II	United States Army	5_65_W_2
World War II	United States Army	23_39_X_6
World War II	United States Marine Corps	2_2_X_A
Peace Time	United States Army	22_59_X_12
World War I and World War II	United States Air Force	P_31_X_13
World War II	United States Army	K_124_S_1
	omed states miny	127_9_1

World War I	United States Army	6_41_SE_4
World War II	United States Navy	R_14_X_12
World War I	United States Army	L_54_X_1
Korean War	United States Army	H_12_X_3
World War II	United States Army	P_52_X_6
World War II	United States Navy	I_31_X_3
World War I	United States Army	25_32_S_1
World War II	United States Army	26_6_X_6
World War II	United States Navy	7_5_X_12
World War II	United States Navy	R_36_X_12
World War I	United States Army	S_53_X_1
World War II	United States Army	23_31_S_2
World War II	United States Army	25_17_SE_10
World War II	United States Marine Corps	L_74_X_2
World War II	United States Army	N_81_X_5
Korean War	United States Navy	18_1_N_6
World War II	United States Army	V_35_W_2
World War II	United States Navy	33_14_X_8
World War I	United States Navy	11_35_X_6
World War II	United States Navy	K_124_S_2
World War II	United States Army	O_94_X_5
World War II	United States Navy	P_40_X_1
VietNam War	United States Army	22_62_W_3
VietNam War	United States Army	19_47_X_5
World War I and World War II	United States Army	P_8_X_22
World War II	United States Army	D_69_X_D
World War II	United States Army	17_85_X_4
World War II	United States Navy	G_77_N_2
World War I	United States Army	17_21_X_12
World War II	United States Army	7_26_X_5
Korean War	United States Navy	M_47_X_52
World War I		O_92_X_2
World War II	United States Army	25_29_N_1
World War II	United States Army	17_61_X_4
World War I	United States Army	N_63_X_7
World War I	United States Army	D_69_X_A
World War I	United States Army	32_3_X_1
World War I	United States Army	32_4_X_1
World War II	United States Army	22_86_S_1
World War I	United States Navy	16_29_X_6
World War II	United States Army	16_6_X_5
Peace Time	United States Marine Corps	19_44_X_4
World War I	United States Army	27_37_X_7
World War I	United States Army	N_55_X_12
World War II	United States Navy	6_59_X_8
World War I	United States Navy	L_76_X_9
World War II	United States Army	P_63_N_3

World War II	United States Army	28_13_X_12
World War II		25_1_N_6
World War I	United States Army	16_44_X_6
World War I	United States Army	 25_37_N_6
VietNam War	United States Navy	17_62_S_6
World War II and Korean War	United States Army	M_56_X_8
World War II	•	
	United States Marine Corps	S_20_X_6
World War II	United States Army	26_9_S_4
World War I	United States Army	27_37_X_4
World War I	United States Army	M_62_X_38
VietNam War	United States Navy	M_79_X_22A
World War II	United States Army	33_32_X_1
World War II	United States Navy	26_11_X_6
World War II	United States Navy	29_47_X_10
World War I	United States Army	T_43_X_11
Peace Time	United States Army	 23_31_N_5
World War II	United States Army	9_16_X_9
World War II	United States Navy	3_26_N_6
World War II	United States Navy	28_13_X_7
	•	
World War II	United States Coast Guard	34_5_S_4
World War II	United States Army	M_47_X_54
World War II	United States Army	25_10_X_13
World War II	United States Army	28_45_X_1
World War I	United States Army	32_10_N_1
World War II	United States Navy	27_31_X_1
World War I	United States Army	27_23_X_7
World War I	United States Navy	26_11_X_10
World War I	United States Army	N_87_E_5
World War II	United States Army	 N_94_E_3
Korean War	United States Marine Corps	K_102_N_2
Korean War	United States Army	V_27_X_1
World War II	United States Army	6_36_S_6
VietNam War	•	
	United States Marine Corps	C_31_X_5
World War I	United States Army	26_19_S_3
World War II and Korean War	United States Army	23_51_X_4
	United States Navy	D_1_X_17
World War I	United States Army	29_15_X_5
World War II	United States Army	4_2_X_1
World War II and Korean War	United States Army	18_12_X_5
World War I	United States Marine Corps	S_61_X_11
World War II	United States Army	19_34_W_4
World War II	United States Air Force	17_1_X_7
World War II	United States Army	 29_24_X_4
World War II	United States Army	M_79_X_27
World War II	United States Army	22_59_X_7
World War II	United States Army	15_12_S_3
Korean War	•	
NOI Call Wal	United States Navy	9_53_SW_4

World War I	United States Army	17_76_X_8
World War II	United States Navy	11_2_X_8
World War II	United States Air Force	22_75_N_3
World War II	United States Army	V_30_X_2
World War II	United States Army	19_43_X_8
World War I	United States Army	K_2_X_14
VietNam War	United States Navy	33_21_X_4
World War II	United States Army	32_15_X_1
World War I	United States Army	22_20_X_7
World War II	United States Army	17_52_X_12
World War II	United States Army	28_9_N_6
World War II	United States Navy	E_31_X_6
Peace Time	United States Air Force	M_47_X_55
World War II	United States Army	I_8_E_1
World War II	United States Army	19_40_S_8F
World War II	United States Army	T_58A_X_1
World War II	United States Army	P_8_X_23
World War II	United States Marine Corps	L_75_X_3
World War II	United States Army	M_56_X_5
World War II	United States Navy	26_7_X_12
World War II	United States Army	6_47_X_3
World War II	United States Army	7_5_X_1
World War I	United States Army	1_34-37_X_E
World War I	United States Army	T_39 & 40_X_17
World War II	United States Army	23_31_S_5
World War II	United States Army	L_22_S_6
World War I	United States Navy	19_24_W_2
World War II	United States Navy	M_47_X_50
World War II	United States Army	18_4_N_4A
World War II	<b>United States Marine Corps</b>	M_2_N_7
World War I	United States Army	22_54_S_6
World War II	United States Army	O_15_X_2
	United States Navy	L_69_X_7
World War II	United States Army	P_54_X_1
Korean War and VietNam War		G_49_N_5
Peace Time	United States Army	M_79_X_26
VietNam War	<b>United States Marine Corps</b>	7_27_X_4
World War II	United States Army	M_44_X_4
World War II	United States Army	33_18_X_1
World War I	United States Army	N_72_X_4
World War II	United States Army	4_11_X_5
World War II	United States Navy	17_42_X_10
VietNam War	United States Navy	23_36_W_11
World War II	United States Army	3_1_X_6
World War II	United States Army	26_17_X_8
VietNam War	United States Air Force	28_20_X_2
Peace Time	<b>United States Coast Guard</b>	2_19_X_4

Korean War	United States Marine Corps	2_23_X_15
Korean War	United States Navy	2_22_X_1
World War II	United States Army	S_39_X_12
World War I	United States Army	
World War II	•	7_10_X_2
	United States Marine Corps	25_11_X_11
World War II	United States Army	22_62_E_8
World War I	United States Army	I_9_W_3
World War I	United States Army	M_37_X_4
World War II	United States Army	8_10_W_11
Korean War	United States Marine Corps	F_9_S_11
World War II	United States Navy	U_19_X_12
World War II	United States Army	E_65_X_8
Korean War	United States Army	U_3_X_13
World War II	United States Army	14_13_X_3
World War I	United States Army	27_49_X_10
World War II	United States Marine Corps	4_2_X_6
World War I	United States Army	9_72_X_10
World War II	United States Army	22_40_X_5
World War I	United States Army	N_64_W_3
World War II	United States Army	3_29_X_1
World War II	United States Army	29_24_X_10
World War II and Korean War	United States Army	18_20_S_3
Korean War	United States Army	22_18_X_8
World War II	United States Navy	4_20_X_5
World War II	United States Army	 22_43_S_6
World War II	United States Army	6_61_S_2
World War II	United States Navy	 M_56_X_7
World War II	United States Army	28_39_X_1
World War II	United States Army	33_22_X_1
World War II	United States Army	14_54_W_6
World War II	United States Army	O_39_X_4
World War II	United States Navy	25 11 X 12
World War II	United States Army	7_2_N_10
World War II	United States Coast Guard	22_45_X_12
World War II	United States Army	T_39 & 40_X_20
World War II	United States Coast Guard	15_32_X_4
World War II		
World War II	United States Army	D_45_X_1
	United States Army	6_62_X_4
World War II	United States Army	3_37_X_5
World War II	United States Army	V_34_X_3
N	United States Army	S_18_X_6
VietNam War	United States Navy	P_36_X_12
Peace Time	United States Navy	2_38_X_8
World War II	United States Army	14_6_E_3
World War II	United States Army	I_42_X_6
VietNam War	United States Army	S_30_X_5
Korean War	United States Air Force	M_48_X_4

World War I	United States Army	26_7_X_6
World War II	United States Army	C_39_X_2
World War II	United States Navy	33_26_X_3
World War II	United States Army	11_24_N_6
VietNam War	United States Air Force	3_40_N_1
World War II and Korean War	United States Army	16_24_S_6
Korean War	United States Navy	6_38_X_6
VietNam War	United States Army	18_21_X_9
World War II	United States Navy	S_62_X_12
World War II	United States Army	33_18_X_12
World War II	United States Army	22_49_X_10
	United States Army	MAUS_101_3_C
Peace Time	United States Army	D_81_X_11
World War II	United States Army	33_7_X_1
Peace Time	United States Army	M_68_X_9
World War II	United States Army	3_18_X_12
World War I	United States Army	34_12_N_3
VietNam War	United States Navy	25_16_S_6
World War I	United States Navy	11_47_X_6
World War II and Korean War	United States Navy	3_14_S_2
World War II	United States Army	V_33_X_10
Korean War	United States Army	M_80_X_21-A
World War II	United States Marine Corps	2_6_X_23
World War II	United States Army	C_32_X_4
Peace Time	United States Army	M_47_X_57.5
World War II	United States Army	14_79_X_3
World War II	United States Navy	12_17_X_11
World War II	United States Air Force	P_32_X_10
World War II	United States Navy	MAUS_104_5_G
World War II	United States Navy	22_18_X_2
World War II	United States Navy	R_39_W_17
World War II	United States Army	R_28_X_15
World War II	United States Navy	P_18_X_5
Korean War and VietNam War	United States Army	P_8_X_24
Korean War	United States Army	E_61_N_8
World War II	United States Army	M_48_X_59
Peace Time	United States Army	N_100_E_1
Korean War	United States Army	3_36_X_2
Korean War	United States Marine Corps	11_14_N_7
Korean War	United States Army	O_99_N_4
World War II	United States Army	D_1_X_27
Peace Time	United States Army	33_46_X_10
World War I and World War II	United States Army	G_2-4-5_X_13B
World War II	United States Navy	15_22_X_11
World War II	United States Army	D_1_X_41
World War II	United States Air Force	MAUS_201_6_A
VietNam War	United States Army	7_27_X_5

United States Air Force	G_26_N_4
United States Army	19_24_NE_4
United States Army	22_74_S_3
United States Navy	S_37_X_7
United States Army	4_31_X_1
United States Army	T_21_X_7
United States Air Force	O_67_X_7
United States Navy	33_25_X_6
<b>United States Coast Guard</b>	M_44_X_1
United States Army	14_79_X_8
United States Army	33_53_X_3
United States Army	P_27_X_8
United States Army	D_27_X_14
United States Navy	22_81_S_1
United States Army	26_33_X_11
United States Navy	P_40_X_6
United States Army	18_4_N_6
United States Army	3_36_X_6
United States Army	32_22_X_1
United States Army	15_26_N_6
US Army and Air Force	O_49_X_9
United States Army	32_15_X_3
United States Air Force	MAUS_201_2_A
United States Navy	I_37_X_3
United States Army	MAUS_101_6_G
United States Army	M_66_X_12
United States Army	C_36_X_3
United States Navy	33_48_X_12
United States Army	12_22_X_8
United States Navy	M_46_X_99
United States Army	26_43_X_9
United States Air Force	19_1_E_12
United States Navy	7_23_X_10
United States Navy	26_39_X_6
United States Army	M_67_X_3
United States Army	M_46_X_97
United States Army	S_48_X_7
United States Army	M_48_X_60
United States Air Force	22_84_X_3
United States Air Force	M_44_X_6
United States Navy	2_6_X_10
United States Air Force	3_13_X_2
United States Army	M_46_X_98
United States Army	V_33_X_4
United States Army	 18_20_S_4
United States Army	 14_53_W_4
United States Army	M_48_X_61
·	<b>-</b>
	United States Army United States Navy United States Army United States Army United States Army United States Air Force United States Coast Guard United States Army United States Air Force United States Air Force United States Air Force United States Air Force United States Army

		United	States Army		12_77_X_8	
World War II		United	States Army		22_57_N_1	
		United	States Army		M_54_X_96	
Peace Time		United	States Air Fo	rce	22_41_X_3	
World War II		United	States Army		3_14_S_3	
World War II		United	States Army		12_43_X_5	
Peace Time		United	States Army		24_31_X_1	
Peace Time		United	States Army		4_37_X_17	
World War II		United	States Army		M_54_X_94	
Peace Time		United	States Navy		4_41_X_15	
Korean War		United	States Army		D_81_X_9	
World War II		United	States Air Fo	rce	V_25_X_5	
World War II		United	States Army		25_8_X_3	
World War II		United	States Army		11_26_S_6	
World War II			States Army		32_24_X_6	
World War II		United	States Army		M_31_S_5	
World War II		United	States Army		G_80_X_11	
Korean War		United	States Army		33_30_X_3	
World War II			States Air Fo		MAUS_104_2_0	3
World War II		United	States Army		19_47_X_3	
World War II		United	States Navy		6_15_E_4	
Korean War		United	States Army		D_1_X_24	
World War II		United	States Army		18_1_S_4	
VietNam and D	esert Storm		States Army		MAUS_101_3_0	
World War II			States Air Fo		MAUS_202_4_A	4
World War II			States Navy		23_21_X_12	
World War II			States Army		L_51_X_6	
World War I			States Army		34_4_S_6	
World War II			States Army		P_32_X_11	
World War II			States Army		6_20_N_2	
World War I			States Air Fo		7_25_W_6	
World War II			States Army		4_41_X_4	
World War II			States Army		M_54_X_95	
World War II			States Army		14_41_E_4	_
World War II			States Army		MAUS_201_5_0	3
Korean War			States Army		27_33_X_1	
World War II			States Army		E_70_X_13	
World War II			States Navy		4_37_X_10	
World War II			States Coast		33_23_X_2	
Korean War			States Army		O_14_X_4	
Peace Time			States Army		33_52_N_14	
Korean War			States Army		25_22_X_8	
Peace Time			States Marin	•	8_16_X_6	
Peace Time			States Army		V_24_X_11	
World War II		united	States Army		25_2_X_7	
NA/ milel NA/ 11		11.29	Ct-1		V_24_X_11	
World War II		United	States Marir	ie Corps	M_48_X_62	

VietNam War	United States Army	V_20_X_8
World War II	United States Air Force	V_33_X_21
World War II	United States Air Force	3_8_X_12
World War II	United States Army	L_70_X_1
World War II	United States Army	O_32_X_5
Peace Time	United States Army	M_54_X_93
World War I	United States Army	 N_35_E_5
Korean War	United States Army	3_7_X_5
Peace Time	United States Navy	5_31_X_18
World War II	United States Navy	32_18_N_4
World War II	United States Army	MAUS_104_3_F
VietNam War	United States Army	F_55_X_14
World War II	United States Navy	6_36_S_4
World War II	United States Army	R_31_X_8
Korean War	United States Air Force	0 55 X 5
World War II	United States Army	R_34_X_12
World War II	•	
	United States Navy	15_16_X_7
Korean War	United States Army	22_31_X_12
Peace Time	United States Air Force	M_62_X_92
World War II	United States Army	27_48_X_11
	United States Navy	10_57_X_5
World War II		34_8_N_3
World War II	United States Navy	5_31_X_12
World War II	United States Army	17_2_S_9
World War II		R_27_X_12
World War II	United States Navy	19_15_W_2
World War II	United States Army	M_48_X_63
World War II	United States Army	17_17_X_9
Korean War	United States Army	M_56_X_64
World War II	United States Army	18_2_S_5
World War II	United States Army	25_39_S_3
Peace Time	United States Air Force	9_47_X_9
World War II	United States Army	S_65_X_3
World War II	United States Army	 S_7_X_9
	United States Army	V_30_X_8
World War II	United States Navy	23 33 N 3
World War II	United States Army	32_10_S_5
World War II	United States Army	P_58_S_4
Korean War	United States Army	S_34_X_3
World War II	United States Air Force	MAUS_201_5_F
World War II	United States Army	MAUS_104_4_C
Peace Time	United States Navy	M_56_X_65
World War II	United States Air Force	
World War II		15_23_N_5
	United States Army	27_37_X_12
Peace Time	United States Army	M_56_X_67
World War II	United States Navy	MAUS_201_8_G
World War II	United States Army	M_62_X_91

World War II	United States Army	29_33_X_5
World War II	United States Air Force	M_64_X_68
Korean War	United States Army	33_46_X_3
World War II	United States Army	O_92_X_9
World War I	United States Army	MAUS_202_7_G
World War II	United States Army	27_44_X_2
World War II	United States Army	 6_52_X_9
World War II	United States Army	4_20_X_2
World War II	United States Army	28_13_X_6
World War II	United States Army	P_15_X_10
World War II	United States Army	M_76_X_8
World War II	United States Army	29_66_X_6
VietNam War	United States Army	P_19_X_11
Peace Time	United States Army	M_64_X_69
World War II	United States Marine Corps	2_42_X_9
World War II	United States Navy	3_2_X_12
World War II	United States Army	25_38_S_4
World War II	United States Army	23_38_3_4 22 20 X 12
World War II	United States Army	S_8_X_7
World War II	United States Army	D_46_X_4
World War II	United States Army	15_13_N_2
World War II	United States Army	I_16_X_11
World War II	United States Navy	23_27_S_4
World War II	United States Navy	14_28_X_10
World War II	United States Air Force	17_36_X_8
World War II	United States Army	3_6_X_10
Peace Time	United States Navy	33_22_X_4
Korean War	United States Army	29_18_X_8
World War II	United States Air Force	18_22_X_6
Civil War	United States Army	D_74_X_5
VietNam War	United States Army	M_2_N_4
Korean War	United States Army	MAUS_201_3_E
World War II	United States Navy	28_19_X_4
World War II	United States Air Force	33_53_X_2
World War II	United States Army	27_33_X_4
World War I	United States Army	F_20_W_6
World War II and Korean War	United States Air Force	M_64_X_70
World War II	United States Navy	P_39_X_10
Korean War	United States Marine Corps	19_2_E_6
World War II	United States Army	32_26_X_1
Korean War and VietNam War	United States Army	 34_22_X_6
Korean War	•	MAUS_102_3_D
VietNam War	United States Army	27_33_X_7
VietNam War	United States Navy	V_20_X_2
World War II	United States Army	M_78_X_112
Korean War	United States Army	12_70_E_3
World War II	United States Army	E_63_X_8
- 1		

World War II	United States Army	14_78_E_5
World War II	United States Army	17_41_X_6
VietNam War	United States Army	P_59_X_3
Peace Time	United States Marine Corps	3_3_X_4
World War II	United States Army	I_16_X_12
World War II	United States Army	22_20_X_10
Peace Time	United States Air Force	28_16_N_8
Korean War	United States Army	MAUS_104_3_E
World War II	United States Air Force	4_1_X_1
VietNam War	United States Air Force	M_62_X_89
World War II	United States Army	10_63_E_6
World War II	United States Navy	L_11_X_5
World War II	United States Army	7_13_X_1
Korean War	United States Army	22_35_X_11
World War II	United States Navy	22_73_S_3
Korean War	United States Air Force	M_70_X_88
World War II	United States Army	25_15_N_6
World War II	United States Army	M_79_X_115
VietNam War	United States Air Force	19_40_S_11
Korean War	United States Air Force	27_32_X_4
World War II	United States Army	22_39_X_3
		17_74_W_3
Peace Time	United States Army	V_27_X_4
World War II	United States Navy	29_42_SW_5
World War II	United States Army	D_10_X_12
World War II World War II	United States Army	2_33_X_1
World War II	United States Army	22_57_S_6
World War II	United States Army United States Army	33_10_X_8 M 70 X 84
Korean War	United States Army	P_35_X_8
Korean War	United States Army	MAUS_104_4_D
World War II	United States Army	7_7_X_1
Korean War	United States Army	O_87_E_5
Korean War	United States Army	M_56_X_66
Peace Time	United States Army	3_33_X_10
Korean War	United States Navy	P_26_W_2
Korean War	United States Army	7_5_X_7
World War II	United States Navy	MAUS_101_3_G
World War II	United States Navy	D_46A_X_1
World War II	United States Army	29_49_X_8
Korean War and VietNam War	United States Air Force	L_9_X_3
World War II	United States Air Force	17_48_X_8
World War II	United States Army	MAUS_102_4_H
World War II	United States Army	15_10_X_7
World War II	United States Navy	T_39 & 40_X_13
World War I	United States Marine Corps	P_35_X_10
World War II	United States Army	4_39_X_16
	•	

World War II	United States Army	MAUS_104_6_I
World War II	United States Army	22_43_S_4
World War II	United States Army	P_44_X_5
Korean War and VietNam War	US Army and Air Force	S_28_X_9
World War II	United States Coast Guard	S_7_X_1
Korean War	United States Navy	 М_72_X_74
VietNam War	United States Army	3_16_S_6
World War II	United States Navy	S_9_X_5
World War II	United States Army	S_3_X_2
World War II	United States Navy	3_27_X_5
Peace Time	United States Navy	V_34_X_4
World War II	United States Coast Guard	29_42_NW_5
World War II and Korean War	United States Army	M_78_X_83
World War II	United States Army	L_9_X_7
World War II	United States Army	M_80_X_77
Korean War	•	
	United States Army	M_72_X_76
VietNam War	United States Army	MAUS_104_6_J
World War II	United States Army	19_1_W_8
World War II	United States Air Force	P_22_X_11
World War II	United States Marine Corps	22_65_S_4
Peace Time	United States Army	M_2_N_6
Korean War	United States Navy	S_9_X_7
World War II	United States Navy	29_66_X_8
Peace Time	United States Army	P_27_X_11
World War II	United States Army	L_12_X_7
World War II	United States Army	33_50_X_1
Korean War	United States Air Force	32_15_X_6
World War II	United States Army	P_21_X_1
Korean War	United States Army	6_4_X_8
World War II	United States Army	7_5_X_3
World War II	United States Army	3_10_X_4
VietNam War	United States Air Force	22_48_X_3A
World War II	United States Marine Corps	14_79_X_2
World War II	United States Army	15_10_X_5
Korean War	United States Air Force	M_78_X_108
World War II	United States Army	32_27_X_2
World War II	United States Navy	29_40_S_5
World War II	United States Army	D_62_X_14
World War II	United States Army	22_45_X_1
Korean War	United States Coast Guard	3_10_X_6
World War II	United States Air Force	 1_29_E_10
World War II	United States Army	V_28_X_7
Korean War	United States Marine Corps	M_76_X_12
VietNam War	United States Air Force	MAUS_102_3_L
Peace Time	United States Army	4_22_X_8
World War II	United States Army	6_65_N_2
VietNam and Desert Storm	United States Navy	P_47_X_6
VICTIVATITI ATTA DESCRI STOTTI	omica states Navy	· _¬· _^_0

VietNam War	United States Marine Corps	M_78_X_81
World War II	United States Army	23_27_S_5
Peace Time	United States Army	S_53_X_13
Peace Time	United States Army	T_35_X_11
World War II	<b>United States Marine Corps</b>	R_38_X_3
World War II	United States Navy	17_19_X_6
World War II	United States Army	M_64_X_71
World War II	United States Army	M_78_X_29
Korean War	United States Army	32_1_X_5
World War II	United States Army	L_59_X_12
Korean War	<b>United States Marine Corps</b>	L_29_N_8
Korean War	<b>United States Marine Corps</b>	D_4_X_8
World War II	United States Navy	G_85_X_5
World War II	United States Army	25_40_X_1
Korean War	United States Army	32_15_X_11
VietNam War	United States Army	M_78_X_109
Korean War	United States Air Force	19_44_X_5
	United States Navy	D_72_X_9
World War II	United States Navy	R_36_X_10
World War II	United States Army	25_31_NW_5
World War II	United States Army	S_5_X_13
Korean War	United States Army	3_15_S_3
	United States Marine Corps	H_6_X_6
World War II	United States Army	27_44_X_11
World War II	United States Marine Corps	26_17_X_12
	United States Air Force	16_16_S_7
World War II	United States Air Force	27_12_X_12
VietNam War	United States Army	MAUS_103_3_B
VietNam War	United States Army	14_13_X_4
World War II	United States Army	8_12_E_10
World War II	United States Army	33_47_X_15
VietNam War	United States Army	L_29_N_7
	United States Army	M_48_X_3A
Korean War	Royal Air Force	27_11_X_8
World War II and Korean War	United States Army	33_50_X_3
		M_78_X_111
World War II	United States Navy	M_72_X_75
Korean War	United States Army	15_20_X_5
World War II and Korean War	United States Air Force	28_41_X_4
Korean War	United States Army	5_32_X_21
World War II	Royal Air Force	N_70_X_4
Korean War	United States Navy	5_83A_X_2
	United States Army	M_41_W_12
VietNam War	United States Air Force	33_18_X_3
World War II	United States Army	17_106_S_3
VietNam War	United States Army	M_47_X_101
Korean War and VietNam War	United States Air Force	33_18_X_6

World War II	United States Army	15_36_X_6
	United States Air Force	27_32_X_8
World War II	United States Army	N_76.5_X_6
Korean War	United States Navy	C_7_X_6
Korean War	United States Army	22_38_X_7
World War II	United States Navy	P_32_X_3
World War II	United States Army	6_32_X_5
World War II	United States Army	M_47_X_103
World War II	United States Army	33_19_X_11
VietNam War	United States Army	V_25_X_14
World War II	United States Air Force	17_79_X_4
World War II and Korean War	United States Navy	19_16_W_5
Korean War	United States Army	D_46_X_1
VietNam War	United States Army	6_40_X_4
Korean War	United States Marine Corps	19_46_X_13
Korean War	United States Air Force	M_47_X_105
World War II	Royal Air Force	P_45_X_5
World War II	United States Army	33_19_X_9
World War II	United States Navy	3_4_X_9
	United States Army	34_26_S_3
	United States Air Force	23_10_X_4
World War II	United States Marine Corps	MAUS_201_3_B
World War II	United States Army	33_25_X_3
World War II	United States Army	29_65_E_3
World War II and Korean War	United States Air Force	28_33_X_6
Korean War	United States Marine Corps	32_13_X_11
World War II	United States Army	M_47_X_106
World War II	United States Navy	25_23_X_2
World War II and Korean War	United States Air Force	M_47_X_107
World War II	United States Air Force	H_33_S_5
Korean War and VietNam War	United States Air Force	MAUS_103_3_G
Korean War	United States Air Force	19_38_S_11
	United States Air Force	16_19_S_3
World War II	United States Navy	29_32_SW_11
VietNam War	United States Air Force	V_20_X_9
World War II	United States Navy	M_70_X_85
Korean War	United States Navy	22_73_S_1
World War II	United States Air Force	32_29_X_7
World War II	United States Army	28_2_N_3
VietNam War	United States Army	25_27_N_9
Korean War	United States Army	4_41_X_1
World War II	United States Army	S_52_X_1
VietNam War	United States Army	27_46_X_6
World War II	United States Air Force	18_50_X_14
Korean War	Royal Air Force	M_79_X_116
World War II	United States Navy	2_6_X_21
	United States Army	M_69_X_9

VietNam War	United States Marine Corps	22_50_S_6
World War II	United States Marine Corps  United States Air Force	10_65_X_6
Korean War		MAUS_104_2_F
World War II	United States Navy	
World War II	United States Navy	9_80_X_3
NA/ a ml al NA/ a m II	United States Army	17_28_S_6
World War II	United States Air Force	22_87_X_7
VietNam War	United States Marine Corps	19_36_X_11
World War II	United States Navy	M_72_X_72
World War II	United States Army	O_8_X_4
World War II	United States Navy	33_39_X_9
Peace Time	United States Navy	5_21_X_2
		3_17_X_7
World War II	United States Army	P_45_X_10
	United States Army	C_31_X_15
World War II	United States Navy	O_64_X_4
World War II	United States Navy	L_60_X_1
Korean War and VietNam War	United States Air Force	22_24_X_5
Korean War	United States Army	M_66_X_14
Korean War	United States Army	28_44_X_2
World War I	United States Navy	17_89_S_2
Korean War	United States Navy	MAUS_202_2_A
	United States Air Force	3_33_X_12
		S_15_X_5
Korean War	United States Army	S_31_X_7
VietNam and Desert Storm	United States Army	 M_41_W_6
World War II	United States Navy	S_13_W_6
	National Guard	18_3_X_4
World War II	United States Navy	MAUS_103_5_K
VietNam War	United States Coast Guard	3_7_X_11
World War II	United States Army	32_28_X_5
VietNam War	United States Air Force	M_80_X_78
World War II	United States Army	25_44_S_4
World War II	United States Army	M_80_X_120
VietNam War	United States Navy	4 38 X 10
Vietivaiii vvai	United States Coast Guard	
		MAUS_101_6_E
	United States Navy	S_32_X_1
AAZ AALAAZ AH	United States Navy	V_33_X_13
World War II	United States Air Force	V_31_X_7
World War II	United States Army	22_43_S_3
World War II	United States Navy	34_12_N_5
VietNam War	United States Navy	N_97_X_4
World War II	United States Marine Corps	3_10_X_3
World War II	United States Navy	L_51_X_5
Korean War	United States Army	5_53_X_3
VietNam War	United States Army	MAUS_104_6_J
World War II	United States Army	4_27_X_12
VietNam War	United States Army	22_47_X_12

World War II	United States Navy	MAUS_104_5_G
World War II	United States Army	M_78_X_110
World War II	United States Navy	D_49_X_8
World War II	United States Marine Corps	C_12_X_4
Korean War	United States Army	33_3_X_11
Korean War	United States Air Force	32_8_X_4
		33_6_X_3
Korean War	United States Marine Corps	O_92_X_5
	United States Army	L_76_X_8
World War II	United States Army	D 34 X 11
World War II	United States Army	MAUS_201_2_C
Korean War	United States Army	25_2_X_8
VietNam War	United States Navy	N_42_W_4
World War II	United States Navy	MAUS_104_3_A
vvolid vval ii	United States Army	E_75_X_10
World War II	United States Navy	22_64_X_12
World War II	Officed States Navy	12_70_W_7
World War II	United States Air Force	
VietNam and Desert Storm		22_73_S_2 19 4 W 3
	United States Marine Corps	
World War II	United States Army	22_33_X_9
World War II	United States Army	14_73_X_6
Korean War	United States Navy	3_4_X_2
World War II	United States Army	MAUS_202_2_F
World War II	United States Navy	6_63_N_12
	United States Army	16_16_S_7
VietNam War	United States Navy	P_39_X_1
Korean War	United States Air Force	3_7_X_9
World War II	United States Air Force	7_7_X_4
Korean War	United States Army	MAUS_101_6_B
Korean War	United States Army	32_23_X_5
	United States Army	32_14_X_6
World War II and Korean War	United States Army	7_11_X_4
Korean War	United States Navy	M_78_X_114
Korean War	United States Air Force	MAUS_102_1_A
Korean War	United States Army	6_14_E_5
World War I	United States Army	N_35_E_6
Korean War	United States Army	15_36_X_8
World War II	United States Navy	R_26_X_10
	National Guard	MAUS_102_3_I
World War II	United States Army	25_21_S_2
	United States Navy	MAUS_102_6_E
World War II and Korean War		9_80_X_3
	United States Navy	28_4_X_1
VietNam War	United States Army	29_27_X_7
	United States Army	18_25_X_12
	US Army and Air Force	28_44_X_6
	United States Army	34_18_X_4

	United States Air Force	25_9_X_6
VietNam War	United States Air Force	22_16_X_7
		32_8_X_1
World War II	United States Army	S_52_X_4
	United States Navy	MAUS_202_6_C
Korean War	United States Marine Corps	33_30_X_9
World War II		P_34_X_2
		S_50_X_9
VietNam War	United States Navy	11_1_X_9
	United States Air Force	O_75_X_6
	United States Army	P_48_X_4
World War II	United States Army	MAUS_103_3_H
	National Guard	M_75_X_2
VietNam War	United States Army	22_4_X_5
Korean War	United States Army	22_20_X_6
World War II and Korean War		M_80_X_121
World War II	United States Army	6_64_N_4
	United States Army	28_12_X_2
	United States Air Force	S_8_X_12
World War II	United States Air Force	L_9_X_6
	United States Army	U_6_X_5
	United States Air Force	28_6_X_5
	United States Navy	28_21_X_1
	United States Army	14_46_X_10
	United States Army	M_42_X_6
VietNam War	United States Army	M_49_X_140
VietNam War	United States Army	L_12_X_11
	United States Army	D_1_X_45
VietNam War	United States Army	29_17_N_3
		M_53_X_1
World War II	United States Army	S_66_X_3
	United States Navy	9_18_X_8
	United States Navy	G_26_N_3
	United States Army	32_31_X_8
	United States Army	27_32_X_1
World War II	United States Navy	MAUS_104_6_K
VietNam War	United States Army	28_1_X_10
	National Guard	22_79_SW_5
World War II	United States Navy	P_42_X_11
	United States Army	11_41_S_11
	United States Navy	23_36_W_12
World War II		S_24_X_4
	United States Navy	V_14_X_6
VietNam War	United States Navy	V_16_X_10
	United States Air Force	34_15_X_10
	United States Army	27_32_X_9
	United States Navy	M_80_X_122

	United States Army	D_71_X_4
VietNam War	United States Army	33_37_X_10
World War II	·	V_33_X_16
VietNam War	United States Army	S_50_X_14
World War II	United States Navy	 17_52_X_4
VietNam War	United States Army	P_40_X_2
	•	33_47_X_7
	United States Army	8_9_E_8
	United States Army	17_104_X_9
	United States Navy	22_84_X_7
	United States Army	MAUS_101_5_C
	United States Navy	V_30_X_9
World War II	<b>United States Marine Corps</b>	K_86_X_1
VietNam War	United States Navy	33_12_S_4
World War II	United States Navy	22_60_X_7
	United States Navy	15_26_S_6
	United States Army	MAUS_104_1_L
	United States Air Force	M_78_X_80
VietNam War	United States Marine Corps	M_48_X_58
	United States Air Force	D_12_X_2
Peace Time	United States Army	33_5_X_5
	United States Army	D_55_S_6
	United States Navy	5_65_W_13
	United States Army	6_47_X_9
World War II		MAUS_101_3_L
World War II	United States Army	29_60_X_8
NA/a mlal NA/a m II	United States Navy	MAUS_101_6_A
World War II Korean War	United States Coast Guard	28_22_X_5
World War II	United States Navy United States Army	S_32_X_8 7_26_X_9
vvoria vvar ii	United States Army	P_68_X_8
	United States Air Force	33_46_X_7
World War II	United States Navy	18_20_S_5
Weila Wai ii	United States Navy	32_31_X_2
	United States Marine Corps	M_78_X_82
Korean War	United States Army	K_20_X_11
VietNam War	United States Army	L_74_X_12
	United States Army	 16_34_X_10
	National Guard	O_79_X_10
Korean War	United States Army	 23_12_S_6
Korean War	•	E_30_X_9
World War II		29_10_N_6
	United States Army	 K_39_X_1B
World War II	<b>United States Coast Guard</b>	11_54_X_5
	United States Army	17_53_X_8
World War II and Korean War	United States Army	33_18_X_9
	United States Air Force	28_41_X_1

	United States Marine Corps	P_37_X_8
	United States Army	22_17_X_3
	United States Navy	K_80_X_7
World War II and Korean War	United States Navy	P_24_X_9
	United States Marine Corps	6_32_X_6
	United States Army	K_45_N_3
World War II	United States Army	V_7_X_5
World War II	United States Air Force	25_32_N_4
Korean War	United States Marine Corps	K_9_X_3
	United States Army	22_4_X_4
		7_23_X_5
		19_3_E_6
	United States Navy	33_9_X_4
World War II	United States Army	27_21_X_7
Korean War	United States Navy	S_51_X_8
	United States Army	4_2_X_10
Peace Time	United States Army	2_16_X_8
	United States Air Force	D_1_X_19
	United States Army	4_13_X_5
	United States Navy	3_5_X_11
	United States Air Force	P_59_X_9
World War II	US Army and Air Force	17_11_N_3
Korean War	United States Army	4_39_X_9
	United States Marine Corps	MAUS_101_1_A
	United States Air Force	12_69_X_5
World War II	United States Navy	H_6_X_5
	United States Army	25_22_X_11
World War II	US Army and Air Force	S_31_X_9
	United States Army	24_21_X_5
World War II and Korean War	United States Army	M_79_X_117
	United States Navy	19_40_NW_3
	United States Army	33_51_X_11
		18_26_X_6
VietNam and Desert Storm	United States Navy	28_11_E_6
World War II	US Army and Air Force	22_59_X_10
Korean War	United States Air Force	D_12_X_1
	United States Navy	S_33_X_7
		S_51_X_7
	United States Army	4_20_X_10
World War II	United States Navy	D_18_X_9
	United States Navy	M_81_X_171
World War II	United States Navy	S_26_X_10
World War II	United States Army	23_48_S_4
	United States Army	28_6_X_12
	National Guard	MAUS_202_3_H
	United States Army	32_8_X_9
	United States Army	25_30_N_6

World War II	US Army and Air Force	MAUS_202_5_A
World War II	United States Army	7_28_X_3
	United States Army	S_20_X_7
Korean War	United States Army	33 47 X 11
World War II	US Army and Air Force	27_32_X_7
World War II		
10.11	United States Marine Corps	M_81_X_173
VietNam War	United States Army	31_28_X_6
VietNam War	United States Air Force	O_6_E_10
	United States Coast Guard	S_4_X_7
	United States Army	33_41_X_4
		L_67_S_4
	United States Navy	M_49_X_135
Korean War	United States Army	33_53_X_8
	United States Air Force	21 39 X 6
VietNam War	officed States 7 th Force	S_32_X_11
VICTIVATIT VVAI	National Guard	25_25_N_7
	United States Army	M_57_X_143
	United States Marine Corps	29_11_X_3
	United States Marine Corps	16_44_X_9
	United States Navy	M_81_X_184
	United States Army	31_18_X_3
	United States Marine Corps	S_33_X_1
	United States Air Force	S_58_X_12
Korean War and VietNam War	United States Air Force	 3_3_X_7
	United States Navy	S_5_X_8
	United States Army	MAUS_102_6_L
	United States Army	19_47_X_8
	•	
	United States Army	M_81_X_185
	United States Air Force	23_50_X_5
World War II and Korean War	United States Army	6_62_X_6
	United States Navy	25_18_N_6
World War II	United States Army	M_81_X_174
	United States Army	22_66_X_6
	United States Army	17_87_X_8
	United States Army	21_21_X_3
VietNam War	United States Marine Corps	16_3_X_5
	United States Army	 L_65_S_7
World War II	United States Army	2_17_X_5
vvoria vvai ii	United States Navy	U_17_X_6
World War II	United States Navy United States Coast Guard	
		9_9_E_5
Korean War	United States Air Force	M_81_X_181
	United States Army	12_1_X_8
World War II	United States Marine Corps	14_26_X_9
	United States Army	4_16_X_4
VietNam War		31_28_X_3
World War II	United States Navy	10_62_E_5
World War II	United States Army	11_54_X_3
	,	

		22_85_X_7
VietNam War	United States Army	S_20_X_5
	United States Army	M_57_X_146
	·	L_9_X_6
	United States Marine Corps	 9_56_X_6
	United States Army	S_19_X_5
	United States Navy	M_81_X_180
	United States Army	U_2_X_21
Korean War	United States Navy	15_6_X_8
	National Guard	17_33_X_3
	US Army and Air Force	V_22_X_7
	United States Army	S_28_X_11
	United States Army	E_2-4-5_X_16
VietNam War	United States Air Force	32_34_X_12
	United States Army	U_2_X_11
	United States Army	M_81_X_183
	United States Navy	P_38_X_10
World War II	US Army and Air Force	S_14_W_3
	United States Navy	M_65_X_148
Korean War	United States Army	3_23_X_1
	United States Marine Corps	12_69_X_3
	United States Air Force	H_39_X_10
	United States Navy	32_31_X_1
	United States Air Force	MAUS_202_8_G
	United States Army	M_47_X_104
Korean War	United States Navy	15_20_X_10
	United States Army	27_32_X_3
		G_87_X_12
VietNam War	United States Army	M_49_X_158
	United States Marine Corps	28_3_X_2
	National Guard	3_17_X_4
	United States Navy	M_67_X_7
World War II and Korean War	United States Army	M_70_X_87
Civil War	United States Army	M_72_X_14
Civil War	United States Army	E_24_X_3
Civil War	United States Army	E_39_X_5
Civil War	United States Army	M_47_X_50
Civil War	United States Army	M_79_X_28
Civil War	United States Army	M_62_X_40
World War I	United States Air Force	6_51_S_4
	United States Navy	22_52_X_11
	United States Air Force	14_44_S_3
Civil War	United States Army	M_79_X_25
Civil War	United States Army	M_79_X_22
Civil War	United States Army	G_63_X_1
Civil War	United States Army	N_87_E_1
Civil War	United States Army	D_1_X_11

Civil War	United States Army	E_60_X_9
Civil War	United States Army	M_70_X_33
Civil War	United States Army	M_70_X_36
Civil War	United States Army	M_80_X_18

# **Department of Public Works – Engineering Division**

# **MEMO**

**TO:** Utilities Committee

**FROM:** Paula Vandehey, Director of Public Works

Pete Neuberger, Staff Engineer Sue Olson, Staff Engineer

**DATE:** July 20, 2021

**RE:** Amend 2021A Stormwater Management Plan Review contract with Brown and Caldwell by an

increase of \$20,000 for a total contact amount not to exceed \$57,500.

The Department of Public Works is requesting an amendment to the contract with Brown and Caldwell for 2021 Stormwater Management Plan Reviews by an increase of \$20,000 for a total contact amount not to exceed \$57,500. After this contract amendment, \$373,242 will remain in the 2021 stormwater consulting budget.

Due to the number of stormwater management plans submitted in the first half of 2021, the number of plans expected to be submitted yet this summer and the coordination needed for larger projects, the original contact amount of \$37,500 is anticipated to be expended within the next month.

Work under this contract is charged on an hourly basis and is therefore only used as needed. In order to keep projects moving forward, staff is requesting this amendment now, before the current contract is completely spent.

# **Department of Public Works – Engineering Division**

# **MEMO**

**TO:** Utilities Committee

**FROM:** Paula Vandehey, Director of Public Works

Pete Neuberger, Staff Engineer Sue Olson, Staff Engineer

**DATE:** July 20, 2021

RE: Amend 2021B Stormwater Management Plan Review contract with raSmith by an increase of

\$20,000 for a total contact amount not to exceed \$57,500.

The Department of Public Works is requesting an amendment to the contract with raSmith for 2021 Stormwater Management Plan Reviews by an increase of \$20,000 for a total contact amount not to exceed \$57,500. After this contract amendment, \$353,242 will remain in the 2021 stormwater consulting budget.

Due to the number of stormwater management plans submitted in the first half of 2021, the number of plans expected to be submitted yet this summer and the coordination needed for larger projects, the original contact amount of \$37,500 is anticipated to be expended within the next month.

Work under this contract is charged on an hourly basis and is therefore only used as needed. In order to keep projects moving forward, staff is requesting this amendment now, before the current contract is completely spent.



TO: Human Resource & Information Technology Committee

**FROM:** Tony Saucerman, Interim IT Director

**DATE:** July 28, 2021

**RE:** Request approval of Over-Hire for Help Desk Analyst

There are two Help Desk Analyst positions in the Information Technology Department who provide front-line technical support to all City departments. At the April 14, 2021 meeting of the Human Resources and Information Technology Committee meeting, the committee approved a 60-day over-hire for one Help Desk Analyst position to allow a retiring long-term staff member to provide training to her replacement. Subsequently, a new Help Desk Analyst was hired June 21, 2021 and training has been ongoing ever since and is going very well.

Unfortunately, on July 19<sup>th</sup>, we were informed that the second Help Desk Analyst, who has been with the City for approximately six years, had found another position outside the City and was resigning. His last day will be July 30, 2021.

Knowing that with this departure, the department would have only one Help Desk Analyst with barely over a month's experience, we reached out to the retiring Help Desk Analyst to see if she would consider delaying her retirement (originally scheduled for August 2, 2021) to provide training to the eventual replacement of the second Help Desk Analyst position. This would allow the department to fully staff the Help Desk during this transition as well as provide an opportunity for the two new staff members to receive valuable training from the highly knowledgeable incumbent.

I am happy to report that she has graciously agreed to do so. I cannot say enough about this generous and caring gesture and am exceptionally grateful for her willingness to stay through this transition process. She has a wealth of institutional knowledge that can not be replaced and allowing her to pass some of this knowledge along to the new staff will benefit both their professional development as well as the City as a whole.

Therefore, we are requesting another over-hire for a 60-day period to begin upon the filling of the vacant Help Desk Analyst position. The hiring process is currently underway and we hope to have someone on board by the middle of August. Under no circumstances will the over-hire extend beyond December 1, 2021 without prior approval from this committee.

The additional budget cost of the over-hire is expected to be approximately \$20,000 and can be absorbed within the current 2021 Information Technology Department budget.

Thank you for your consideration of this request. to discuss further, feel free to contact me.	If you should have any questions or would like



# **REPORT TO CITY PLAN COMMISSION**

Plan Commission Informal Hearing Meeting Date: June 23, 2021

**Common Council Public Hearing Meeting Date:** July 21, 2021 (Public

Hearing on Rezoning)

Item: Rezoning #8-21 – Coolidge Court (Property Tax Id #31-9-1117-00)

Case Manager: Don Harp

#### **GENERAL INFORMATION**

Owner: Calumet Village Partners, Chris Winter, Agent.

**Applicant:** Andrew Graf.

**Address:** Coolidge Court.

**Parcel Number:** 31-9-1117-00.

**Petitioner's Request:** The applicant proposes to rezone the subject property from PD/C-2 Planned Development General Commercial District #34-84 to the R-3 Multi-Family District. The existing planned development district standards (PD/C-2 Planned Development General Commercial District #34-84) do not allow for a building footprint with attached garages, patios, balconies and associated outdoor parking of vehicles in a driveway leading to attached garages. The request is being made by the applicant and owner because the applicant has interest in purchasing the lot and constructing a multi-family apartment building with these features utilizing the current R-3 Multi-family District standards of the Appleton Municipal Code.

# **BACKGROUND**

In 1985, the Calumet Street Planned Development District #34-84 (now known as PD/C-2 Planned Development General Commercial District #34-84) was approved to allow for the construction of a Shopping Center Complex with a mix of retail, professional services, personal services, restaurant uses and an 8-unit multi-family apartment building to be located on Property Tax Id#'s 31-9-1114-00, 31-9-1114-01, 31-9-1116-00, 31-9-1117-00 and 31-9-1118-00.

• The 8-unit multi-family apartment building was authorized to be constructed on the parcel of land included in this rezoning request (Property Tax Id #31-9-1117-00). The 8-unit multi-family apartment building was never constructed and the parcel of land is currently listed for sale. The zoning requirements for the subject site (The Calumet Street P.D.D. #34-84) are attached. Subject site depicted by green highlight.

On May 18, 1994, Ordinance 61-94 was adopted, which repealed and recreated the Zoning Ordinance. This Zoning Ordinance introduced the Planned Development (PD) Overlay District. As a result, the subject property's zoning classification changed to PD/C-2 Planned Development General Commercial District #34-84.

On June 2, 2004, Ordinance 74-04 was adopted, which repealed and recreated the Zoning Ordinance that is currently in place. This Zoning Ordinance included a section on transition rules. Section 23-35(c) states, "Planned development districts in force at the time of adoption of this ordinance shall continue to be controlled under the standards of the existing planned development district until rezoned by Common Council. However, processes for approving or amending adopted final development plans, plats, certified survey maps, or site plans, shall follow the procedures of this ordinance."

#### **STAFF ANALYSIS**

**Existing Site Conditions:** The subject site is approximately 34,243 square feet in size and is located at the east end of Coolidge Court on the southside of the street. No structures exist on the site.

# **Surrounding Zoning Classification and Land Uses:**

North: PD/C-2 Planned Development General Commercial District #34-84. The adjacent land uses to the north are currently a mix of commercial uses.

South: R-3 Multi-Family District. The adjacent land uses to the south are currently multi-family residential.

East: PD/C-2 Planned Development General Commercial District #34-84. The adjacent land uses to the east are currently a mix of commercial uses.

West: R-1B Single-Family District. The adjacent land uses to the west are currently single-family residential.

**Proposed Zoning Classification:** The purpose of the R-3 Multi-Family District is to provide for and maintain residential areas characterized by multiple family dwellings, while maintaining the basic qualities of a dense residential neighborhood, which may include other housing types and institutional and limited non-residential uses. The development standards for multi-family dwellings in R-3 District are listed below:

- 1. *Minimum lot area, multi-family dwellings:* One thousand five-hundred (1,500) square feet per dwelling unit.
- 2. *Minimum lot width*: Eighty (80) feet.

- 3. *Minimum front lot line setback:* Twenty (20) feet (twenty-five (25) feet minimum on arterial street).
- 4. *Minimum rear lot line setback:* Thirty-five (35) feet.
- 5. *Minimum side lot line setback:* Twenty (20) feet.
- 6. Minimum distance between multi-family buildings: Twelve (12) feet.
- 7. *Maximum lot coverage*: Seventy percent (70%).
- 8. *Maximum height:* Forty-five (45) feet.

**Appleton Comprehensive Plan 2010-2030:** The City of Appleton 2010-2030 Comprehensive Plan Future Land Use Map identifies the subject area as future Multi-family residential designation. The proposed R-3 Multi-family District rezoning is consistent with the Future Land Use Map. Listed below are related excerpts from the City's *Comprehensive Plan 2010-2030*.

#### *Goal 1 – Community Growth*

Appleton will continue to provide opportunities for residential, commercial, and industrial growth, including appropriate redevelopment sites within the downtown and existing neighborhoods and greenfield development sites at the City's edge.

#### *Goal 3 – Housing Quality, Variety, and Affordability*

Appleton will provide a variety of rental and ownership housing choices in a range of prices affordable to community residents, and ensure that existing housing is adequately maintained in terms of physical quality and market viability.

#### *OBJECTIVE 5.3 Housing and Neighborhoods:*

Provide a range of housing options that meet the needs and appeal to all segments of the community and allows residents to age in place.

Policy 5.3.3 Plan for a supply of developable land suitable for residential development.

#### OBJECTIVE 7.1 Utilities and Community Facilities:

Provide a pattern of development that minimizes impacts to municipal services and utilities.

# OBJECTIVE 10.1 Land Use:

Provide an adequate supply of suitable land meeting the demand for development of various land uses.

**Standards for Zoning Map Amendments:** Per Section 23-65(d)(3) of the Municipal Code, all recommendations for Official Zoning Map amendments shall be consistent with the adopted plans, goals, and policies of the City and with the intent of the Zoning Ordinance. It would appear the criteria established by Section 23-65(d)(3) Zoning Amendments has been satisfied.

- a. Prior to making a recommendation on a proposed rezoning, the Plan Commission shall make a finding to determine if the following conditions exist. No rezoning of land shall be approved prior to finding at least one of the following:
  - 1. The request for a zone change is in conformance with the Comprehensive Plan for the City of Appleton. The rezoning request is in conformance with the Comprehensive Plan 2010-2030, as the Future Land Use Map identifies this area for future multi-family residential uses.
  - 2. A study submitted by the applicant that indicates that there has been an increase in the demand for land in the requested zoning district, and as a result, the supply of land within the City mapped as such on the Official Zoning Map, is inadequate to meet the demands for such development.
  - 3. Proposed amendments cannot be accommodated by sites already zoned in the City due to lack of transportation, utilities or other development constraints, or the market to be served by the proposed use cannot be effectively served by the location of the existing zoning district(s).
  - 4. There is an error in the code text or zoning map as enacted.
- b. In addition to the findings required to be made by subsection (a), findings shall be made by the Plan Commission on each of the following matters based on the evidence presented:
  - 1. The adequacy of public facilities such as transportation, utilities and other required public services to serve the proposed site. *This area of the City is served by existing infrastructure, and the transportation network should adequate to serve the subject site.*
  - 2. The effect of the proposed rezoning on surrounding uses. A mix of Single-family, Multi-family and Commercial uses are already present in this area of City. The current development standards for the R-3 District, including minimum setbacks, would create some separation from the adjacent uses. Therefore, the proposed rezoning request is unlikely to create adverse impacts in the surrounding neighborhood.

**Technical Review Group (TRG) Report:** This item appeared on the June 1, 2021 TRG Agenda. No negative comments were received from participating departments.

#### RECOMMENDATION

Staff recommends, based upon the standards for zoning map amendments as required by Section 23-65(d)(3) of the Zoning Ordinance, that Rezoning Application #8-21 to rezone the subject site located at Coolidge Court (Property Tax Id #31-9-1117-00) from PD/C-2 Planned Development General Commercial District #34-84 to R-3 Multi-Family District, including the adjacent right-of-way and as shown on the attached map, **BE APPROVED**.

# The Calumet Street P.D.D. #34-84 Tax Parcel Number 31-9-1117-00 Coolidge Court PD Summary Sheet

#### A. Planned Development History:

- 1. The Calumet Street P.D.D. #34-84.
- 2. Effective Date of P.D.D. #34-84: March 24, 1985.
- 3. No Implementation Plan Doc. Recorded, for Zoning District changed from P.D.D. #34-84 to PD/C-2 with adoption of the 1994 Zoning Ordinance and Map, Ordinance #61-94.
- B. Summary of this Analysis: Pertains to Tax Parcel Number 31-9-1117-00 located on Coolidge Court.
- C. Special PD Regulations Granted Per P.D.D. #34-84 for Tax Parcel Number 31-9-1117-00.
- 1. Permitted Use (Only): 8 Unit Multi-family Apartment Building.
- 2. Accessory Uses (Only): Driveway, Off-street parking lot accommodating 16 parking spaces and Trash enclosure.
- 3. Principal Building Setbacks.
  - a. Minimum Front Lot Line Building Setback (Coolidge Court): 20 feet.
  - b. Minimum Side Lot Line Building Setback (West Lot Line): 60 feet.
  - c. Minimum Side Lot Line Building Setback (East Lot Line): 10 feet.
  - d. Minimum Rear Lot Line Building Setback (South Lot Line): 20 feet, the off-street parking lot shall be located on the south side of the 8 Unit Multi-family Apartment Building as illustrated on the attached Site Plan dated 11/84.

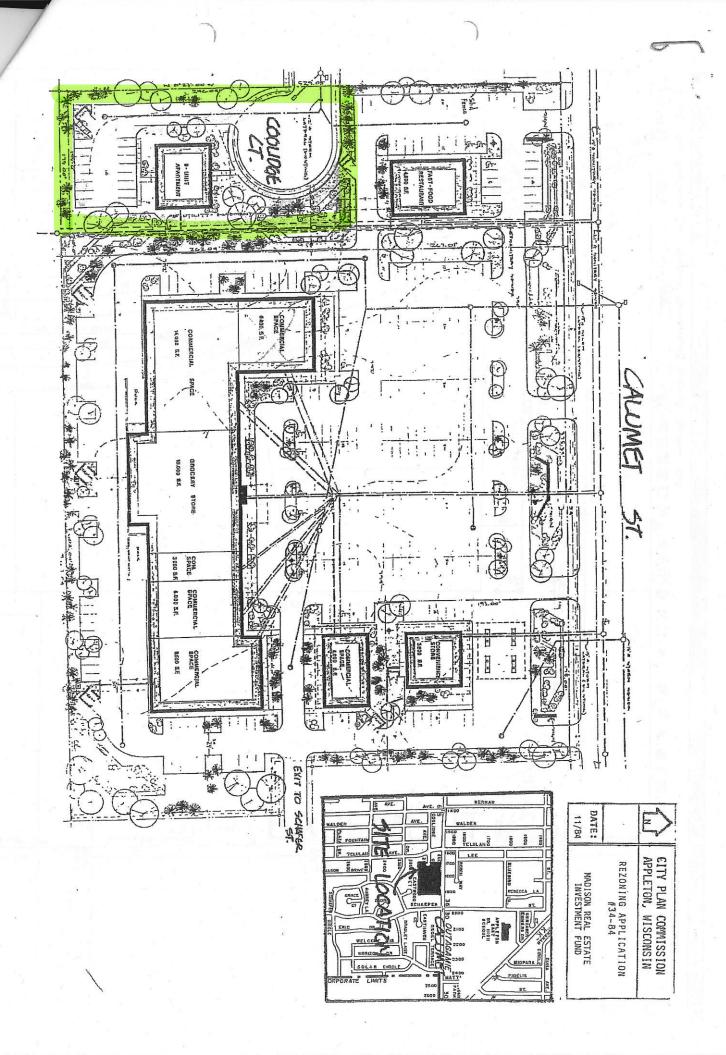
#### 4. Off-Parking Lot and Driveway Pavement Setbacks.

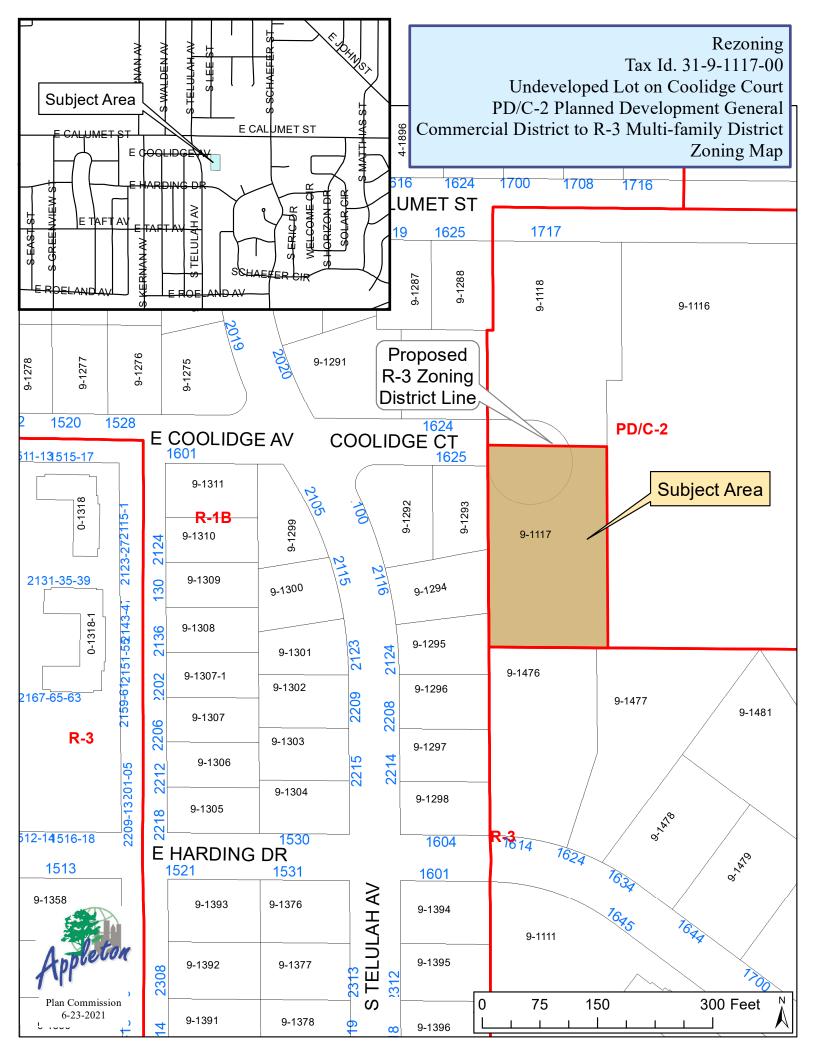
- a. Front Yard: Off-Street Parking Lot, Not Allowed.
- b. Minimum Side Lot Line Pavement Setback (West Lot Line): 15 feet.
- c. Minimum Side Lot Line Pavement Setback (East Lot Line): 10 feet.
- d. Minimum Rear Lot Line Pavement Setback (South Lot Line): 15 feet.

### 5. Trash Enclosure Setbacks.

- a. Front Yard: Not Allowed.
- b. Minimum Side Lot Line Setback (West Lot Line): 15 feet.
- c. Minimum Side Lot Line Pavement Setback (East Lot Line): 10 feet.
- d. Minimum Rear Lot Line Pavement Setback (South Lot Line): 15 feet.

- 6. Principal Building Height. Maximum: 3 stories, 45 feet.
- 7. *Trash Enclosure Height.* Maximum 6 feet.
- 8. *Maximum Lot Coverage*: Not applicable to P.D.D. #34-84.
- 9. *Site Design, Building and Parking Layout:* Shall be consistent with the approved Site Plan for the Calumet Street P.D.D #34-84, Dated 11/84. (see attached)
- **D.** Other Standards: Refer to the current applicable Municipal Code regulations that are in effect.
- **E.** *Public Utilities:* Attached is a diagram showing the location of the public utilities. Please contact Ross Buetow, City Engineer at 832-6485 for any questions regarding connections to public utilities.
- **F.** *Site plan review and approval*: Site plan review and approval is required pursuant to Section 23-570 of the current Municipal Code prior to the issuance of any permits.







AN ORDINANCE AMENDING CHAPTER 23 OF THE MUNICIPAL CODE OF THE CITY OF APPLETON AND THE OFFICIAL ZONING MAP WHICH IS A PART THEREOF, BY MAKING THE FOLLOWING CHANGES IN THE DISTRICT AS NOW PROVIDED.

(City Plan Commission 7/21/2021)

The Common Council of the City of Appleton does ordain as follows:

Section 1: That Zoning Ordinance, Chapter 23 of the Municipal Code of the City of Appleton and the Official Zoning Map, which is a part thereof, is amended by making the following changes:

To rezone lands generally located on Coolidge Court (Tax Id #31-9-1117-00) including the adjacent one-half (1/2) right-of-way from PD/C-2 Planned Development General Commercial District #34-84 to R-3 Multi-Family District. (Rezoning #8-21 – Owner: Calumet Village Partnership, Chris Winter, agent on behalf of applicant, Andrew Graf)

# **LEGAL DESCRIPTION:**

PURDY FARM PLAT LOT 23 LESS THAT PRT DESC AS BEG SE COR SD LOT 23 W 172.04FT N262.03FT E172.04FT S262.03FT TO POB , INCLUDING TO THE ADJACENT ROAD RIGHT OF WAY AS SHOWN ON THE REZONING MAP, CITY OF APPLETON, CALUMET COUNTY, WISCONSIN

# **COMMON DESCRIPTION:**

At the east end of Coolidge Court on the south side of the street (Tax Id #31-9-1117-00), including the adjacent one-half (1/2) right-of-way

Section 2: This Ordinance shall be in full force and effect from and after its passage and publication, and upon its passage and publication the Director of Community and Economic Development is authorized and directed to make the necessary changes to the Official Zoning Map in accordance with this Ordinance.

AN ORDINANCE AMENDING SECTION 19-5 OF CHAPTER 19 OF THE MUNICIPAL CODE OF THE CITY OF APPLETON, RELATING TO THE ERECTION OF OFFICIAL TRAFFIC SIGNS AND SIGNALS.

(Municipal Services Committee 7/21/2021)

The Common Council of the City of Appleton does ordain as follows:

<u>Section 1</u>: That Section 19-5 of Chapter 19 of the Municipal Code of the City of Appleton, relating to the erection of official traffic signs and signals, is hereby created as follows:

# **INSTALL STOP SIGNS ON:**

Yosemite Lane at Rubyred Drive

<u>Section 2</u>: This Ordinance shall be in full force and effect from and after its passage and publication, and upon its passage and publication, the Traffic Engineer is authorized and directed to erect and maintain the appropriate standard traffic signs, signals and markings, giving notice of the provisions of this Ordinance.

#### 43-21

AN ORDINANCE AMENDING SECTION 19-5 OF CHAPTER 19 OF THE MUNICIPAL CODE OF THE CITY OF APPLETON, RELATING TO THE ERECTION OF OFFICIAL TRAFFIC SIGNS AND SIGNALS.

(Municipal Services Committee 7/21/2021)

The Common Council of the City of Appleton does ordain as follows:

**Section 1**: That Section 19-5 of Chapter 19 of the Municipal Code of the City of Appleton, relating to the erection of official traffic signs and signals, is hereby created as follows:

# **INSTALL STOP SIGNS ON:**

# Acadia Drive at Rubyred Drive

Section 2: This Ordinance shall be in full force and effect from and after its passage and publication, and upon its passage and publication, the Traffic Engineer is authorized and directed to erect and maintain the appropriate standard traffic signs, signals and markings, giving notice of the provisions of this Ordinance.

# <u>44-21</u>

AN ORDINANCE AMENDING SECTION 19-5 OF CHAPTER 19 OF THE MUNICIPAL CODE OF THE CITY OF APPLETON, RELATING TO THE ERECTION OF OFFICIAL TRAFFIC SIGNS AND SIGNALS.

(Municipal Services Committee 7/21/2021)

The Common Council of the City of Appleton does ordain as follows:

<u>Section 1</u>: That Section 19-5 of Chapter 19 of the Municipal Code of the City of Appleton, relating to the erection of official traffic signs and signals, is hereby created as follows:

#### **INSTALL STOP SIGNS ON:**

Sequoia Drive at Rubyred Drive

Section 2: This Ordinance shall be in full force and effect from and after its passage and publication, and upon its passage and publication, the Traffic Engineer is authorized and directed to erect and maintain the appropriate standard traffic signs, signals and markings, giving notice of the provisions of this Ordinance.

#### <u>45-21</u>

AN ORDINANCE AMENDING SECTION 19-5 OF CHAPTER 19 OF THE MUNICIPAL CODE OF THE CITY OF APPLETON, RELATING TO THE ERECTION OF OFFICIAL TRAFFIC SIGNS AND SIGNALS.

(Municipal Services Committee 7/21/2021)

The Common Council of the City of Appleton does ordain as follows:

<u>Section 1</u>: That Section 19-5 of Chapter 19 of the Municipal Code of the City of Appleton, relating to the erection of official traffic signs and signals, is hereby created as follows:

# **REMOVE TRAFFIC SIGNAL AT:**

Intersection of Lawrence Street and Walnut Street

<u>Section 2</u>: This Ordinance shall be in full force and effect from and after its passage and publication, and upon its passage and publication, the Traffic Engineer is authorized and directed to erect and maintain the appropriate standard traffic signs, signals and markings, giving notice of the provisions of this Ordinance.

#### 46-21

AN ORDINANCE AMENDING SECTION 19-5 OF CHAPTER 19 OF THE MUNICIPAL CODE OF THE CITY OF APPLETON, RELATING TO THE ERECTION OF OFFICIAL TRAFFIC SIGNS AND SIGNALS.

(Municipal Services Committee 7/21/2021)

The Common Council of the City of Appleton does ordain as follows:

<u>Section 1</u>: That Section 19-5 of Chapter 19 of the Municipal Code of the City of Appleton, relating to the erection of official traffic signs and signals, is hereby created as follows:

# **INSTALL ALL-WAY STOP CONTROL AT:**

Intersection of Lawrence Street and Walnut Street

<u>Section 2</u>: This Ordinance shall be in full force and effect from and after its passage and publication, and upon its passage and publication, the Traffic Engineer is authorized and directed to

erect and maintain the appropriate standard traffic signs, signals and markings, giving notice of the provisions of this Ordinance.

#### <u>47-21</u>

AN ORDINANCE AMENDING SECTION 19-86 OF CHAPTER 19 OF THE MUNICIPAL CODE OF THE CITY OF APPLETON, RELATING TO PARKING RESTRICTIONS.

(Municipal Services Committee 7/21/2021)

The Common Council of the City of Appleton does ordain as follows:

<u>Section 1</u>: That Section 19-86 of Chapter 19 of the Municipal Code of the City of Appleton, relating to parking restrictions, is hereby created as follows. This ordinance supersedes and repeals any conflicting ordinance regarding parking in the designated area.

Two-hour parking limit be established on the west side of Kalata Place from a point 135 feet north of Franklin Street to a point 277 feet north of Franklin Street.

Section 2: This ordinance shall be in full force and effect from and after its passage and publication, and upon its passage and publication, the Traffic Engineer is authorized and directed to make the necessary changes in the Parking District Map in accordance with this Ordinance.

#### 48-21

AN ORDINANCE AMENDING SECTION 19-86 OF CHAPTER 19 OF THE MUNICIPAL CODE OF THE CITY OF APPLETON, RELATING TO PARKING RESTRICTIONS.

(Municipal Services Committee 7/21/2021)

The Common Council of the City of Appleton does ordain as follows:

**Section 1**: That Section 19-86 of Chapter 19 of the Municipal Code of the City of Appleton, relating to parking restrictions, is hereby created as follows. This ordinance supersedes and repeals any conflicting ordinance regarding parking in the designated area.

Stopping, standing and parking be prohibited, from 7:30 a.m. to 4:30 p.m. on School Days, on the south side of Lindbergh Street from a point 25 feet west of Jarchow Street to a point 25 feet east of Jarchow Street.

<u>Section 2</u>: This ordinance shall be in full force and effect from and after its passage and publication, and upon its passage and publication, the Traffic Engineer is authorized and directed to make the necessary changes in the Parking District Map in accordance with this Ordinance.

#### 49-21

AN ORDINANCE AMENDING SECTION 19-86 OF CHAPTER 19 OF THE MUNICIPAL CODE OF THE CITY OF APPLETON, RELATING TO PARKING RESTRICTIONS.

(Municipal Services Committee 7/21/2021)

The Common Council of the City of Appleton does ordain as follows:

<u>Section 1</u>: That Section 19-86 of Chapter 19 of the Municipal Code of the City of Appleton, relating to parking restrictions, is hereby created as follows. This ordinance supersedes and repeals any conflicting ordinance regarding parking in the designated area.

Passenger loading zone, from 7:30 a.m. to 4:30 p.m. on School Days, on the south side of Lindbergh Street from a point 25 feet east of Byrd Street to a point 25 feet west of Drew Street.

Section 2: This ordinance shall be in full force and effect from and after its passage and publication, and upon its passage and publication, the Traffic Engineer is authorized and directed to make the necessary changes in the Parking District Map in accordance with this Ordinance.

# <u>50-21</u>

AN ORDINANCE AMENDING SECTION 19-86 OF CHAPTER 19 OF THE MUNICIPAL CODE OF THE CITY OF APPLETON, RELATING TO PARKING RESTRICTIONS.

(Municipal Services Committee 7/21/2021)

The Common Council of the City of Appleton does ordain as follows:

<u>Section 1</u>: That Section 19-86 of Chapter 19 of the Municipal Code of the City of Appleton, relating to parking restrictions, is hereby created as follows. This ordinance supersedes and repeals any conflicting ordinance regarding parking in the designated area.

Ten-minute parking, from 7:30 a.m. to 4:30 p.m. on School Days, on the east side of Jarchow Street from a point 15 feet north of Byrd Street to a point 25 feet south of Lindbergh Street.

<u>Section 2</u>: This ordinance shall be in full force and effect from and after its passage and publication, and upon its passage and publication, the Traffic Engineer is authorized and directed to make the necessary changes in the Parking District Map in accordance with this Ordinance.

# <u>51-21</u>

AN ORDINANCE AMENDING SECTION 19-86 OF CHAPTER 19 OF THE MUNICIPAL CODE OF THE CITY OF APPLETON, RELATING TO PARKING RESTRICTIONS.

(Municipal Services Committee 7/21/2021)

The Common Council of the City of Appleton does ordain as follows:

<u>Section 1</u>: That Section 19-86 of Chapter 19 of the Municipal Code of the City of Appleton, relating to parking restrictions, is hereby created as follows. This ordinance supersedes and repeals any conflicting ordinance regarding parking in the designated area.

Stopping, standing and parking be prohibited, except buses, from 7:30 a.m. to 4:30 p.m. on School Days, on the east side of Jarchow Street from a point 25 feet north of Marquette Street to a point 115 feet north of Marquette Street.

Section 2: This ordinance shall be in full force and effect from and after its passage and

publication, and upon its passage and publication, the Traffic Engineer is authorized and directed to make the necessary changes in the Parking District Map in accordance with this Ordinance.

#### 52-21

AN ORDINANCE AMENDING SECTION 19-86 OF CHAPTER 19 OF THE MUNICIPAL CODE OF THE CITY OF APPLETON, RELATING TO PARKING RESTRICTIONS.

(Municipal Services Committee 7/21/2021)

The Common Council of the City of Appleton does ordain as follows:

<u>Section 1</u>: That Section 19-86 of Chapter 19 of the Municipal Code of the City of Appleton, relating to parking restrictions, is hereby created as follows. This ordinance supersedes and repeals any conflicting ordinance regarding parking in the designated area.

Ten-minute parking, from 7:30 a.m. to 4:30 p.m. on School Days, on the east side of Jarchow Street from a point 115 feet north of Marquette Street to a point 15 feet south of Byrd Street.

Section 2: This ordinance shall be in full force and effect from and after its passage and publication, and upon its passage and publication, the Traffic Engineer is authorized and directed to make the necessary changes in the Parking District Map in accordance with this Ordinance.

#### 53-21

AN ORDINANCE AMENDING SECTION 19-60 OF CHAPTER 19 OF THE MUNICIPAL CODE OF THE CITY OF APPLETON, RELATING TO SPEED LIMITS DESIGNATED; THIRTY-FIVE (35) MILES PER HOUR.

(Municipal Services Committee – 7/21/2021)

The Common Council of the City of Appleton does ordain as follows:

<u>Section 1</u>: That Section 19-60 of Chapter 19 of the Municipal Code of the City of Appleton, relating to speed limits designated, thirty-five (35) miles per hour, is hereby amended to read as

follows by **ADDING** the following:

Sec. 19-60. Same – thirty-five (35) miles per hour.

The speed limit shall be thirty-five (35) miles per hour on the following streets:

French Road from Edgewood Drive (CTH JJ) to the north City limits

Section 2: This ordinance shall be in full force and effect from and after its passage and publication.

# <u>54-21</u>

AN ORDINANCE AMENDING SECTION 19-62 OF CHAPTER 19 OF THE MUNICIPAL CODE OF THE CITY OF APPLETON, RELATING TO SPEED LIMITS DESIGNATED; FORTY-FIVE (45) MILES PER HOUR.

(Municipal Services Committee – 7/21/2021)

The Common Council of the City of Appleton does ordain as follows:

Section 1: That Section 19-62 of Chapter 19 of the Municipal Code of the City of Appleton, relating to speed limits designated, forty-five (45) miles per hour, is hereby amended to read as follows by REMOVING the following:

Sec. 19-62. Same – forty-five (45) miles per hour.

The speed limit shall be forty-five (45) miles per hour on the following streets:

French Road from the Edgewood Drive to the north City limits

**Section 2**: This ordinance shall be in full force and effect from and after its passage and publication.

#### 55-21

AN ORDINANCE AMENDING THE COMPREHENSIVE PLAN FOR THE CITY OF APPLETON.

The Common Council of the City of Appleton does ordain as follows:

<u>Section 1</u>: The Comprehensive Plan 2010-2030 Future Land Use Map for the following area of the city be amended as follows:

**#2-21:** For land located at 719 West Packard Street (Tax Id #31-5-1232-00) from One and Two-Family Residential land use to Mixed Use land use.

# **LEGAL DESCRIPTION:**

Lot 1, Block 37, Fifth Ward Plat, City of Appleton, Outagamie County, Wisconsin. Including the adjacent one-half (1/2) right-of-way of West Packard Street.

**Section 2**: This ordinance shall be in full force and effect from and after its passage and publication.

# <u>56-21</u>

AN ORDINANCE AMENDING CHAPTER 23 OF THE MUNICIPAL CODE OF THE CITY OF APPLETON AND THE OFFICIAL ZONING MAP WHICH IS A PART THEREOF, BY MAKING THE FOLLOWING CHANGES IN THE DISTRICT AS NOW PROVIDED.

(City Plan Commission 8/4/2021)

The Common Council of the City of Appleton does ordain as follows:

<u>Section 1</u>: That Zoning Ordinance, Chapter 23 of the Municipal Code of the City of Appleton and the Official Zoning Map, which is a part thereof, is amended by making the following changes:

To rezone lands located on West Packard Street, North Richmond Street, and West Harris Street (Tax Id #31-5-1232-00, #31-5-1234-00, #31-5-1236-00, and #31-5-1238-00), including the adjacent one-half (1/2) right-of-way of West Packard Street, North Richmond Street (aka S.T.H. 47), and West Harris Street, from C-2 General Commercial District, R-2 Two-Family District, and R-1C Central City Residential District to C-1 Neighborhood Mixed Use District. (Rezoning #7-21 – Core LLC)

# **LEGAL DESCRIPTION:**

All of Lots 1, 2, 3, 4 and 5 and the East 45.5 feet of Lot 6, Block 37, Fifth Ward Plat, City of Appleton, Outagamie County, Wisconsin. Including the adjacent one-half (1/2) right-of-way of West Packard Street, North Richmond Street (aka S.T.H. 47), and West Harris Street.

# **COMMON DESCRIPTION:**

Generally located west of North Richmond Street and south of West Packard Street (Tax Id #31-5-1232-00, #31-5-1234-00, #31-5-1236-00, and 31-5-1238-00)

<u>Section 2</u>: This Ordinance shall be in full force and effect from and after its passage and publication, and upon its passage and publication the Director of Community and Economic Development is authorized and directed to make the necessary changes to the Official Zoning Map in accordance with this Ordinance.